


#### West Bench Geotechnical Review (Electoral Area "F")





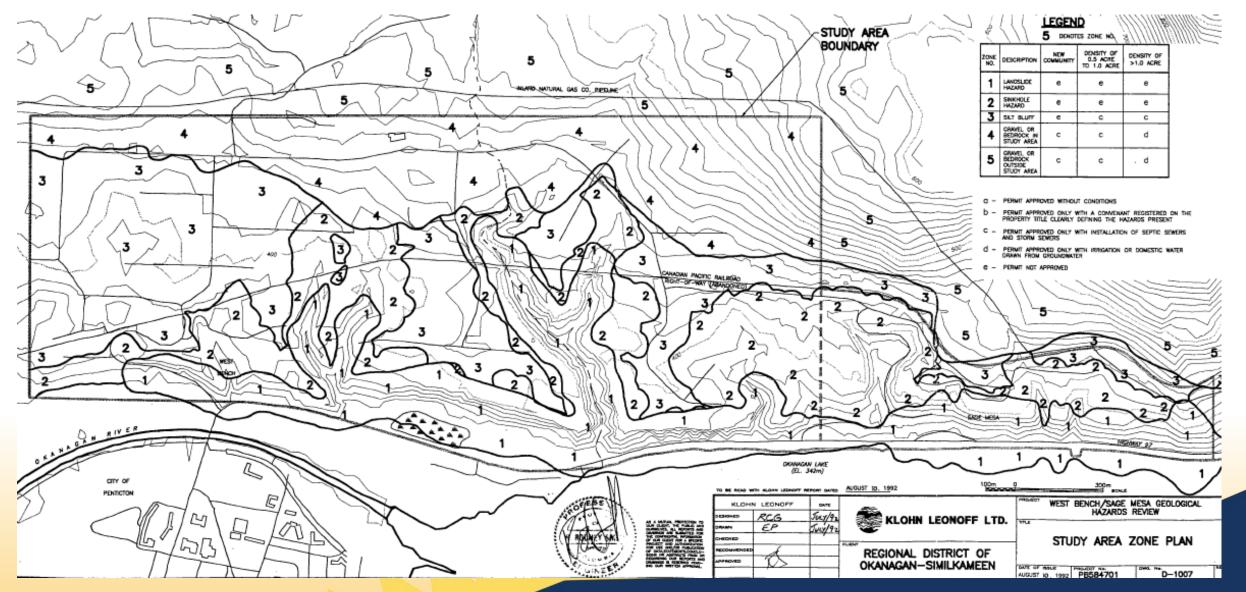
#### Background:

- Klohn Leonoff Report (1992): development is recommended only with implementation of mitigative measures:
  - Restriction of development in the study area ... to limit the quantity of water entering the silts and gullies;
  - Installation of septic sewers, storm sewers, road curbs and gutters and roof and driveway runoff collection;
  - Improvement of water system distribution and maintenance requirements;



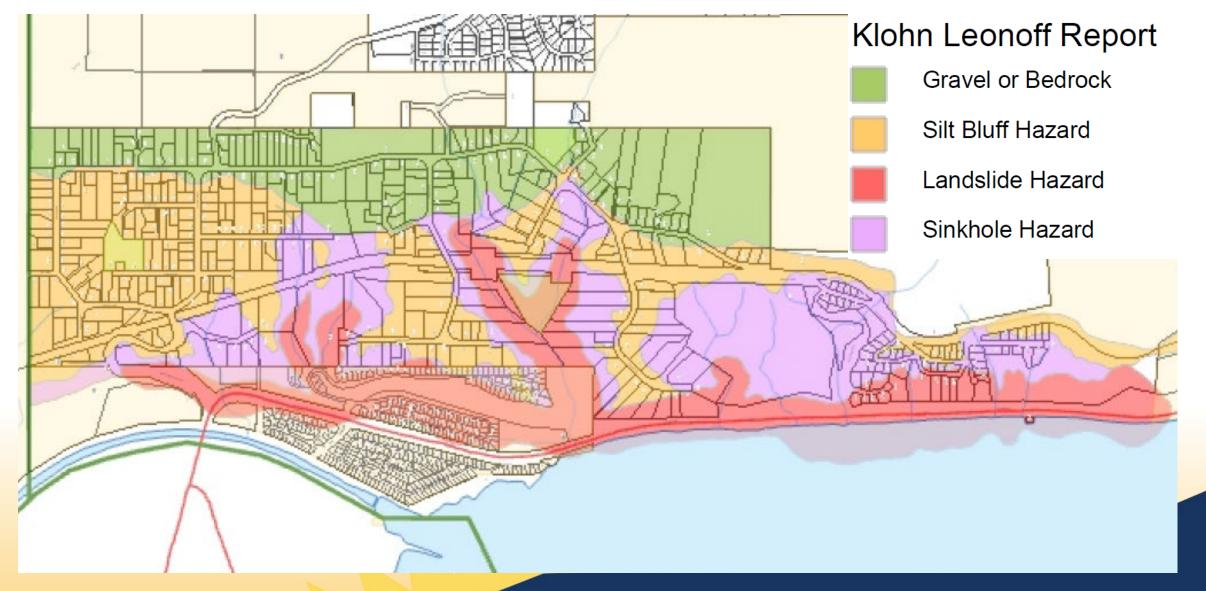
#### Background:

- Klohn Leonoff Report (1992):
  - Restriction on construction of swimming pools and ornamental pools; and
  - Distribution of information to residents ... regarding the potential hazards and associated risks along with methods for mitigating the potential trigger mechanisms.











#### **Overview:**

- OCP (2018) supports review of geo-tech hazards in GWB;
- Contract to review geo-tech hazards awarded in 2019;
- Review completed throughout 2020-21;
- Report received in July of 2021;
- Report presented to the Board in October of 2021;
- Community Presentation on December 7, 2021.



#### **Address Data Gaps:**

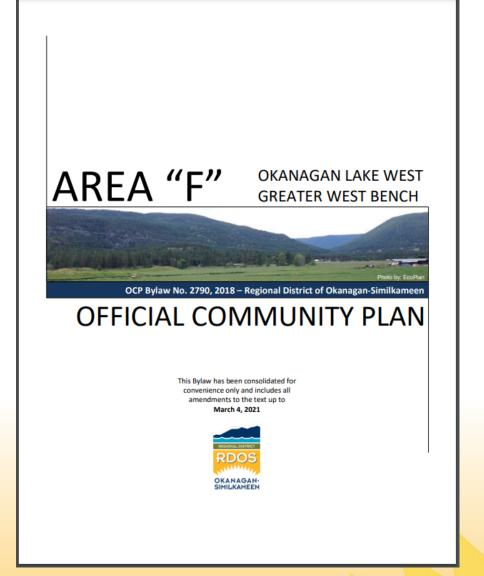
- Incidence Tracking and Data Management;
- Subsurface Soils Investigation;
- Additional Groundwater Investigation and Monitoring;
- Update the 1994 Wastewater Management Plan;
- Improve Stormwater Management Practices; and
- Periodic Review of Geohazard Conditions.



#### **Develop Land Use Management Policies for Hazard Lands**

- Incorporate Study Results into Current Bylaws;
- Develop Geotechnical Report Requirements;
- Soil Removal and Deposition Bylaw;
- Develop Specific Land Use Activity Best Management Practices (BMPs);
- Public Education and Outreach; and
- Periodic Review of Geohazard Conditions.



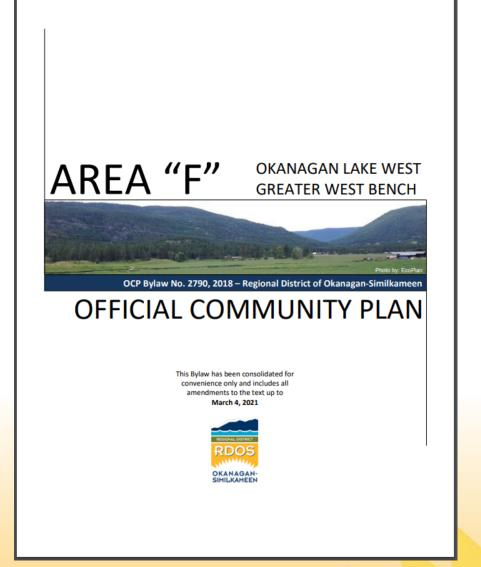


#### **Electoral Area "F" OCP Bylaw**

The "Hazards" section of the OCP Bylaw currently comprises 3 different sections:

- Background
- > Objectives
- General "Hazard" Policies
- "Fire Management" Policies





#### **Electoral Area "F" OCP Bylaw**

Proposed to restructure Section as follows:

- Background
- General Objectives & Policies
- Geotechnical Hazard Management
- Flood Hazard Management
- Wildfire Hazard Management\*
- Radon Gas Hazard Mitigation\*

\* NO CHANGE



#### **Update Geotechnical Hazard Policies – Revised:**

<b>Current Policy</b>	<b>Proposed Policy</b>			
Encourages an updated technical	Supports periodic reviews of			
assessment of geotechnical hazards	geohazard conditions within the			
in the West Bench / Sage Mesa area	Greater West Bench Area every 10-			
using procedures such as outlined	20 years in order to detect and			
by APEGBC (2010) and Wise et al	adapt to geotechnical changes such			
(2004).	as landslides, sinkhole development			
	or other incidences.			



#### **Update Geotechnical Hazard Policies - Revised:**

<b>Current Policy</b>	Proposed Policy
Will not support further development of swimming pools due to geotechnical hazard areas in the West Bench/Sage Mesa area until further study is provided on the risks and hazards can be adequately mitigated.	Supports amending the zoning bylaw to prohibit the development of swimming pools in the West Bench/Sage Mesa area due to geotechnical hazards.



#### **Update Geotechnical Hazard Policies - New:**

<b>Current Policy</b>	Proposed Policy
[Not applicable]	Supports the development of a web-based reporting tool to record geohazard events in the Greater West Bench area.
[Not applicable]	Supports the development of reporting requirements for geotechnical studies submitted in support of new development applications to the Regional District.

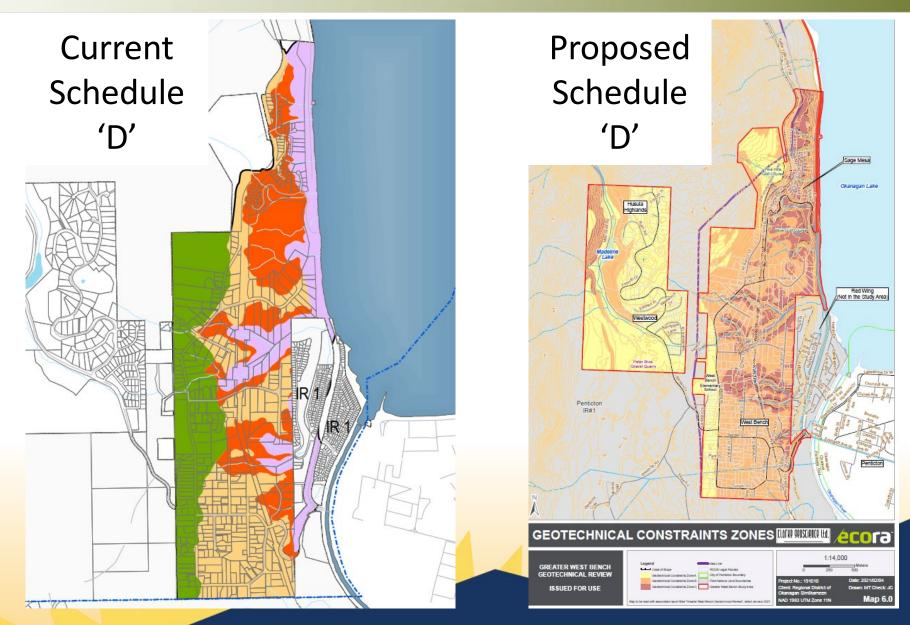


#### **Update Geotechnical Hazard Policies - New:**


<b>Current Policy</b>	Proposed Policy
[Not applicable]	Supports the preparation of a Soil Removal and Deposition Bylaw to regulate, monitor, and limit the removal and deposition of soil in the Greater West Bench Area.
[Not applicable]	Supports restricting densities in the Greater West Bench area due to geotechnical hazards by prohibiting accessory dwellings, secondary suites and the subdivision of land.*

Update Geotechnical Constraint Zone Mapping:

OKANAGAN-SIMILKAMEEN







#### **Okanagan Mainstem Floodplain Mapping**

#### Prenared for

Okanagan Basin Water Board (OBWE

Nelson Jatel PhD(c) PAn Water Stewardship Directo Anna Warwick Sears, PhD Piotr Kurać, MASo PEng PE RPE vdrologist / NHC Associat

thwest Hydraulic Consultants Ltd. (NHC

redits of the 2017 flood, clockwise from too: District of Summerland, District of Lake Co.

Executive Directo

#### **Updated Flood Hazard Management** Section:

Record-setting high flows and flooding in the Okanagan Valley in 2017, followed by high flows in 2018, prompted the OBWB, the Okanagan Regional Districts, member municipalities, and the Okanagan Nation Alliance and member communities to update floodplain mapping for the **Okanagan River and its lakes.** 



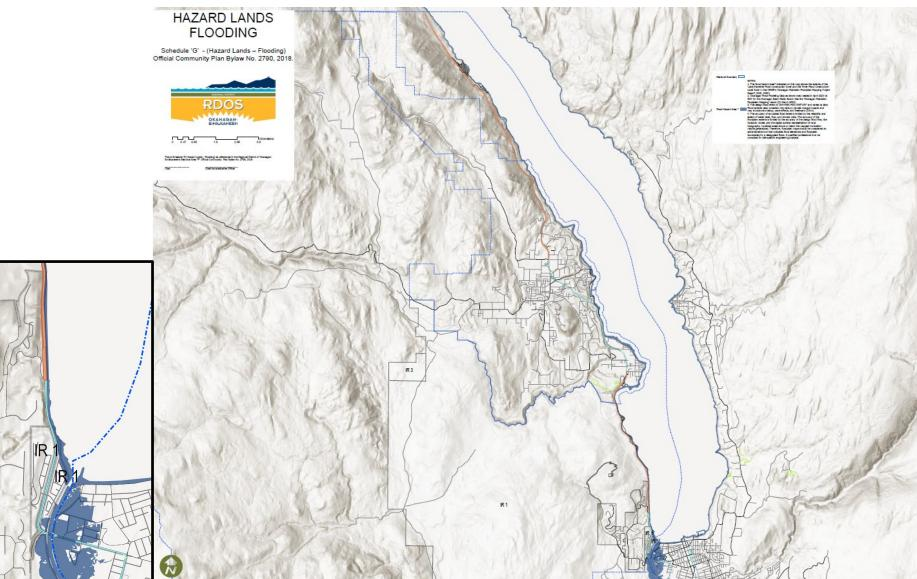
#### **Updated Flood Hazard Management Section:**

- Include additional background context from 2020 Okanagan Basin Water Board (OBWB) floodplain mapping project;
- Incorporate 3 new policy statements regarding flooding, including encouraging OBWB to prepare model floodplain regulations to support their Okanagan Mainstream Floodplain Mapping (2020); and
- Adding a new Hazard Map for Floodplain as Schedule 'G' to the OCP Bylaw.

Proposed Floodplain Mapping:

OKANAGAN. SIMILKAMEEN

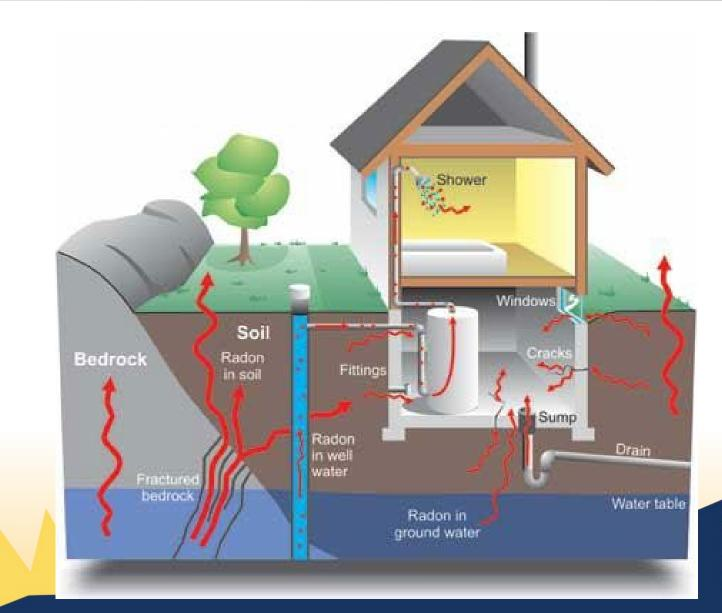
West Bench Inset





#### Updated Radon Gas Hazard Mitigation Section:

- Include additional background context;
- Policies remain unchanged.





# Wildfire Hazard Management Section:

• Policies remain unchanged.





#### **Proposed Zoning Amendments:**

- introduce a restriction on new swimming pools;
  - it is understood that there are dozens of pools in the Greater West Bench area currently (e.g. 40+ based on a review of aerial photos).
  - existing pools would become legally non-conforming (i.e. "grandfathered") under Section 529 of the *Local Government Act*.
  - New pools would likely require a variance approval from RDOS Board.



#### Subdivision Overview:

- Limited subdivision activity in the Klohn-Leonoff study area since early 1990s;
- New parcels less than 1.0 ha in area are required to connect to a community sewer system;
- At present, there is no community sewer system serving properties in the Greater West Bench area.





#### **Subdivision Overview:**

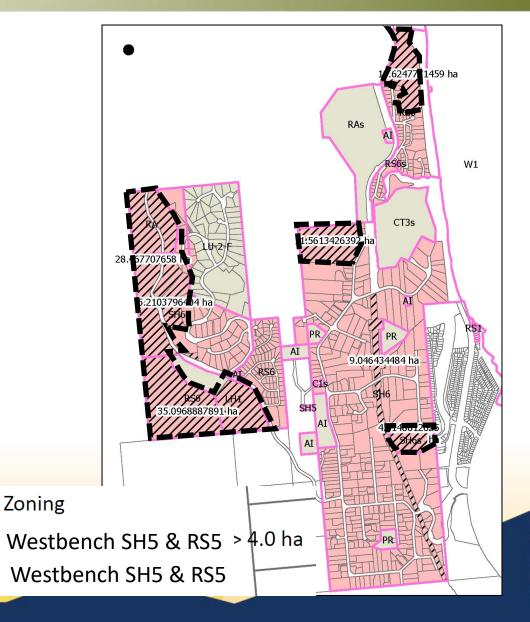
- Default parcel size for subdivision is 1.0 ha;
- West Bench Small Holdings (SH5) Zone establishes a minimum parcel size for subdivision of 0.25 ha (0.62 acres).
- West Bench Low Density Residential (RS5) Zone establishes a minimum parcel size for subdivision of 500 m<sup>2</sup> (0.12 acres).





#### **Proposed Zoning Amendments:**

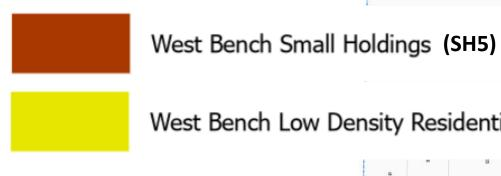
- introduce a minimum parcel size for subdivision of 2.0 ha in the SH5 and RS5 zones that applies to parcels in the Greater West Bench area.
  - approximately 7 parcels greater than 4.0 ha in area.





₃ Regional " Bylaw No

inter ZOLY



West Bench Low Density Residential (RS5)



#### **Other Initiatives:**

- Preparation of Soil Removal & Deposition Bylaw for the Greater West Bench Area is planned for 2022;
- Preparation of Minimum Report Standards for Geotechnical Reports is planned for 2022:
  - > will primarily be applied at Building Permit stage;
  - will replace existing Board Policy requiring geo-tech reports at BP stage in West Bench.



#### **Next Steps:**

- Electronic Public Information Meeting to be held via Webex on Tuesday December 7, 2021, at 7:00 pm.
- Feedback can be submitted up until January 14, 2022:
  - email <u>planning@rdos.bc.ca</u>
  - > fax to 250-492-0063
  - > drop-off at RDOS office (101 Martin Street, Penticton).
- RDOS Board consideration of public comments received and to provide direction on bylaws.



	🖹 Agenda & Minutes	🗏 Regional Bylaws	පී Employme	ent/Volunteer Opportunities	Notifications	🖒 I Want To 🔻	Fi D	0	y	in
REDIONAL DISTRICT	Programs & Services	s Property & De	evelopment	Parks & Recreation	Permits & Lice	nces Local Governn	nent		(	2
OKANAGAN.										

Home > Development Services > Planning > Strategic Projects > West Bench Geotechnical Review

#### **Development Services** How to Contact Us **Building Inspection Bylaw Enforcement** Heritage Planning What We Do Advisory Planning Commission Application Forms & Resources Current Applications & Decisions Strategic Projects ALR Exclusion Policy Solar Energy Systems - Zoning Review West Bench Geotechnical Review Electoral Area "E" OCP Bylaw Review Secondary Suite & Accessory Dwelling Floor Area Update

Faulder Zoning Review

Street Lighting Policy Review

Septic Compliance Inspection Reports

#### West Bench Geotechnical Review

#### Overview

At its meeting of October 7, 2021, the Planning and Development (P&D) Committee of the Regional District Board received the final report of the Greater West Bench Geotechnical Review from Ecora and Clarke Geoscience Limited. A copy of the report can be accessed at the following link: C Greater West Bench Geotechnical Review (version 2021-07-27)

#### Video Presentation - October 7, 2021

The following video link is to the presentation made by Jen Clarke of Clarke Geoscience Ltd. and Michael Laws of Ecora to the Planning and Development (P&D) Committee of the Regional District Board on October 7, 2021:



#### Background

With the adoption of a new Electoral Area "F" Official Community Plan (OCP) Bylaw in 2018, the Regional District

#### **Status Updates:**

www.rdos.bc.ca:

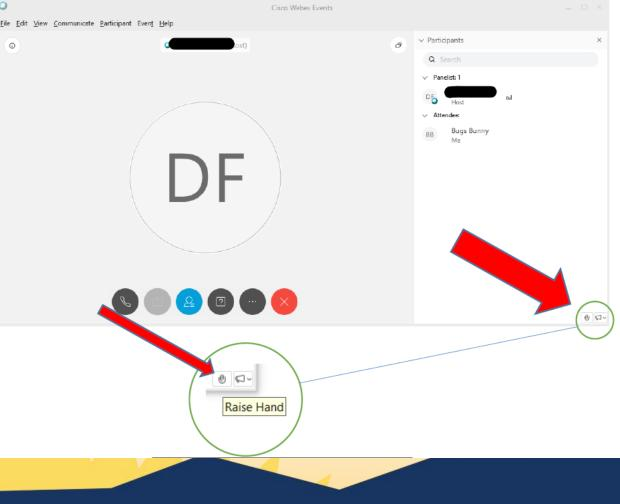
- Property & Development  $\rightarrow$
- Planning, Zoning & Subdivision  $\rightarrow$
- Strategic Projects  $\rightarrow$ •
- West Bench

Geotechnical Review.



- Will take questions in turn;
- To indicate you want to speak, raise your hand;
- If you called in, press \*3 to "raise hand";
- If using a computer, press the "raise hand" button on the right hand side of your screen in Webex;
- You will be unmuted when it is your turn to speak; and
- After you are done, press \*3 or the raise hand button to take your hand down.

In order to speak, click the "Hand" button in the Participants panel on the right hand side of your computer screen.





# QUESTIONS?