# **Heritage Hills / Lakeshore Highlands** FireSmart Community Assessment Report



November 28, 2019

## Submitted by:

B.A. Blackwell & Associates Ltd. 270 – 18 Gostick Place North Vancouver, BC, V7M 3G3 Ph: 604-986-8346 Email: bablackwell@bablackwell.com

## **Submitted to:**

**Doug Reeve Regional District of Okanagan Similkameen 101 Martin Street** Penticton, BC V2A 5J9 Ph: 250-490-4222

Email: dreeve@rdos.bc.ca





## **EXECUTIVE SUMMARY**

Wildfire seasons in British Columbia (BC), over the past two decades, have increased in numbers and the area burned across the province. Large expenditures in wildfire suppression and forest resource losses have occurred in 2003, 2004, 2009, 2010, 2014, 2015, 2017 and 2018. This is the result of two significant factors: 1) increases in fuel loads associated with long-term fire suppression and insects and disease; and 2) a period of increasing drought during the fire season.

The community of Heritage Hills / Lakeshore Highlands situated in the Okanagan valley in south central BC occurs in a wildfire prone environment, and near the 2003 Okanagan Mountain Park wildfire which resulted in significant structural losses and damage to the city of Kelowna. The fuel, weather and topography conditions that created the 2003 wildfire still exist in the Okanagan valley, making them vulnerable to the risk of wildfires. Conditions that exacerbate the wildfire risk include the development of vulnerable homes and properties in the wildland urban interface (WUI) zone, and the ingrowth of flammable conifer vegetation in areas previously occupied by low density forests, grass and shrub communities as a result of decades of fire suppression. Because the community of Heritage Hills / Lakeshore Highlands is embedded within a matrix of communities settled in the Okanagan valley, a wildfire event occurring in or near this area could also impact the area as a whole including its significant agricultural and tourist economies, by disrupting the delivery of infrastructure services (i.e. power, water), while putting the safety and well-being of residents, tourists and visitors of the region at risk. These consequences to values at risk from wildfire exist irrespective of fire size because damages caused from any fire have the potential to ripple throughout the region. Heritage Hills / Lakeshore Highlands is situated in a landscape that supports higher levels of extreme fire behavior, meaning the historical intensity of fires may not match the current and evolving state of fire behaviour.

In recognition of this risk, residents of Heritage Hills / Lakeshore Highlands (Study Area) with support from the Regional District of Okanagan-Similkameen (RDOS) are seeking FireSmart Canada Community recognition status to incrementally transition their community through homeowner action and collaboration with partners to a wildfire resilient community that effectively addresses the wildfire risk of the environment they reside in.

In support of this initiative, B.A. Blackwell and Associates (Blackwell) are assisting Heritage Hills / Lakeshore Highlands in the development of a Community Assessment Report, which is the first step in being recognized as a FireSmart Canada Community.

Twenty-two recommendations have been developed for Heritage Hills / Lakeshore Highlands and are found in Table 1.



**Table 1: Summary of Recommendations** 

	High	Moderate	Low
Priority Rating	Α	В	С
Nating	Within 6 months	Within 2 years	Within five years

Item	Recommendation		Responsibility
Structure P	rotection (Section 5.1)		
1	Identify the hazardous components on the home and develop short and long-term strategies to convert them over time to fire- resistive materials with roof replacements as a first priority, followed by replacement of exterior siding and decking with fire resistant materials. Consider a program for granting rebates for roof replacements.	A	Residents / RDOS
2	Apply for funding from the UBCM's (Union of BC Municipalities) Community Resilience Investment (CRI) to coordinate exterior rooftop sprinkler kits to community residents (at a cost). Sprinkler kits must be installed and tested at the beginning of every wildfire season (generally May – September) and are effective only for homes and properties which have been modified to FireSmart standards (rated roof, minimal wood siding, no open eaves, no coniferous vegetation within 10m of the home).	В	RDOS / OKFVFD
Vegetation	Management – Ornamental Landscaping (Section 5.2.1)		
3	Incorporate FireSmart landscaping principles within residential lots by removing all flammable coniferous shrubs and hedges ( <i>i.e.</i> juniper, cedar) in a 10 m radius around the home footprint. Larger size coniferous trees may be retained if no more than 35% of its live foliage is removed. If larger trees are capable of being pruned raise the crown base height to a minimum of 3 m above the ground surface. All coniferous foliage above and to the sides of the home must have a separation distance of 5m.	Α	Residents
4	Remove flammable ground cover materials such as bark mulch, wood chips from a 2m radius around the home, outbuildings, decks and stairs. These materials represent ignition sources which often result in fire spread into the home. This area pertains to the new FireSmart Priority Zone 1a.	Α	Residents



representatives. Also include distribution of additional educational materials, such as FireSmart landscaping design and FireSmart plant selection information.  Develop an outreach plan to residents to raise public awareness around fire hazard on their property and within their neighbourhood and the actions they can do to significantly reduce the risk. One such format could be a FireSmart preparedness information day held at the beginning of each fire season in a local venue.  Contact local nursery growers in order to promote FireSmart landscaping principles and encourage the availability of compliant plant species and discourage the continued use of flammable vegetation for landscaping within 10m of home footprints. There are a number of broadleaved deciduous and evergreen plants with low flammability which can be used for landscaping within FireSmart PZ 1 (within 10 m of structures).  Consider developing an alternative plant species list to assist homeowners and businesses seeking choices to juniper and cedar landscaping for their property and for choosing affordable, aesthetic, low flammability landscaping options that are adapted	commendation Priority Responsibility	Item
around fire hazard on their property and within their neighbourhood and the actions they can do to significantly reduce the risk. One such format could be a FireSmart preparedness information day held at the beginning of each fire season in a local venue.  Contact local nursery growers in order to promote FireSmart landscaping principles and encourage the availability of compliant plant species and discourage the continued use of flammable vegetation for landscaping within 10m of home footprints. There are a number of broadleaved deciduous and evergreen plants with low flammability which can be used for landscaping within FireSmart PZ 1 (within 10 m of structures).  Consider developing an alternative plant species list to assist homeowners and businesses seeking choices to juniper and cedar landscaping for their property and for choosing affordable, aesthetic, low flammability landscaping options that are adapted to the Okanagan Valley climate. This list need not be comprehensive, but instead should be seen as a starting point or example for landscaping standards to be followed up with local nursery growers who can confirm their regular availability in stores	from their property by organizing a program, free yard waste drop-off, a purning weekend with neighbourhood le distribution of additional educational art landscaping design and FireSmart	5
landscaping principles and encourage the availability of compliant plant species and discourage the continued use of flammable vegetation for landscaping within 10m of home footprints. There are a number of broadleaved deciduous and evergreen plants with low flammability which can be used for landscaping within FireSmart PZ 1 (within 10 m of structures).  Consider developing an alternative plant species list to assist homeowners and businesses seeking choices to juniper and cedar landscaping for their property and for choosing affordable, aesthetic, low flammability landscaping options that are adapted to the Okanagan Valley climate. This list need not be comprehensive, but instead should be seen as a starting point or example for landscaping standards to be followed up with local nursery growers who can confirm their regular availability in stores	their property and within their ions they can do to significantly reduce t could be a FireSmart preparedness	6
homeowners and businesses seeking choices to juniper and cedar landscaping for their property and for choosing affordable, aesthetic, low flammability landscaping options that are adapted to the Okanagan Valley climate. This list need not be comprehensive, but instead should be seen as a starting point or example for landscaping standards to be followed up with local nursery growers who can confirm their regular availability in stores	encourage the availability of compliant age the continued use of flammable within 10m of home footprints. There ed deciduous and evergreen plants with can be used for landscaping within	7
	es seeking choices to juniper and cedar operty and for choosing affordable, a landscaping options that are adapted a climate. This list need not be ad should be seen as a starting point or tandards to be followed up with local onfirm their regular availability in stores	8
Explore cost-effective ways to reduce homeowner's vegetation removal and pruning costs associated with tree work by cultivating a relationship with a local tree removal company to negotiate discounted rates if multiple homes were involved.  A Reside	associated with tree work by cultivating I tree removal company to negotiate  Residents	9
Communicate safe grass management during the fire season to limit the abundance of cured material that can quickly carry a surface fire and ignite structures (grass should be cut when it is curing in June). Best practices for grass care can be distributed through a variety of devices including social media, posting on the RDOS website, public outreach at community or neighbourhood events.  Vegetation Management – Fuel Management (Section 5.2.2)	red material that can quickly carry a ctures (grass should be cut when it is cices for grass care can be distributed is including social media, posting on the each at community or neighbourhood	



Item	Recommendation	Priority Rating	Responsibility
11	Apply to the UBCM's Community Resilience Investment (CRI) through the FireSmart Community Funding & Supports program to increase community resiliency by undertaking community-based FireSmart planning and activities that reduce the community's risk from wildfire. Consider rebate programs on private land to assist homeowners who complete eligible FireSmart activities on their property.	В	RDOS / Residents / OKFVFD
12	In order to ensure that evacuation routes extend to all homes and structures within the neighbourhood, along designated evacuation routes, remove antelope bush and conifer regeneration along roads which can colonize these edges and form dense hazardous fuel types. Target small stems for thinning (<12.5cm diameter at breast height [DBH]), individual trees pruned up to 2m, and needles / surface litter removed and disposed offsite (no dumping). A qualified professional (QP) should be hired to develop a fuel management prescription. Since the Ministry of Transportation and Infrastructure (MoTI) owns and		RDOS / Residents / MoTI
13	, -		RDOS

<sup>&</sup>lt;sup>1</sup> Province of BC Ministry of Transportation and Infrastructure (MoTI) contacts: accessed November 25, 2019. https://www2.gov.bc.ca/gov/content/governments/organizational-structure/ministriesorganizations/ministries/transportation- and -infrastructure/ministry-contacts



Item	Recommendation	Priority Rating	Responsibility
14	Identify and map the two access points into the community. In addition, identify the main roads which will act as the safe evacuation routes for the majority of residents (main routes are Highland Dr, Heritage Blvd, Sunnybrook Dr, and Christie Mount). Entry points and access routes should have clearly visible signage so routes can be navigated safely during a wildfire, in smoky conditions to residents and visitors /tourists who may be unfamiliar with the area. Access points and evacuation routes should be mapped and shared with the OKFVFD, businesses, Emergency Management BC, and residents alike. Develop access plans to be shared with businesses and residents.	Α	RDOS/OKFVFD
15	Although no opportunities exist to locate additional access points into the neighbourhood along Eastside Rd, opportunities should be explored through a feasibility study to connect roads within the neighbourhood at strategic locations. Possibilities include linking Vintage Blvd with Parsons Rd, and Christie Mount with Sunnybrook Dr. As new road infrastructure would be a considerable cost undertaking, any planned infrastructure upgrades may provide the opportunity and economies of scale to consider creating linkages within the existing road network. Installing and formalizing trail linkages between roads to facilitate evacuation on foot by people with no mobility challenges would offer an alternative evacuation plan for this neighbourhood. Coordination with, and the involvement of MoTI with is key as they are the approval agency for subdivisions and they typically own and maintain all road infrastructure. Facilitation provided by the RDOS	В	RDOS/Residents /MoTI
16	Conduct mock evacuation exercises in the dark to mimic smoky conditions causing poor visibility and disorientation. These exercises should be organized, coordinated and conducted between the OKFVFD and RDOS, with input and cooperation from residents.	В	RDOS / OKFVFD / Residents
17	It is typical that during emergency situations the RDOS (and possibly BCWS) will coordinate and issue Evacuation Alerts and Orders. However, Heritage Hills / Lakeshore Highlands residents can be proactive and develop a notification warning / communication system amongst one another to facilitate efforts to ensure the safety of everyone. This could involve select individuals who would be responsible and willing to be the key person who mediates between other jurisdictions and distributes information to area residents and businesses.	Α	Residents / RDOS



Item	Recommendation	Priority Rating	Responsibility
18	Develop a communication strategy targeting tourists and visitors unfamiliar with the area on emergency evacuation procedures during and emergency. Install signage at designated evacuation routes, travel hubs, local businesses, etc. and communicate to residents, tourists, agricultural producers and wineries.	С	RDOS
19	Because existing evacuation routes all travel downslope to Eastside Lake Rd for egress options north and south along Skaha Lake, and because said routes are narrow, and in some locations circuitous and heavily vegetated, opportunities to create Shelter-in-Place or designated Safe Zones where people can congregate during times of emergency situations when safe egress is hindered. Identify key locations suitable to be used for SIP sites, Safe Zones or marshalling areas. These should be mapped and stored in the RDOS's GIS database, communicated to residents and businesses, and inserted into emergency management and evacuation plans.	В	Residents / RDOS
20	Determine if there are property owners in the neighbourhood with livestock or horses, in order to pre-plan protocols for the safe transport of animals during an interface fire.	В	Residents
Critical Infra	structure (Section 5.4)		
21	Involve Lakeshore Waterworks in the neighbourhood's FireSmart initiatives and wildfire hazard issues conduct a feasibility study to assess and determine water supply, pressure, and flow rate capability in the event of an interface fire; in order to achieve incremental improvements over the water system's life cycle. This is a long-term project and would require the support and involvement of residents, the owner of the water supply system (Lakeshore Waterworks) and the BC Comptroller of Water Rights which regulates private water utilities in BC. <sup>2</sup> Investigate if UBCM CRI application funding extends to the assessment of privately-owned water utility systems.	В	Residents / Lakeshore Waterworks / RDOS / OKFVFD
22	Identify and map in a GIS database (in collaboration with Lakeshore Waterworks and RDOS) the critical infrastructure the community depends upon in an emergency situation (reservoirs, water and sewer pump stations, communications, BC Hydro transmission and distribution lines, FortisBC alignments, etc). Provide this information to BCWS and identify options to protect this infrastructure from wildfire	С	Lakeshore Waterworks / RDOS

<sup>&</sup>lt;sup>2</sup> BC Comptroller of Water Rights and the regulation of private water utilities in BC: Accessed November 25, 2019. https://www2.gov.bc.ca/gov/content/environment/air-land-water/water-licensing-rights/private-water-utilities



## **TABLE OF CONTENTS**

Execu	tive Summary	i		
1.0	Introduction	10		
2.0	0 Background			
2.1	Site Description and Project Area	11		
2	.1.1 Land Status	13		
2.2	Ecology	15		
2.3	Fire History	15		
3.0	Heritage Hills / Lakeshore Highlands Fire Environment	21		
3.1	Fire Regime	21		
3.2	Fire Weather Rating	22		
3.3	Fuel Types	23		
3.4	Climate and Weather	25		
3.5	Topographical Factors Related to Building Sites	25		
4.0	The Wildland Urban Interface (WUI)	26		
4.1	Spotting	27		
4.2	Vulnerability of the Wildland Urban Interface (WUI) to Fire	28		
4.3	Definition of the Home Ignition Zone (HIZ)	29		
5.0	Observations from the Field Assessment	32		
5.1	Building Construction	32		
5.2	Vegetation Issues	35		
5	.2.1 Parks and Natural Areas	37		
5	.2.2 Landscaping and Hazardous Fuels	38		
5.3	Access and Evacuation	38		



5.4	Crit	tical Infrastructure	39
6.0	FireSm	mart Recommendations	42
6.1	Stru	ucture Protection	42
6.2	Veg	getation Management	44
6	.2.1	Ornamental Landscaping	44
6	.2.2	Fuel Management	48
6.3	Acc	cess and Evacuation	49
6.4	Crit	tical Infrastructure	50
6	.4.1	Power Supply and Delivery (BC Hydro) Water Supply and Delivery (Private System	າ)50
7.0	Roles	and Responsibilities	51
8.0	Next S	Steps	52
9.0	Refere	ences	54
10.0	Signat	ture of Local FireSmart Representative	55
11.0	Appen	ndix 1	56
LIST (	OF TA	ABLES	
Table	1: Sumr	mary of Recommendations	i
Table :	2. A sun	mmary of fuel types, associated hazard and areas within the study area	24
Table :	3: Low 1	flammability landscaping options for the Okanagan area	46
LIST (	OF MA	APS	
Мар 1	: The H	deritage Hills / Lakeshore Highlands FireSmart project area is outlined in red	12
Map 2	: Histor	ric ignitions (human and lightning) for Heritage Hills / Lakeshore Highlands (1950 –	2018).16
Мар 3	: Spatia	al history, by decade, of fires that have occurred between 1919 and 2018	18
Map 4	: Head	fire intensity classes for the Heritage Hills / Lakeshore Highlands study area	20
•		Priority Zones 1a, 1, 2, and 3 for a typical property within the Heritage Hills / Lakesh	



**LIST OF FIGURES** Figure 1: OK Falls Fire District boundary includes Heritage Hills / Lakeshore Highlands. ......14 Figure 4: Flammable vegetation fuel types: C-3 (top) and O-1/b (bottom). ......25 Figure 7: Firebrand caused ignitions: burning embers are carried ahead of the fire front and alight on Figure 8: Radiant heat and flame contact allows fire to spread from vegetation to structure or from structure to structure. 29 Figure 9: Fire Priority Zones 1a, 1, 2, and 3 collectively comprise the 100m home ignition zone (HIZ).....30 Figure 10. Non-compliant homes roofed in cedar shakes with accumulations of needles in gutters and Figure 11: New homes are generally built to FireSmart building construction standards.......34 Figure 13: Typical draw with hazardous vegetation occurs throughout the neighbourhood.......37 Figure 14: Dead end road at Christie Mountain Ln (L); and narrow evacuation route flanked by Figure 15: BC Hydro transmission lines (L); and water pump stations (R) comprise the critical 



## **COMMONLY USED ACRONYMS**

British Columbia Wildfire Service **BCWS** 

BEC Biogeoclimatic Ecosystem Classification

CAR **Community Assessment Report** 

**CFFDRS** Canadian Forest Fire Danger Rating System

DPA **Development Permit Area** 

FBP Fire Behaviour Prediction System

FCP FireSmart Community Plan

FireSmart Canada Community Recognition Program **FSCCRP** 

HIZ Home Ignition Zone

LFR Local FireSmart Representative

**MFLNRORD** Ministry of Forests, Lands, Natural Resource Operations, and Rural Development

MoTI Ministry of Transportation and Infrastructure

NFPA National Fire Protection Agency

**OKFVFD** Okanagan Falls Volunteer Fire Department

**RDOS** Regional District of Okanagan Similkameen

SWPI Strategic Wildfire Prevention Initiative

**UBCM** Union of British Columbian Municipalities

WUI Wildland Urban Interface



## 1.0 INTRODUCTION

The FireSmart Canada Community Recognition Program (FSCCRP) is designed to provide an effective management approach for preserving wildland living aesthetics while reducing community ignition potential and subsequent spread of fire through the community during a wildland urban interface fire. The program can be tailored for adoption by any community and/or neighbourhood association that is committed to ensuring its citizens maximum protection from wildland fire. An effective way for communities to address wildfire hazards, coalesce resident's concerns, and gather momentum for action is by achieving FSCCRP status. The first step on the path towards gaining FSCCRP is the preparation of a community assessment report prepared by a Local Fire Smart Representative (LFR) to assess the overall wildfire risk conditions within and adjacent to the community.

The purpose of this report is to assess the Study Area's wildfire hazard and the components which contribute to the neighbourhood's wildfire risk. Once the hazard and risks are defined, the neighbourhood will move forward in developing a FireSmart Community Plan that will outline the actionable items the community can implement over time in a collaborative manner, and updated and modified as needed over time.

The development of a FireSmart Community Plan is not within the scope of the Community Assessment Report (CAR), but rather is intended to be a resource to be used by residents of Heritage Hills / Lakeshore Highlands to guide and support a gradual transition towards becoming a wildfire resilient community. Whereas Community Wildfire Protection Plans (CWPP) are larger scale wildfire management analyses, there are common elements shared with FireSmart Community Assessments that are usually conducted at the neighbourhood, strata or municipal scale.

In this report, the term 'community' refers to the general area of human settlement in the Okanagan Similkameen around Skaha Lake; and the term 'neighbourhood' refers to the Heritage Hills / Lakeshore Highlands FireSmart study area that is embedded with the larger community of the Okanagan-Similkameen.

The CAR has been developed by B.A. Blackwell and Associates (Blackwell), who hold qualified Local FireSmart Representative (LFR) status and more than 30 years' experience in wildfire management. Development of this report depended upon consultation and collaboration with the RDOS and the Heritage Hills / Lakeshore Highlands neighbourhood steering committee and included presentations and dialogue with interested citizens through two open house events. This CAR is considered a first step to achieving FSCCRP status, and the subsequent development of a FireSmart Community Plan which will set out parameters for the incremental build out and implementation of recommendations over the next 5-15 years. The longer time frame to implement some wildfire mitigation recommendations acknowledges that many properties are involved and that some elements are costly and only implementable when the lifecycle of assets (i.e. roofs) require replacement, therefore allowing sufficient time for the neighbourhood and individual property owners to prepare and plan.



The format of the CAR builds on the template required by FireSmart Canada and contains additional elements including a description of and spatial analysis of the Study Area's fire environment. The associated maps show head-fire intensity, rate of spread, and ignition potential as these are important elements in defining hazard and risk to the neighbourhood from wildfire. In order to engage with residents effectively, it is important to describe the fire environment so a complete picture and rationale for recommendations are a practical approach to solving interface fire risks. That way, recommendations can be more meaningful, and therefore successful.

Funding for the Heritage Hills / Lakeshore Highlands FireSmart project was provided by UBCM under the Community Resiliency Investment Program (2019) in the form of a FireSmart Planning Grant to the RDOS.

Doug Reeve RFT, ASct (project manager) and Ryan Periana (GIS programmer) of the RDOS were key in conducting outreach to citizens, building community momentum and preparing spatial data including ortho-imagery of the neighbourhood and surrounding context. Doug Lychak, president of the Heritage Hills / Lakeshore Highlands Community Association along with other members, coordinated meeting spaces and coalesced neighbourhood involvement and participation during the two presentations. All members provided invaluable information and insights about Heritage Hills / Lakeshore Highlands; information that can only be provided by those who live in the neighbourhood and experience first-hand the reality of living in a wildfire prone environment.

## 2.0 BACKGROUND

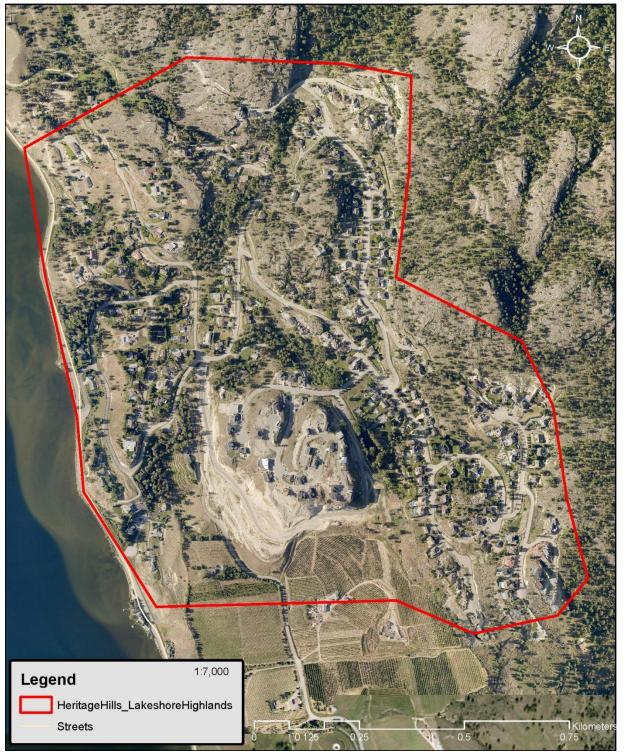
## 2.1 SITE DESCRIPTION AND PROJECT AREA

The Study Area (Map 1) is encompassed within the RDOS Electoral Area D and is situated adjacent to the eastern shore of Skaha Lake in the Okanagan Valley within the southern interior of British Columbia, approximately 15 km south of the city of Penticton and encompasses an area of approximately 2 sq. km.

The climate of lakeshore neighbourhoods in the Okanagan Valley supports a vibrant agricultural economy which in turn contributes to a burgeoning tourist economy making the region a popular tourist destination. Due to the amenities and attractions of the area especially during the warm summer months, high tourism rates swells the population density coinciding with the peak times of the fire season. The combination of drought conditions and an increased local population increases the potential of human ignitions from visitors and residents and the risk from wildfire.



# Heritage Hills / Lakeshore Highlands FireSmart Assessment



Map 1: The Heritage Hills / Lakeshore Highlands FireSmart project area is outlined in red.



#### **LAND STATUS** 2.1.1

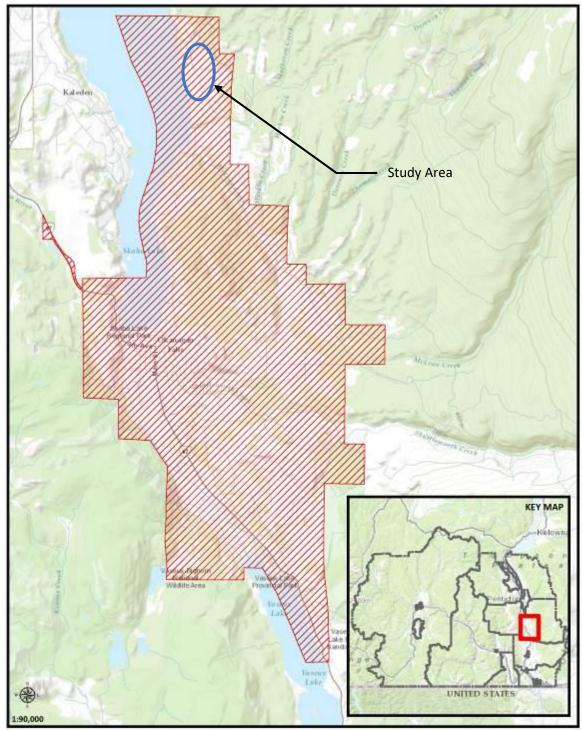
The RDOS is spilt between two provincial fire zones – Penticton and Merritt. The Regional District oversees seven volunteer fire departments: Anarchist Mountain, Kaleden, Keremeos, Naramata, Okanagan Falls, Tulameen and Willowbrook, which provide local fire protection to specific rural areas within Electoral Areas "A," "B," "C," "D," "E," "G" "H" and "I."

Information supplied by the RDOS indicates approximately 286 properties exist within the Study Area. The majority of land within the Okanagan Falls (OK Falls) Fire District (Figure 1) is private property with zoning designations of Rural, Agricultural, and interspersed with Parks and Recreation zones, and Conservation Areas. A variety of Crown tenures (including grazing tenures) occur throughout the OK Falls Fire District boundary. Fire suppression services for the Study Area are provided by the Okanagan Falls Volunteer Fire Department (OKFVFD) located at 1513 11th Ave, Okanagan Falls.

9-1-1 fire calls for the South Okanagan-Similkameen are relayed to a secondary dispatch centre at the Kelowna Fire Hall. At that location, Regional Fire Dispatchers handle a multitude of calls from fire, marine, motor vehicle accidents, and medical first response

- **BCWS**
- **RDOS**
- **RCMP**
- **EMBC**
- Neighbourhood residents
- Business owners (wine and agriculture producers)





**Okanagan Falls Fire District Boundary** 

Figure 1: OK Falls Fire District boundary includes Heritage Hills / Lakeshore Highlands.



## 2.2 **ECOLOGY**

Ecosystems of BC are stratified by climate, soils, vegetation and topography in the Biogeoclimatic Ecosystem Classification (BEC) system of British Columbia. Heritage Hills / Lakeshore Highlands straddles two Biogeoclimatic Zones:

- The Ponderosa Pine Zone. The Ponderosa Pine Zone is characterized by warm to very warm summers and cool winters with light snow cover (Meidinger and Pojar, 1991). It occurs as a thin band in the bottoms or lower slopes of valleys and falls between the Bunchgrass and Interior Douglas-fir Zones. More specifically, Heritage Hills / Lakeshore Highlands is within the Very Dry Hot Ponderosa Pine Okanagan Variant (PPxh1) on the east side of the project assessment area; and
- The Bunchgrass Zone. The Very Dry Hot Bunchgrass Okanagan Variant (BGxh1) on the west side of the project assessment area. The Bunchgrass zone is the hottest and driest Biogeoclimatic zone in British Columbia, and is characterized by warm to hot, dry summers and moderately cold winters with relatively little snowfall (Meidinger and Pojar, 1991).

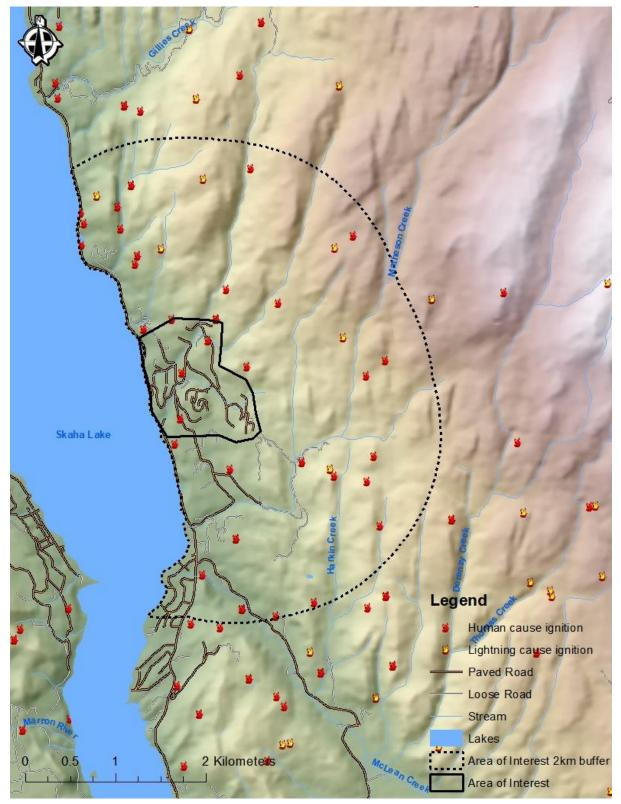
The natural disturbance pattern for the PPxh1 and BGxh1 and adjacent Interior Douglas fir Biogeoclimatic zone historically experienced frequent, low intensity fires prior to the fire-return interval being interrupted by contemporary forest management practices including forest fire suppression.

In the absence of frequent low-intensity fire regimes in the Heritage Hills neighbourhood, small trees that would have typically been killed have established and the upland areas have steadily become ingrown with conifers over the last century as the Okanagan communities have settled and expanded in size along with the advent of routine wildland fire suppression activities. Over time, tree densities have increased forming thickets of even-aged stands with interlocking crowns which have the ability to spread fire through tree crowns, especially if it is wind-driven. Ponderosa pine needles and cones have accumulated on the ground which has resulted in higher fine fuel loading that are capable of transforming into from surface fires into to more dangerous crown fires.

## 2.3 FIRE HISTORY

Map 2 shows the spatial distribution of historic ignitions (both human and lightning caused) within the study area and inclusive of a 2 km buffer area. This map highlights the concentration of ignitions (predominantly human) within the Study Area and including residential areas, recreation and backcountry areas, and along the highway and road networks. Whereas no lightning ignitions occur in the Study Area proper, the density of lightning ignitions increases significantly within the 2 km buffer, along with a correspondingly steady rate of human ignitions into the backcountry. This illustrates the vulnerability of Heritage Hills / Lakeshore Highlands to wildfire risk at a landscape level beyond the boundaries of the Study Area.



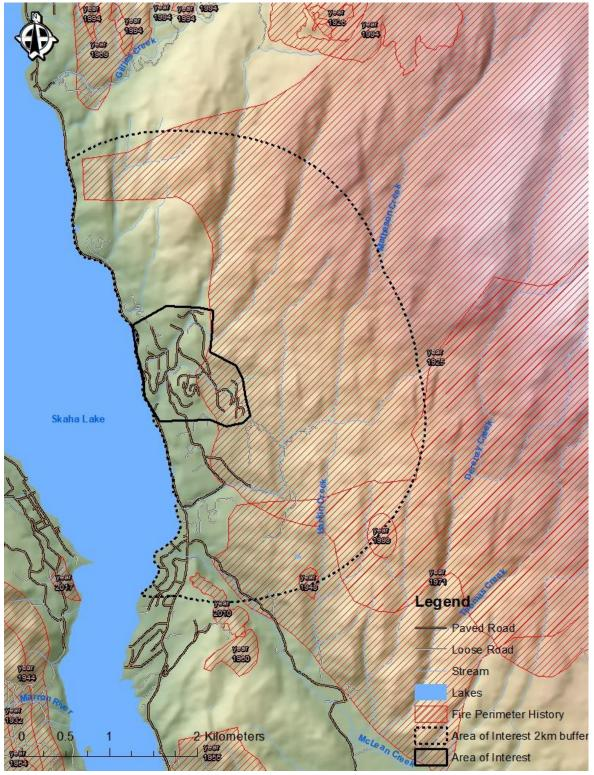


Map 2: Historic ignitions (human and lightning) for Heritage Hills / Lakeshore Highlands (1950 – 2018).



Map 3 below shows that historically a number of wildfires over the last century have impacted and intersected both the Study Area and 2 km buffer, and highlights that the footprint of historic fires surrounds and engulfs the Heritage Hills / Lakeshore Highlands neighbourhood and will likely continue into the future. The largest footprints of area burned in 1925 (6800 ha – lightning-caused) and 1971 (1650 ha - human-caused) occurred directly east of the Study Area. This could be related to topography, climate and the location of both human and lightning ignitions. Subsequent fires have been smaller; corresponding with the advent of advanced fire suppression. While fire suppression has been effective at reducing the incidence of frequent, low-intensity surface fires that burned in the settled areas around Skaha Lake, a number of smaller fires from 1946 – 2010 ranging in size from 5 to 50 ha have burned in developed areas to the north and south of the Study Area and beside arterial and one-way access routes. These recent fires, combined with a steady rate of human ignitions that have occurred in recent decades (since 1953), illustrate that the risk from ignitions is still prevalent despite the efficacy of fire suppression when they do occur.



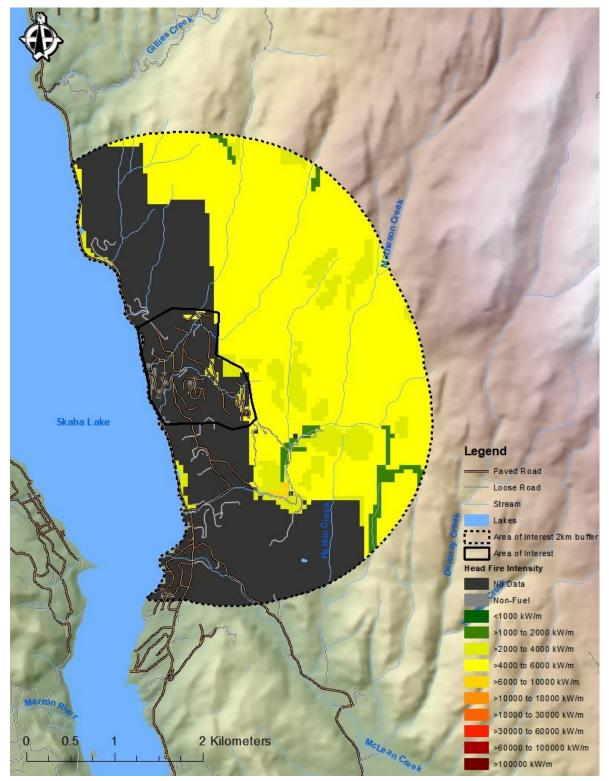


Map 3: Spatial history, by decade, of fires that have occurred between 1919 and 2018.



With regards to wildfire risk, the most important consideration in protection of the Heritage Hills / Lakeshore Highlands neighbourhood is fire behaviour potential. There are three elements to fire behaviour including crown fraction burned, rate of spread, and head fire intensity that make up the overall fire behaviour analysis. The rate of spread describes how fast a fire can spread under specific fire weather conditions, and the crown fraction burned describes where the fire is expected to move into the tree crowns. These are important measures specifically for fire suppression. The head fire intensity (HFI) describes the energy output of the fire, and is also important for fire suppression. However, the head fire intensity can also be used to assess where there is significant potential for fire related damage to buildings and structures within Study Area. The only way residents can directly affect the fire behaviour potential under their control is through the application of FireSmart principles which creates a separation, or defensible space, where radiant heat produced by wildfires is dissipated. Map 4 shows the 90th percentile head fire intensity surrounding Heritage Hills / Lakeshore Highlands. The analysis shows that houses and structures adjacent to the steep sided slopes, at the termination of roads, and the upland sections along the east boundary would be impacted by moderate head fire intensity that could support the spread of fire through structure to structure contact and by igniting flammable vegetation around homes. Since head fire intensity mapping only uses data for lands with public ownership, the 'No Data' class (coloured black) covers the Study Area meaning that no data was available.





Map 4: Head fire intensity classes for the Heritage Hills / Lakeshore Highlands study area.



The more recent Terrace Mountain (2009) and Okanagan Mountain Park (2003) wildfires located on either side of Okanagan and Skaha Lakes near the Study Area, are examples of the changing wildfire conditions and illustrate the potential for damaging wildfires.

#### HERITAGE HILLS / LAKESHORE HIGHLANDS FIRE ENVIRONMENT 3.0

Fire intensity and spread rate depend on the fuel type and fuel conditions, the weather conditions prior to and during ignition, and the topography. Generally, the following relationships hold between the fire behavior and the fuel, weather and topography:

- Fine fuels ignite more easily and spread fire faster with higher intensities than coarser fuels. For a given fuel, the more fine fuel on the ground and the more continuous it is, the faster the fire spreads and the higher the intensities. Fine fuels take a shorter time to burn out than coarser fuels;
- The weather conditions affect the moisture content of the dead and live vegetative fuels. Dead fine fuel moisture content is highly dependent on the relative humidity and the degree of sun exposure. The lower the relative humidity and the greater the sun exposure, the lower will be the fuel moisture content. Lower fuel moistures produce higher fire spread rates and fire intensities;
- Wind speed significantly influences the rate of fire spread and fire intensity. The higher the wind, the greater the spread rate, intensity and ember transport distances (spotting); and
- Topography influences fire behavior principally by the steepness of the slope. However, the configuration of the terrain such as narrow draws, ravines and saddles can influence fire spread and intensity. In general, the steeper the slope, the higher the uphill fire spread and intensity.

Heritage Hills / Lakeshore Highlands is situated in a fire environment characterized by fuel (ingrowth of conifers in areas historically colonized by grasses), weather (very warm summers with extended drought periods and long fire seasons), and topography (structures built on slopes facing parallel to Skaha Lake and exposed to prevailing winds from the south. These conditions, and the region's fire history could lead to home losses in the WUI and beyond through direct flame contact and ember showers.

#### 3.1 **FIRE REGIME**

Historically, the study area has been exposed to high frequency, low severity surface fires and more recently high severity stand replacement fires (fires that kill larger groups of trees) which occur every 20-120 years (Lloyd et al., 1990) and have the potential to significantly alter the forests.

There are no supporting fire history publications that reference this specific study area. Regional fire history studies publish a return interval of 20-120-year range. However, the southern and central portions of B.C. are expected to become warmer and drier and hence experience more frequent, severe and more extensive area burned. The southern interior, in which Heritage Hills / Lakeshore Highlands is located, is expected to experience the most significant increases in fire-related weather indices including fire frequency, mean fire size, and fire severity (Spittlehouse, 2008). Given these projections and fire behaviour patterns in recent seasons, it is likely to result in the increased potential for high-severity



wildfires to occur more frequently, well below the 20-120-year range. In fact, a review of this specific study area shows a lower area burned in recent years, including 2018, in comparison to other locations in the region and it can be surmised from this that there is a significant probability of large fires in this study area in the near future.

The probability of large wildfires within these Interior forest ecosystems is generally considered high, and in many areas the consequences associated with a large wildfire would be very high to extreme.

#### FIRE WEATHER RATING 3.2

The Canadian Forestry Service developed the Canadian Forest Fire Danger Rating System (CFFDRS) to assess fire danger and potential fire behaviour. Fire Danger Classes provide a relative index of the ease of ignition and the difficulty of suppression. A network of fire weather stations is maintained during the fire season by MFLNRORD and the recorded data are used to determine fire danger, represented by Fire Danger Classes, on forestlands within a community. The information can be obtained from the BCWS and is most commonly utilized by municipalities and regional districts to monitor fire weather, restrict high risk activities when appropriate, and to determine hazard ratings associated with bans and closures.

Heritage Hills / Lakeshore Highlands is in one of the highest wildfire risk areas of the province and it is expected that the fire season is expanding. An awareness of these conditions is key to focusing resources on the critical elements of hazard mitigation at the site and stand levels

Fire Weather refers to weather conditions that are conducive to fire. These conditions determine the fire season, which is the annual period(s) of the year during which fires are likely to start, spread, and cause sufficient damage to warrant organized fire suppression. Fire weather influences the intensity and duration of summer drought periods as displayed in Figure 2 and danger class days in Figure 3.

Fire weather data was obtained from the Environment Canada weather station at Penticton BC (Penticton RS). The weather record for the station extends from 2008 to 2019. The daily historical record for temperature, precipitation, relative humidity, wind speed and all Canadian Fire Weather Codes and Indices were obtained. The digital file for the station was imported into an Excel spreadsheet where variables could be summarized by month and year. The total number of days in which recorded fire weather conditions would promote ignition and spread of fires were compiled by year during the fire season which generally occurs between May and September.

For each of the key parameters, summary graphs (Figure 2 and Figure 3) were produced. It is apparent from the summary graphs that fire weather conditions are of greatest concern in July and August where the fire danger class, number of danger class 4 (High) and 5 (Extreme) days are indicative of significant periods where high to extreme fire behavior are possible. The month of greatest concern is August where historically the drought code has exceeded 500 in most years (in 2017 it reached a level of 1200 and since 2008 every year has exceeded the 500 threshold) and the number of danger class 4 days has been exceeded 20. Under these conditions fire behavior potential would be considered high to extreme where much of the current forest structure would be capable of supporting a damaging fire.



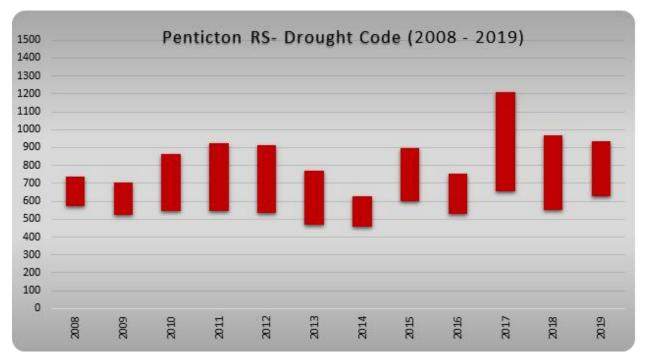


Figure 2: Drought codes for the Penticton area.

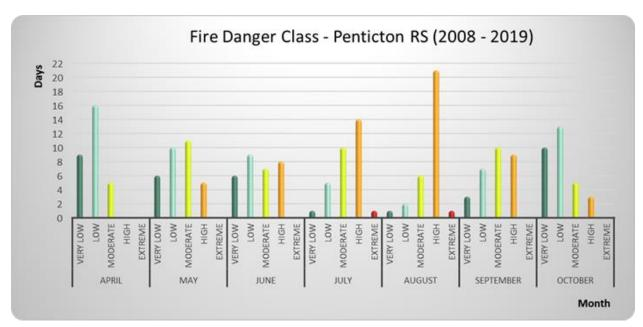


Figure 3: Fire Danger Class for the Penticton area.

#### **FUEL TYPES** 3.3

The Canadian Forest Fire Behaviour Prediction (FBP) System outlines five major fuel groups and sixteen fuel types based on characteristic fire behaviour under defined conditions. In the Heritage Hills / Lakeshore Highlands area, the fuel types observed in the area during site assessment are C-3, C-7, and O-1a/b as summarized by general fire behaviour in Table 2. In general, the fuel type that may be considered



hazardous in terms of fire behaviour and spotting potential in the Study Area is the C-3 fuel type, particularly if there are large amounts of woody fuel accumulations or denser understory ingrowth. It must be noted that many areas classified as C-7 have been affected by ingrowth and are transitioning more closely to C-3 fuel types. An O-1b (standing dead grass) fuel type often can support a rapidly spreading grass or surface fire capable of damage or destruction of property, and jeopardizing human life, although it is recognized as a highly variable fuel type dependent upon level of curing.

Table 2. A summary of fuel types, associated hazard and areas within the study area.

	* * * * * * * * * * * * * * * * * * * *	-		
Fuel Type	Description	Wildfire Behaviour Under High Wildfire Danger Level		
C-3	Fully stocked, young forests, uniform and interconnected ladder fuels	Surface and crown fire, low to very high fire intensity and rate of spread		
C-7	Open, uneven-aged forest, crowns separated from the ground except in conifer thickets, understorey of discontinuous grasses, herbs	Surface fire spread, torching of individual trees, rarely crowning (usually limited to slopes > 30%), moderate to high intensity and rate of spread		
O-1a/b	Short grass/ Sparse or scattered shrubs, long grass, and down woody fuels.	Rapid spreading, intense surface fire		
NF	Non-fuel	Examples: water, rock, irrigated fields		







Figure 4: Flammable vegetation fuel types: C-3 (top) and O-1/b (bottom).

#### **CLIMATE AND WEATHER** 3.4

The climatic conditions of southern interior British Columbia are broadly characterized by warm, dry summers and cool winters and the south Okanagan is classified as a cold and semi-arid climate with July and August holding the peak temperatures and lowest relative humidity. Relative humidity values in the teens or even lower do occur in the Okanagan during the peak fire season (July-August). Occasions when the temperature value is higher than the relative humidity value are critical fire weather conditions that can lead to fast-spreading, intense wildfire behavior typically occurring in the hazardous fuel types in Heritage Hills / Lakeshore Highlands. Wind direction is general from the south/southeast funneled up the Okanagan Valley and the region has a high lightning profile (50%); human ignitions account for the other 50%. In contrast the lightning profile of the coast is approximately 10% lightning and 90% human ignitions.

#### 3.5 TOPOGRAPHICAL FACTORS RELATED TO BUILDING SITES

The topography of the Study Area is characterized by gradually sloping land with rock outcroppings and interspersed with shallow gullies and deep draws. Portions of this landscape are ideal for agricultural production as well as for siting homes for capturing views of the Okanagan Valley and Skaha Lake. The pattern of development has capitalized on building single family residences in an area zoned as rural which contributes to the incremental construction of residential neighbourhoods into the WUI.

Topography is an important environmental component that influences fire behaviour. Considerations include slope percentage (steepness) and slope position. Slope percentage affects solar radiation



intensity, fuel moisture (influenced by radiation intensity) and influences flame length and rate of spread of surface fires (the steeper the slope the faster the spread). Slope position relates to the ability of a fire to gain momentum during an uphill run. A value placed at the bottom of the slope is equivalent to a value on flat ground. A value on the upper 1/3 of the slope would be impacted by preheating and faster rates of spread Compounded with topographical factors is the impact from 1) nearly a century of active and successful fire suppression which has resulted in tree colonization and woody debris build-up in areas where historically surface fires maintained grass cover; and 2) continued residential development into interface areas where homes, structures, livestock and critical infrastructure are at risk from fires exhibiting high and extreme fire behavior.

Properties and structures in the neighbourhood occupy the entire bench land slope with structures situated at bottom, mid-slope, and top slope positions.

#### 4.0 THE WILDLAND URBAN INTERFACE (WUI)

The WUI is generally defined as the place where the forest meets the community. There are different WUI conditions, which are variations on 'perimeter interface' and 'intermix'. A perimeter interface condition is generally where there is a clean transition from urban development to forest lands. Smaller, more isolated developments that are embedded within the forest are referred to as intermixed areas. An example of interface and intermixed areas is illustrated in Figure 5.

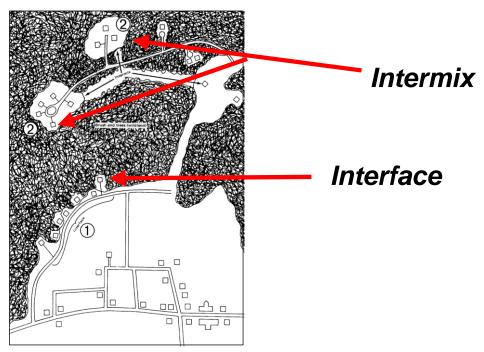


Figure 5: Illustration of intermix and interface areas in the WUI.

In interface and intermixed communities, fire has the ability to spread from the forest into the community or from the community out into the forest. Although these two scenarios are quite different, they are of equal importance when considering interface fire risk. Regardless of which scenario occurs, there will be



consequences for the community and this will have an impact on the way in which the community plans and prepares for interface fires.

#### **SPOTTING** 4.1

Spotting is the ability of embers or firebrands from a burning fire to be sent aloft and start new fires in advance of the firefront, or outside of the fire perimeter as illustrated in Figure 6. It has been found that, during extreme wildfire events, most home destruction has been a result of low-intensity surface fire flame exposures, usually ignited by embers in advance of the fire front.

During the 2003 Okanagan Mountain Park fire, ember density was calculated at 1,000 - 1,700 ignition spots per square metre  $(m^2)$ . Spotting distance varied, ranging between 2-7 km and was highly dependent on relative humidity, and wind speed and direction (prevailing winds for the area are from the south/southeast).

Spotting is a risk to homes on the middle and lower slopes of the Study Area. The slopes, knolls and rocky outcroppings of Heritage Hills / Lakeshore Highlands are classified as high wildfire threat and due to the valuable agriculture and tourism economy, and a growing population with ongoing residential construction into the WUI, the ensuing damages and consequences to the community will be extreme. This situation signals the urgent need for the neighbourhood to begin addressing the risk from wildfire with a multi-pronged pro-active approach that includes homeowners, businesses, and local and provincial levels of government to find and implement mitigation solutions.



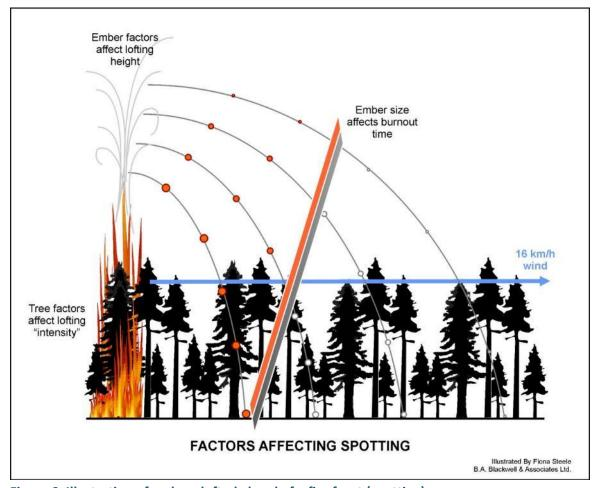


Figure 6: Illustration of embers lofted ahead of a fire front (spotting).

#### 4.2 **VULNERABILITY OF THE WILDLAND URBAN INTERFACE (WUI) TO FIRE**

Fires spreading into the WUI from the forest can impact homes in two distinct ways:

- 1. From sparks or burning embers carried by the wind, or convection that starts new fires beyond the zone of direct ignition (main advancing fire front), and alight on vulnerable construction materials or adjacent flammable landscaping (i.e. roofing, siding, decks, juniper, etc.) (Figure 7).
- 2. From direct flame contact, convective heating, conductive heating or radiant heating along the edge of a burning fire front (burning forest), or through structure-to-structure contact. Fire can ignite a vulnerable structure when the structure is in close proximity (within 10 meters of the flame) to either the forest edge or a burning house (Figure 8).





Figure 7: Firebrand caused ignitions: burning embers are carried ahead of the fire front and alight on vulnerable building surfaces.

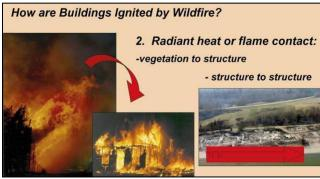


Figure 8: Radiant heat and flame contact allows fire to spread from vegetation to structure or from structure to structure.

#### 4.3 **DEFINITION OF THE HOME IGNITION ZONE (HIZ)**

Heritage Hills / Lakeshore Highlands is located in a wildfire environment. Wildfires will happen – exclusion is not a choice. The variables in a wildfire scenario are when the fire will occur, and where. This assessment addresses the wildfire-related characteristics of the neighbourhood and examines its exposure to wildfire as it relates to ignition potential. The assessment does not focus on specific homes, but examines the neighbourhood as a whole.

A house burns because of its relationship with everything in its surrounding ignition zone – the house and its immediate surroundings. To avoid a home ignition, a homeowner must eliminate the wildfire's potential relationship with their house. This can be accomplished by interrupting the natural path a fire takes. Changing a fire's path by clearing the ignition zone is an easy to accomplish task that can prevent home loss. To accomplish this, flammable items such as excessive vegetation must be removed from the area immediately around the structure to prevent flames from contacting it. Also, reducing the volume of live vegetation will affect the intensity of the wildfire as it nears the home.

Included in this assessment are observations made while Blackwell visited the Study Area. The assessment addresses the ease with which home ignitions can occur under severe wildfire conditions and how these ignitions might be avoided within the ignition zones of affected residents. Residents can reduce the risk of structure loss during a wildfire by taking actions within their ignition zones. This zone principally determines the potential for home ignitions during a wildland fire; it includes a house and its immediate surroundings within 100 meters. Given the extent of this zone, the ignition zones of several homes



sometimes overlap, and often spill over onto adjacent public or community land where the homeowner has no control or authority. Then it becomes important to consult and collaborate with public agencies or other private land owners to mitigate ignition potential.

The results of the assessment show (under current conditions) that wildfire behavior and subsequent losses will be dominated by the residential characteristics of this area. The good news is that residents will be able to substantially reduce their exposure to loss by addressing neighbourhood vulnerabilities. This relatively small investments of time and effort will improve wildfire safety.

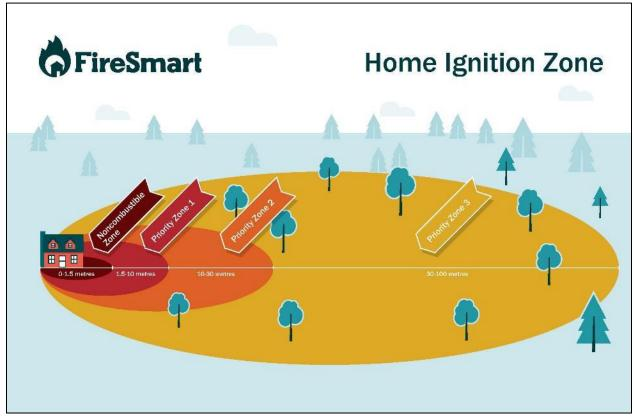


Figure 9: Fire Priority Zones 1a, 1, 2, and 3 collectively comprise the 100m home ignition zone (HIZ).





Map 5: Fire Priority Zones 1a, 1, 2, and 3 for a typical property within the Heritage Hills / Lakeshore Highlands study area.



## 5.0 OBSERVATIONS FROM THE FIELD ASSESSMENT

A field review of Heritage Hills / Lakeshore Highlands was conducted by Bruce Blackwell RPF, RPBio and Judith Cowan, RPF on August 28, 2019. The intent of the field assessment was to assess the level of wildfire risk to the neighbourhood and to furthermore identify specific vulnerabilities which they and the RDOS could address to assist in bolstering Heritage Hills / Lakeshore Highlands' resilience to future interface fire events.

To this end, complete coverage of the entire neighbourhood was needed during the field assessment and focused especially on subdivisions or homes occurring immediately adjacent to forested vegetation, as well as building construction typologies and materials, remnant forest patches and green corridors embedded within the neighbourhood, landscaping around homes, one-way access routes and dead end roads, and the location of water delivery (fire hydrants) and electrical power supply.

The following data was collected as part of the field review:

- The location of access points into the neighbourhood;
- Evacuation routes;
- Exterior building materials commonly used on homes;
- Forest / grassland vegetation in the WUI;
- Ornamental landscaping around homes and along roads;
- Critical infrastructure including water systems and power supply;
- The pattern of existing and new development within the WUI; and
- Topographical factors influencing the spread of, or barrier to wildfire.

Photographs and notes of the neighbourhood were taken for documentation.

## 5.1 BUILDING CONSTRUCTION

Individual interface homes in the Study Area are in various states of FireSmart conditions. The majority of homes have rated roofing (Class A or B which is rated as fire-resistive), though there are still a considerable number of homes with unrated cedar shake roofs (Figure 10) and other non-rated roofing. In addition, many of these homes back directly up to forest, natural area, or ravine edges. Cladding, soffits, and eaves throughout the study areas are constructed of a range of materials, from unrated vinyl to non-combustible materials, such as stone and stucco. The majority of newer homes are, in general, constructed of materials which are compliant with FireSmart standards (Figure 11).



Figure 10. Non-compliant homes roofed in cedar shakes with accumulations of needles in gutters and crevices.





Figure 11: New homes are generally built to FireSmart building construction standards.

The key building elements which should be constructed to FireSmart standards are outlined below.

### **Roofing Material:**

Roofing material is one of the most important characteristics influencing a home's vulnerability to fire. Roofing materials that can be ignited by burning embers increases the probability of fire related damage to a home during an interface fire event.

In many communities, there is no fire vulnerability standard for roofing material. Homes are often constructed with unrated materials that are considered a major hazard during a large fire event. In addition to the vulnerability of roofing materials, adjacent vegetation may be in contact with roofs, or roof surfaces may be covered with litter fall from adjacent trees. This increases the hazard by increasing the ignitable surfaces and potentially enabling direct flame contact between vegetation and structures.

## **Building Exterior - Siding Material:**

Building exteriors constructed of vinyl or wood are considered the second highest contributor to structural hazard after roofing material. These materials are vulnerable to direct flame or may ignite when sufficiently heated by nearby burning fuels. The smoke column will transport burning embers, which may lodge against siding materials.

## **Balconies and Decking:**

Open balconies and decks increase fire vulnerability through their ability to trap rising heat, by permitting the entry of sparks and embers, and by enabling fire access to these areas. Closing these structures off limits ember access to these areas and reduces fire vulnerability.



### **Combustible Materials:**

Combustible materials stored within 10 m of residences are also considered a significant issue. Woodpiles, propane tanks and other flammable materials adjacent to the home provide fuel and ignitable surfaces. Locating these fuels away from structures helps to reduce structural fire hazards and makes it easier and safer for suppression crews to implement suppression activities adjacent to a house or multiple houses.

### **Other Factors:**

In addition to the vulnerability of roofing materials, adjacent vegetation may be in contact with roofs, or roof surfaces may be covered with litter fall from adjacent trees. This increases the hazard by increasing the ignitable surfaces and potentially enabling direct flame contact between vegetation and structures.

Although non-combustible exterior materials are often chosen for new developments and structures and are therefore generally compatible with FireSmart principles, a 2016 investigation by Westhaver<sup>3</sup> after the Fort McMurray wildfire revealed that the leading contributor to hazard and hence home survivability were vegetation and fuel conditions surrounding the home. This highlights that these factors need to be addressed in tandem in order for a structure to be in FireSmart compliance.

### 5.2 **VEGETATION ISSUES**

Landscaping on private property within the study area is generally not compliant with FireSmart standards and represents a considerable hazard to individual properties and the entire neighbourhood. Most properties are largely landscaped with shrubby, juniper ground cover, and tall cedar privacy hedges. Some also have coniferous trees with interconnected crowns (Figure 12). Juniper, cedar, and other coniferous hedging are highly flammable. Coniferous overstory, such as ponderosa pine, deposit dry and flammable needles onto roofing and can accumulate on roof corners and in gutters. Newer developments, while generally complying with FireSmart building standards, are not FireSmart compliant in regards to landscaping. Site visits to new developments along the upper reaches of Heritage Blvd and Christie Mount Ln show juniper and cedar hedging are still the predominant selection for landscaping vegetation within Heritage Hills / Lakeshore Highlands. The majority of hazard to individual homes across the study area can be attributed to vegetation/ fuel, much of which are planted and part of the landscape.

<sup>&</sup>lt;sup>3</sup>Westhaver, A. 2017. Why some homes survived: Learning from the Fort McMurray wildland/urban interface fire disaster. Retrieved from: <a href="https://issuu.com/iclr/docs/west">https://issuu.com/iclr/docs/west</a>haver fort mcmurray final 2017




Figure 12: Homes surrounded by hazardous vegetation.



### 5.2.1 **PARKS AND NATURAL AREAS**

In addition to these observed vegetation issues on private properties, some structures are built proximal to hazardous fuels in ravines which make them vulnerable to wildfire moving up slopes and along deep draws which are a result of the Study Area's varied topography. These sites are water shedding and support dry, and flammable vegetation (Figure 13). Houses adjacent to these areas are at risk for the following reasons:

- Creek ravines with flammable vegetation on their slopes are capable of wicking and concentrating heat, contributing to fast spread rates in a limited amount of time;
- Evacuation would be complicated;
- The draws would funnel smoke;
- Currently homes are not FireSmart;
- There are no adequate setbacks from slopes; and
- A fire could quickly run up slope, gathering heat and energy as it races uphill.



Figure 13: Typical draw with hazardous vegetation occurs throughout the neighbourhood.



## 5.2.2 LANDSCAPING AND HAZARDOUS FUELS

The entire neighbourhood is at risk from spotting, and all the coniferous hedging and landscaping have the potential to act as conduits for houses to catch on fire. Cedar hedging and juniper shrubs were evident throughout the study area and were the typical landscaping choices observed on numerous properties. Conifers have volatile extracts and combined with low foliar moisture content during the dry summer months the overall flammability is magnified.

With respect to mulching materials, chips do not carry flaming combustion if they are no more than 5-10cm deep. Bark mulch; however, comes in larger piece sizes (7.5-10 cm or 3 / 4" in length), and furthermore is drier and therefore more hazardous. The piece size of mulch materials to be concerned with is  $\leq$  12.5 cm / 5" in length.

There are considerable challenges to achieving FireSmart landscaping in Heritage Hills / Lakeshore Highlands. In portions of the neighbourhood where the housing stock is older and landscaping is mature, there is little incentive to replace landscaping. Additionally, FireSmart landscaping is seen by some as not aesthetically pleasing, costly, or high-maintenance.

These landscaping challenges faced by many homeowners pertain specifically to limited space, privacy and the desire to create visually explicit edge treatments to demarcate property ownership from adjacent lots with evergreen vegetation screens. Ornamental plant characteristics fulfilling these criteria have an upright branching habit, compact form, dense foliage, as well as a moderate growth rate. Dwarf and ornamental conifers such as juniper and cedar hedging are popular choices and grow well in the Study Area and the Okanagan Valley if supplied with supplemental water. Yet conifers such as these which have needle or scale-like foliage are highly flammable and not compliant with FireSmart principles and should be omitted from the 10 m Fire Priority Zone of the planned home footprint.

## 5.3 ACCESS AND EVACUATION

The evacuation of residents during an interface fire along with the possibility of entrapment scenarios is a significant problem for Heritage Hills / Lakeshore Highlands and will require discussion and the preparation of a coordinated plan between the RDOS, residents, the business community, Emergency Management BC, and first responders. There are no secondary access roads throughout the neighbourhood and a number of dead-end roads that may be inaccessible / unsafe during a wildfire and lead to entrapment issues (Eagle Ridge Rd, Sunnybrook Dr, Christie Mountain Ln, Big Horn Trail, Apple Crt, among others). In addition, the major roads which would be used during an evacuation have hazards which compromise safe evacuation. These major evacuation routes are:

- Heritage Blvd and Christie Mountain Ln are the main evacuation routes for the upper reaches (eastern) part of the Study Area;
- Sunnybrook Dr and Eagle Ridge Rd, in the central part of the neighbourhood; and
- Highland Dr and Parsons Rd in the south-central part of the neighbourhood



The above evacuation routes connect either directly or indirectly (through a series of intermediate roads) to the two access points into the neighbourhood: 1) Parsons Rd on the Study Area's southern boundary, and Highland Dr which connects to the main lakeshore arterial road- Eastside Rd.

These routes have been identified by Blackwell as logical choices because they traverse larger portions of the neighbourhood (as opposed to shorter street sections). These roads are circuitous and narrow with swathes of flammable vegetation on roadside edges in some areas. In addition, the three routes outlined above each have only one access point into the neighbourhood and are not connected to one another at any point (Figure 14).

Access (for first responders) and evacuation during a wildfire emergency often must happen simultaneously and road networks should have the capacity to handle both. The subdivisions and lots within Heritage Hills / Lakeshore Highlands which are accessed by cul-de-sac or dead-end roads are of particular concern for fire suppression, emergency response, and evacuation. These areas should be reviewed for secondary access options.






Figure 14: Dead end road at Christie Mountain Ln (L); and narrow evacuation route flanked by flammable vegetation.

#### CRITICAL INFRASTRUCTURE 5.4

Protection of infrastructure during a wildfire event is important to ensure that emergency response is as effective as possible, coordinated evacuation can occur if necessary, and essential services in the study



area can be maintained and/or restored quickly. Critical infrastructure includes emergency and medical services, water, electrical service, transportation, major water infrastructure, and communications infrastructure.

It is recognized that there are many other physical structures, systems, and facilities that are extremely valuable to the RDOS, residents, and the private company who owns and manages the water system are required for the healthy, efficient functioning of the local economy and the livability of the community.

Electrical service for most of the Study Area is received through a network of wood pole transmission and underground distribution infrastructure supplied through BC Hydro and Fortis BC. Those neighbourhoods that depend on wood pole distribution lines (small, street-side poles) to connect homes and subdivisions would be vulnerable to fire, which could disrupt service to portions of the community.

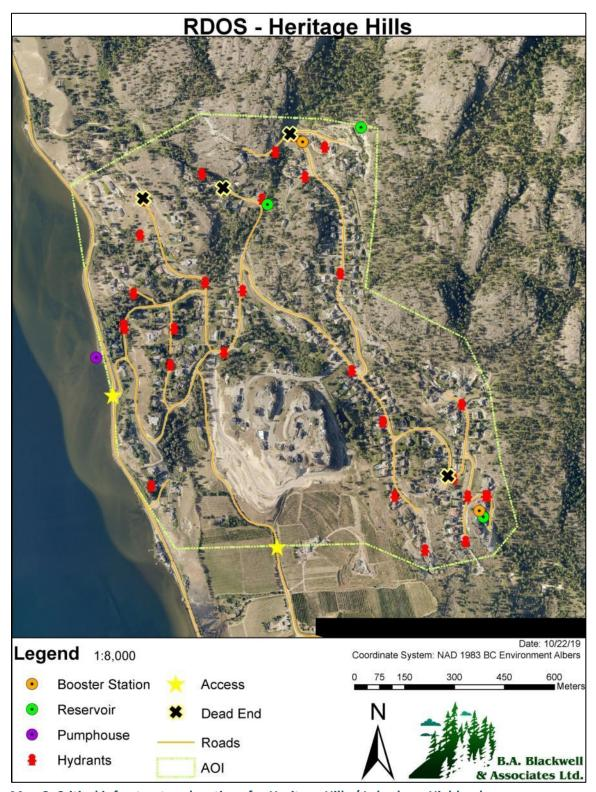
Currently neither the neighbourhood nor the RDOS, have access to water infrastructure information as it is held and owned by a private company. It is unknown if the current water supply and water pressure capacity is sufficient to actively suppress more than one house fire at a time. Figure 15 and Map 6 show the locations of important water infrastructure (hydrants and water pump stations).





Figure 15: BC Hydro transmission lines (L); and water pump stations (R) comprise the critical infrastructure in the Study Area.





Map 6: Critical infrastructure locations for Heritage Hills / Lakeshore Highlands.



# 6.0 FIRESMART RECOMMENDATIONS

A fire originating in, or spreading from the forested hills and bluffs surrounding Heritage Hills / Lakeshore Highlands has the potential to spread into the neighbourhood under high or extreme fire danger by means of radiant or convective heat transfer or through spotting. With FireSmart building materials, FireSmart landscaping, and executing fuel management, evacuation, and water / power supply recommendations in this report, the risk to the neighbourhood from spotting and/or an ember shower should be sufficiently mitigated and the likelihood of fire spread reduced.

Furthermore, FireSmart mitigation activities should be approached as a multi-year (> 10-year) project with incremental build-out as new development or re-development land use changes occur. It has two levels of modification: the site (individual lot or parcel) and community or neighbourhood.

For this report, two classes of structures were considered: critical infrastructure; and residential or commercial infrastructure. Critical infrastructure is distinct as it provides important services that may be required during a wildfire event or may require additional considerations or protection. As outlined in Section 4.3, FireSmart principles are important when reducing wildfire risk to both classes of structure and are reflected in the outlined recommendations. The RDOS and Heritage Hills / Lakeshore Highlands neighbourhood should aim to:

- Enhance protection of critical infrastructure from wildfire; and
- Encourage private homeowners to voluntarily adopt FireSmart principles on their properties.

The two main avenues for implementing FireSmart include:

- Change the vegetation type, density and setback from the structure; and
- Change the structure (where feasible) to reduce vulnerability to fire and reduce the potential for fire to spread to or from a structure.

# 6.1 STRUCTURE PROTECTION

Ensuring that homes can withstand an interface fire event is a key consideration in protecting the wildland urban interface zone from fire. Often, it is a burning ember traveling some distance (spotting) and landing on vulnerable housing materials, rather than direct fire/flame (vegetation to house) contact, that ignites a structure. Alternatively, the convective or radiant heating produced by one structure may ignite an adjacent structure if it is within close proximity. Structure protection is focused on ensuring that building materials and construction standards are appropriate to protect individual homes from interface fire. Materials and construction standards used in roofing, exterior siding, window and door glazing, eaves, vents, openings, balconies, decks and porches are primary considerations in developing FireSmart neighbourhoods. Housing built using appropriate construction techniques and materials is less likely to be impacted by interface fires.

While many communities established to date in the Okanagan were built without significant consideration with regard to interface fire, there are still ways to reduce home vulnerability. Changes to roofing



materials, siding, and decking can ultimately be achieved through long-term changes in bylaws and building codes.

The FireSmart approach a recognized template for reducing and managing fire risk in the wildland urban interface. The most important components of the FireSmart approach are the adoption of the hazard assessment systems for wildfire, site and structure hazard assessment, and the proposed solutions and mitigation outlined for vegetation management, structure protection, and infrastructure. Where fire risk is unacceptable, the FireSmart standard should, at a minimum, be applied to new developments and, wherever possible, the standard should be integrated into changes to, and new construction within, existing residential structures within WUI areas.

Recommendation 1: Identify the hazardous components on the home and develop short and long-term strategies to convert them over time to fire-resistive materials with roof replacements as a first priority, followed by replacement of exterior siding and decking with fire resistant materials. For exterior siding materials (cladding) brick, stucco, or heavy timber materials offer much better resistance to fire. While wood may not be the best choice for use in the WUI, new treatments and paints are now available for wood that increase its resistance to fire and they should be considered for use. In addition, propane tanks and wood piles should be containerized, sealed and located 10m away from the home and outbuildings should not abut the primary residence but have a minimum separation of 5 m.

To encourage the retrofitting of existing homes, create incentives such as granting rebates for roof replacement or developing a life-cycle replacement plan that can be incrementally implemented over time (i.e. 1 roof replaced every 2-5 years).

Recommendation 2: Apply for funding from the UBCM's (Union of BC Municipalities) Community Resilience Investment (CRI) program and work with the OKFVFD to coordinate exterior rooftop sprinkler kits to community residents (at a cost).

Recognizing that bringing a structure in compliance with FireSmart standards is an incremental process, exterior sprinklers afford additional protection measures. Sprinklers can be effective at increasing a structure's resistance to ignition by elevating moisture levels and relative humidity in the atmosphere on and around the home, including surface and fine fuels (conifer needles and small twigs) within 10 m of the home footprint. Because of this, sprinklers are effective at slowing fire spread and extinguishing windcarried embers that may ignite portions of the home, or leaf litter that has accumulated around the home. Sprinklers used for structure protection should follow the United States' National Fire Protection Association (NFPA) standards<sup>45</sup>.

Necessary to the proper functioning of sprinklers during an emergency situation is the acquisition of a secure water source that is able to maintain enough water pressure during the two-hour period. This

<sup>&</sup>lt;sup>4</sup> NFPA 1144 Standard for Reducing Structure Ignition Hazards from Wildland Fire. 2013 Edition.

<sup>&</sup>lt;sup>5</sup> NFPA 1141 Standard for Fire Protection Infrastructure for Land Development in Wildland, Rural, and Suburban Areas. 2012 Edition.



would involve tapping into the existing water pump system and associated infrastructure. Alternatively, rainwater capture and storage systems could be installed at two different scales to pump ancillary water for fire suppression:

- 1. 500- 1000 gallons for homes; and
- 2. 5000+ gallons for groups of homes or individual subdivisions.

Exterior rooftop sprinkler kits must be installed and tested at the beginning of every wildfire season (generally May – September) and are only effective only on those homes and properties which have been modified to FireSmart standards (rated roof, minimal wood siding, no open eaves, no coniferous vegetation within 10m of the home).

### **VEGETATION MANAGEMENT** 6.2

Vegetation management, also referred to as fuel management is considered a key element of the of the FireSmart approach.

Vegetation management should be strategically focused on minimizing impact while maximizing value to the neighbourhood. For example, understory thinning or surface fine woody debris removal may suffice to lower fire risk. In situations where the risk is high, a more aggressive vegetation management strategy may be necessary. Vegetation management must be evaluated against the other elements outlined above to determine its necessity. Its effectiveness depends on the longevity of treatment (vegetation grows back), cost, and the resultant effect on fire behaviour. Some of the concerns encountered by both approving authorities (local government) and residents:

- Challenges with adjacent private / crown land
- Challenges with debris disposal: opportunity is a community chipping program
- Surface fuel accumulation and loading

Yet of all the actions that homeowners can perform, landscaping is the least expensive element and totally within their control and does not need input, collaboration or discussion with other agencies for more complicated issues such as roads, water delivery and supply or a greater outlay of expenditure such as roof replacement. The types of vegetation can be classified into ornamental landscaping (plantings by homeowners) and native vegetation.

### 6.2.1 **ORNAMENTAL LANDSCAPING**

Recommendation 3: Individual homeowners should incorporate FireSmart landscaping principles within their property and remove all flammable coniferous shrubs and hedges (i.e. juniper, cedar hedging) in a 10 m radius around the home footprint. Larger size coniferous trees may be retained depending upon size and proximity to the home. Larger size coniferous trees may be retained if no more than 35% of its live foliage is removed. If larger trees are capable of being pruned raise the crown base height to a minimum of 3 m above the ground surface. All coniferous foliage above and to the sides of the home must have a separation distance of 5m.



**Recommendation 4:** Homeowners should remove bark mulch, wood chips, and other flammable surface ground coverings in a 2m radius around the home, outbuildings, decks and stairs. These flammable materials are significant ignition sources which often result in fire spread into the home and represent FireSmart Priority Zone 1a.

**Recommendation 5:** Encourage individual homeowner participation in removing excess and flammable vegetation from their property by organizing a neighbourhood chipping program, free yard waste dropoff, a scheduled garden debris burning weekend with neighbourhood representatives. Also include distribution of additional educational materials, such as FireSmart landscaping design and FireSmart plant selection information.

**Recommendation 6:** Develop an outreach plan to residents to raise public awareness around fire hazard on their property and within their neighbourhood and the actions they can do to significantly reduce the risk. Some initial resistance may be able to be overcome by public education regarding the opportunities for affordable, aesthetic, low flammability landscaping options that are adapted to the climate. One such format could be a FireSmart preparedness information day held at the beginning of each fire season in a local venue.

**Recommendation 7:** Contact local nursery growers in order to promote FireSmart landscaping principles and encourage the availability of compliant plant species and discourage the continued use of flammable vegetation for landscaping within 10m of home footprints. There are a number of broadleaved deciduous and evergreen plants with low flammability which can be used for landscaping within FireSmart PZ 1 (within 10 m of structures).

**Recommendation 8:** Consider developing an alternative plant species list to assist homeowners and businesses seeking choices to juniper and cedar landscaping for their property. There are a number of broadleaved deciduous and evergreen plants with low flammability which can be used for landscaping within FireSmart PZ 1 (within 10 m of structures) and for the appropriate Canadian Plant Hardiness Zone for the Okanagan Valley (Zone 7a). This list need not be comprehensive, but instead should be seen as a starting point or example for landscaping standards to be followed up with local nursery growers who can confirm their regular availability in stores. Plants that are fire resistant/ have low flammability generally have the following characteristics:

- Foliage with high moisture content (moist and supple),
- Little dead wood and do not tend to accumulate dry and dead foliage or woody materials, and
- Sap that is water-like and without a strong odour.

Hedge and shrub examples which thrive in Zone 7 and are low flammability include, but are not limited to: boxwood, wolf willow, Oregon grape, mock orange, euonymus, cranberry cotoneaster, firethorn, Cheyenne privet, and rose. Table 3 displays a list of low flammability or fire-resistant landscaping options for the Okanagan valley area. This list is not comprehensive, but instead should be seen as a starting point or example for landscaping standards.



Table 3: Low flammability landscaping options for the Okanagan area.

Zone	Latin Name	Common name					
Ornamental species							
4	Berberis thunbergii Japanese Barberry						
5	Euonymus japonicus 'Green Spire'	Green Spire Euonymus					
5	Leucothoe fontanesiana 'Rainbow'	Rainbow Leucothoe					
4	Ligustrum vulgare 'Cheyenne'	Cheyenne Privet					
5	Pieris japonicum cultivars	Japanese Pieris					
5a	Pyracantha coccinea 'Teton'	Firethorn					
4	Rosa rugosa 'Hansa' or 'Mediland'	Rose					
Species native to the Okanagan							
3	Ceanothus sanguineus Red-stemmed ceanothus						
4	Elaeagnus commutata wolf willow						
3	Mahonia aquifolium Oregon grape						
2	Sorbus sitchensis Mountain ash						

It is important to note that even fire-resistant plants can burn if not maintained. Grass, shrubs, and herbs must be maintained in a state that reduces fire hazard by maintaining foliar moisture content. This can be accomplished by:

- Choosing plant species that are well-adapted to the site (microclimate and soils of the parcel);
- Incorporating a landscape design where trees, shrubs and herbs are planted in discrete units and are manageable by hand watering;
- Removal of dead and dying foliage; and/or,
- Installing irrigation.

Depending solely on irrigation to maintain landscaping in a low flammability state can be limiting, and may actually increase the fire hazard on the parcel, particularly in times of drought and watering restrictions. Lack of irrigation in times of watering restrictions may create a landscape which is unhealthy, unsightly, as well as dead, dry, and highly flammable. There are a number of resources available to aid in development of FireSmart compliant landscaping, and for a list of fire resistant plants, refer to the FireSmart Guide to Landscaping at <a href="https://www.firesmartcanada.ca/resources-library/firesmart-guide-to-landscaping">https://www.firesmartcanada.ca/resources-library/firesmart-guide-to-landscaping</a>. Other helpful links for finding fire resistant landscaping options can be found at:

- <a href="http://www.wacdpmc.org/images/Fire-Resistant-Plants.pdf">http://www.wacdpmc.org/images/Fire-Resistant-Plants.pdf</a>
- http://www.firefree.org/wp-content/uploads/2016/02/Fire-Resistant-Plants.pdf

<sup>&</sup>lt;sup>9</sup> Government of Alberta "FireSmart Guide to Landscaping"

<sup>&</sup>lt;sup>6</sup> Washington Association of Conservation Districts (WACD) Plant Material Center

<sup>&</sup>lt;sup>7</sup> A Pacific Northwest Extension Publication: Oregon State University, Washington State University, University of Idaho. August 2006.



<ul><li>http://ar</li></ul>	ticles.extension.org	/pages/	/32729	/selectin	g-firewise-	plants <sup>5</sup>
-----------------------------	----------------------	---------	--------	-----------	-------------	---------------------

 $<sup>^{\</sup>rm 8}$  BC Wildfire Service: Wildfire Prevention for Your Home & Community from Wildfire.

<sup>&</sup>lt;sup>9</sup> Cooperative extension "Selecting Firewise Plants"



**Recommendation 9**: Explore cost-effective ways to reduce homeowner's vegetation removal and pruning costs associated with tree work by cultivating a relationship with a local tree removal company to negotiate discounted rates if multiple homes were involved.

**Recommendation 10:** Communicate safe grass management during the fire season to limit the abundance of cured material that can quickly carry a surface fire and ignite structures (grass should be cut when it is curing in June). Best practices for grass care can be distributed through a variety of devices including social media, posting on the RDOS website, public outreach at community or neighbourhood events.

## 6.2.2 FUEL MANAGEMENT

Vegetation management is the planned manipulation and/or reduction of living and dead forest fuels for land management objectives (e.g., hazard reduction). Fuels can be effectively manipulated to reduce fire hazard by mechanical means, such as tree removal or modification, or abiotic means, such as prescribed fire. The goal of fuel management is to lessen potential fire behaviour proactively, thereby increasing the probability of successful containment and minimizing adverse impacts to values at risk. More specifically, the goal is to decrease the rate of fire spread, and in turn reduce fire size and intensity, as well as crowning and spotting potential (Alexander, 2003).

**Recommendation 11:** Apply to the provincial Community Resilience Investment (CRI) through the FireSmart Community Funding & Supports program to increase community resiliency by undertaking community-based FireSmart planning and activities that reduce the community's risk from wildfire. For homeowners on private land local rebate programs are available to those who complete eligible FireSmart activities on their own properties.

Recommendation 12: In order to ensure that evacuation routes extend to all homes and structures within the neighbourhood, along designated evacuation routes, remove antelope bush and conifer regeneration along roads which can colonize these edges and form dense hazardous fuel types. Target small stems for thinning (<12.5cm diameter at breast height [DBH]), individual trees pruned up to 2m, and needles / surface litter removed and disposed offsite (no dumping). A qualified professional (QP) should be hired to develop a fuel management prescription. Since the Ministry of Transportation and Infrastructure (MoTI) owns and manages road right-of-ways, the RDOS should facilitate contact and discussion between the residents and MoTI to investigate options for conducting fuel management along roadways which could include:

- Request MoTI directly to perform the work;
- Work cooperatively with MoTI to acquire necessary permits for implementation by residents or through a contractor; or
- Co-ordinate fuel management initiatives to occur as part of MoTI's routine roadway vegetation management. .<sup>10</sup>

<sup>&</sup>lt;sup>10</sup> Province of BC Ministry of Transportation and Infrastructure (MoTI) contacts: accessed November 25, 2019. https://www2.gov.bc.ca/gov/content/governments/organizational-structure/ministries-organizations/ministries/transportation-and-infrastructure/ministry-contacts



**Recommendation 13:** Investigate the residual fire hazard resulting from the fuel management project on Crown land which was implemented five years ago. The footprint of the treatment is adjacent to the east boundary of the neighbourhood. Make contact with FLNRORD to learn more and communicate this information to residents and share with residents and the OKFVFD. A QP with experience in wildfire management could be retained to perform a wildfire threat assessment in the forest immediately adjacent to the community to identify additional fuel treatment opportunities.

# 6.3 ACCESS AND EVACUATION

Emergency access and evacuation planning is of particular importance in the event of a wildfire event or other large-scale emergency. Road networks in a community serve several purposes including providing access for emergency vehicles, providing escape/evacuation routes for residents, and creating fuel breaks. Access and evacuation during a wildfire emergency often must happen simultaneously and road networks should have the capacity to handle both. If a wildfire were to impact these roads or any of the major evacuation routes described above, smoke and poor visibility, car accidents, wildlife, and other unforeseen circumstances can further complicate evacuations and hinder safe passage.

There are no secondary access roads in the neighbourhood. The pattern of development throughout the neighbourhood consists of clustered homes grouped into subdivisions located at the terminus of deadend roads which are circuitous, narrow, and therefore likely to be inaccessible / unsafe during a wildfire with reduced visibility under heavy smoke conditions, and causing entrapment issues.

There are only two access points into the neighbourhood (one is from the south via Parsons Rd, and the second is from the west via Eastside Rd). Both access points are located in the southwest portion of the community. Furthermore, there is a significant portion of properties which are accessible by private driveways and narrow, local dead-end roads. As such, a review of accessibility issues within the fire protection area is suggested.

**Recommendation 14:** Identify and map the two access points into the community. In addition, identify the main roads which will act as the safe evacuation routes for the majority of residents (main routes are Highland Dr, Heritage Blvd, Sunnybrook Dr, and Christie Mount). Entry points and access routes should have clearly visible signage so routes can be navigated safely during a wildfire, in smoky conditions to residents and visitors /tourists who may be unfamiliar with the area. Access points and evacuation routes should be mapped and shared with the OKFVFD, businesses, Emergency Management BC, and residents alike. Develop access plans to be shared with businesses and residents.

**Recommendation 15:** Although no opportunities exist to locate additional access points into the neighbourhood along Eastside Rd, opportunities should be explored through a feasibility study to connect roads within the neighbourhood at strategic locations. Possibilities include linking Vintage Blvd with Parsons Rd, and Christie Mount with Sunnybrook Dr. As new road infrastructure would be a considerable cost undertaking, any planned infrastructure upgrades may provide the opportunity and economies of scale to consider creating linkages within the existing road network. Installing and formalizing trail linkages between roads to facilitate evacuation on foot by people with no mobility challenges would offer an



alternative evacuation plan for this neighbourhood. Coordination with, and the involvement of MoTI is key as they are the approval agency for subdivisions and they typically own and maintain all road infrastructure. Although the RDOS does not regulate, build, or operate roads in the Study Area their involvement as facilitator between the residents and MoTI is necessary.

**Recommendation 16:** Conduct mock evacuation exercises in the dark to mimic smoky conditions causing poor visibility and disorientation. These exercises should be organized, coordinated and conducted between the OKFVFD and RDOS, with input and cooperation from residents.

**Recommendation 17:** It is typical that during emergency situations the RDOS (and possibly BCWS) will coordinate and issue Evacuation Alerts and Orders. However, Heritage Hills / Lakeshore Highlands residents can be proactive and develop a notification warning / communication system amongst one another to facilitate efforts to ensure the safety of everyone. This could involve select individuals who would be responsible and willing to be the key person who mediates between other jurisdictions and distributes information to area residents and businesses.

**Recommendation 18:** Develop a communication strategy targeting tourists and visitors unfamiliar with the area on emergency evacuation procedures during and emergency. Install signage at designated evacuation routes, travel hubs, local businesses, etc. and communicate to residents, tourists, agricultural producers and wineries.

**Recommendation 19:** Because existing evacuation routes all travel downslope to Eastside Lake Rd for egress options north and south along Okanagan Lake, and because said routes are narrow, and in some locations circuitous and heavily vegetated, opportunities to create Shelter-in-Place or designated Safe Zones where people can congregate during times of emergency situations when safe egress is hindered. Identify key locations suitable to be used for SIP sites, Safe Zones or marshalling areas. These should be mapped and stored in the RDOS's GIS database, communicated to residents and businesses, and inserted into emergency management and evacuation plans.

**Recommendation 20:** Determine if there are property owners in the neighbourhood with livestock or horses, in order to pre-plan protocols for the safe transport of animals during an interface fire.

## 6.4 CRITICAL INFRASTRUCTURE

The Study Area has a transmission line running through the eastern end of the AOI and has wooden distribution poles.

# 6.4.1 POWER SUPPLY AND DELIVERY (BC HYDRO) WATER SUPPLY AND DELIVERY (PRIVATE SYSTEM)

Water is the single most important suppression resource. Recommendations include: installing reservoir or hydrant systems in areas of poor water availability, identifying and mapping alternative water sources, and ensuring new developments have sufficient hydrant coverage. Improving water availability in identified areas and mapping alternative water sources is ongoing and should continue.



Back-up power sources should be installed for all critical infrastructure, including pump-supplied water systems, to ensure the system can continue to operate at an acceptable level during a wildfire event. It is recommended that the private water supply company be consulted in order to complete a Fire Flow/ Water Supply Vulnerability Assessment across its water delivery and supply system to identify those areas which may have insufficient/ unreliable water supplies and to provide recommendations to reduce the neighbourhood's water supply vulnerability.

**Recommendation 21:** Involve Lakeshore Waterworks in the neighbourhood's FireSmart initiatives and wildfire hazard issues conduct a feasibility study to assess and determine water supply, pressure, and flow rate capability in the event of an interface fire; in order to achieve incremental improvements over the water system's life cycle. This is a long-term project and would require the support and involvement of residents, the owner of the water supply system (Lakeshore Waterworks) and the BC Comptroller of Water Rights which regulates private water utilities in BC.<sup>11</sup> Investigate if UBCM CRI application funding extends to the assessment of privately-owned water utility systems.

**Recommendation 22:** Identify and map in a GIS database (in collaboration with the privately-owned company supplying water services and RDOS) the critical infrastructure the community depends upon in an emergency situation (reservoirs, water and sewer pump stations, communications, BC Hydro transmission and distribution lines, FortisBC alignments, etc). Provide this information to BCWS and identify options to protect this infrastructure from wildfire.

## 7.0 ROLES AND RESPONSIBILITIES

There are a range of hierarchies and relationships between all the different players involved in moving the Heritage Hills / Lakeshore Highlands neighbourhood to a more wildfire resilient community, and include:

- All neighbourhood residents;
- The FireSmart neighbourhood committee group (Heritage Hills / Lakeshore Highlands FireSmart Board);
- Communication between individual residents, in particular neighbours that are directly adjacent to one another;
- Collaboration with the Residents, RDOS and the Lakeshore Waterworks;
- Interaction with emergency responders (RCMP, OKFVFD, Emergency Management BC, BCWS) during emergency response situations;
- Part-time residents and tourists.

Heritage Hills has fire protection services from the Okanagan Falls Volunteer Fire Department.

<sup>&</sup>lt;sup>11</sup> BC Comptroller of Water Rights and the regulation of private water utilities in BC: Accessed November 25, 2019. https://www2.gov.bc.ca/gov/content/environment/air-land-water/water-licensing-rights/private-water-utilities



9-1-1 fire calls for the South Okanagan-Similkameen are relayed to a secondary dispatch centre at the Kelowna Fire Hall. At that location, Regional Fire Dispatchers handle a multitude of calls from fire, marine, motor vehicle accidents, and medical first response

- BCWS
- RDOS
- RCMP
- EMBC
- Neighbourhood residents
- Business owners (wine and agriculture producers)

# 8.0 NEXT STEPS

This Community Assessment Report contains the necessary information and forms the basis from which a FireSmart Community Plan can be developed. The recommendations contained within this report should be implemented in a collaborative manner amongst residents, the RDOS, and outside agencies as necessary, and should be updated and modified as needed over time. A multiplicity of groups and agencies with varied jurisdictions over land use in the RDOS including municipal, regional and provincial authorities, First Nations, utility providers, agricultural producers and businesses will be important partners throughout the implementation of this report and the development of an actionable FireSmart Community Plan. Ultimately, this FireSmart initiative and subsequent wildfire mitigation actions have been and will be created by residents of the Study Area, for the community of Heritage Hills / Lakeshore Highlands.

After reviewing the content of this assessment and its recommendations, the Heritage Hills / Lakeshore Highlands FireSmart Board will be created, and in consultation with its advisors will determine whether or not it wishes to pursue seeking FireSmart Community recognition status.

If the report and recommendations are accepted and recognition will be sought, the Heritage Hills / Lakeshore Highlands FireSmart Board will create agree-upon, area-specific solutions to the FireSmart Community Assessment Report recommendation and prepare a FireSmart Community Plan in cooperation with their LFR, the RDOS and OK Falls Volunteer Fire Department personnel who may be acting as advisors.

Assuming Heritage Hills / Lakeshore Highlands seeks to achieve national recognition as a FireSmart Community, it will integrate the following standards into its FireSmart Community Plan:

- Sponsor a local FireSmart Board that maintains the FireSmart Community program and recognition status;
- Continue to work with the LFR or enlist the assistance of a WUI specialist to complete a FireSmart Community Plan which identifies agreed-upon, achievable local solutions;



- Invest a minimum of \$2.00 annually per capita in its local FireSmart events and activities (work done by community volunteers and/or contractors as can provincial grants dedicated for that purpose);
- Hold a FireSmart event (e.g. FireSmart Day, community chipping and disposal day) each year that is dedicated to a local FireSmart project; and
- Submit an application form with supporting information to FireSmart Canada. This application process documents continuing participation in the FireSmart Communities Program with respect to the above criteria.



# 9.0 REFERENCES

Alexander, M.E. 2003. Understanding Fire Behaviour – The key to effective fuels management. Fuel management workshop. Hinton, AB.

Klinka, K., and Green, R.N. A field Guide for Site Identification and Interpretation for the Vancouver Forest Region. Province of BC – Ministry of Forests Research Program, Victoria BC. 1994

Lloyd, D, K. Angove, G. Hope and C. Thompson. 1990. A Guide to Site Identification and Interpretation for the Kamloops Forest Region. Land Management Handbook No. 23. ISSN 0229-1622.

Meidinger D. and Pojar, J. *Ecosystems of British Columbia – Special Report Series 6*. British Columbia Ministry of Forests – Research Branch, February 1991.

National Fire Protection Association. *Standard for Fire Protection Infrastructure for Land Development in Wildland, Rural, and Suburban Areas (1141)*. 2012.

National Fire Protection Association. *Standard for Reducing Structure Ignition Hazards from Wildland Fire* (1144). 2012.

PCIC, 2014: Testing the Monthly drought code as a metric for fire weather in southeast BC, Summary Report. Shumlich, M. (ed).

Partners in Protection. Wildfire Hazard Assessment System. In FireSmart: Protecting Your Community from Wildfire. Chapter 2: 1 - 31, 2003.

Partners in Protection Program. FireSmart Homeowner's Manual. BC Wildfire Service, 2009.

Spittlehouse, D.L. 2008. Climate change, impacts, and adaptation scenarios: climate change and forest and range management in British Columbia. B.C. Ministry of Forests and Range, Resources Branch, Victoria, B.C. Technical Report 045. Accessed December 12, 2018: https://www.for.gov.bc.ca/hfd/pubs/docs/Tr/Tr045.htm.

Westhaver, A. 2017. Why some homes survived: Learning from the Fort McMurray wildland/urban interface fire disaster. Retrieved from:

https://issuu.com/iclr/docs/westhaver\_fort\_mcmurray\_final\_2017



# 10.0 SIGNATURE OF LOCAL FIRESMART REPRESENTATIVE

**Project Forester** 

Judith Cowan PN-7314 A B.A. Blackwell & Associates Ltd

Judith Cocian

November 28, 2019

**Reviewing Professional** 

Bruce Blackwell, MSc, RPF, RPBio B.A. Blackwell & Associates Ltd

November 28, 2019

# **11.0 APPENDIX 1**

## FCCRP COMMUNITY WILDFIRE HAZARD ASSESSMENT FORM



This Community Wildfire Hazard Assessment form provides a written evaluation of the overall community wildfire hazard – the prevailing condition of structures, adjacent vegetation and other factors affecting the FireSmart status of a small community or neighbourhood. This hazardis based on the hazard factors and FireSmart recommended guidelines found in FireSmart: Protecting Your Community from Wildfire (Partners in Protection, 2003) and will assist the Local FireSmart Representative in preparing the FireSmart Community Assessment Report. NOTE: Mitigation comments refer to the degree to which the overall community complies or fails to comply with FireSmart recommended guidelines with respect to each hazard factor

Community Name: HERITAGE HILLS / LAKESH	A. V. P. A. L. P. L. C.		
Assessor Name: BRUCE BLACKWELL / JUDITH COWAN		The Charles of the Control of the Co	
Hazard Factor		Mitigation Comments	
1. Roof Assemblies			
Type of roofs     ULC rated (metal, tile, asphalt, rated wood shakes) unrated (unrated wood shakes)	2-5 3-21	There is a mix of roofing materials - mainly asphalt composition shingles. A few hor have cedar shake or metal roofing.	
b. Roof cleanliness and condition  * Debris accumulation on roofs/in gutters; curled damaged or missing roofing material; or any gaps that will allow ember entry or fire impingement beneath the roof covering	2-6	The accumulation of Ponderosa pine Douglas fir needles on roofs and in gutters was common for those homes which have mature trees close to the home.	
2. Building Exteriors			
2.1 Materials			
a. Siding, deck and eaves	2-7 2-8 2-9	Broad range of siding materials - primarily stucco and Hardie-board (cement composite) with minor components of houses with wood cladding, and a few log homes. Most new homes are generally FireSmart. Soffits are often composed of wood.	
b. Window and door glazings (single pane, sealed double pane)	2-10	It can be assumed that all newer homes built after 1970 have double-paned windows, older homes may have single-paned glazing	
c. Ember Accumulator Features (scarce to abundant)  * Structural features such as open eaves, gutters, unscreened soffits and vents, roof valleys and unsheathed crawlspaces and under-deck areas		Moderate to abundant. Decks, roof valleys, overhanging projections (second storey balconies or stairs), and open gutters were most frequently observed. Open eaves and soffits are uncommon. Modern building practices construct them as closed elements.	
d. Nearby Combustibles – firewood, fences, outbuildings	2-11	Sporadic, but most homes had wood fences which are connected to structures and serve to spread fire. Some firewood stacked against homes. Outbuildings varied in setback from home and were variable in their FireSmart compliance.	

RDOS FireSmart November 29, 2019



Ref	Mitigation Comments
ure Pag	ge Reference 3-5
2-14	Primarily ornamental conifers and some native Ponderosa pine and Douglas fire in groups or as stand-alone specimens.
2-17	Many lots had tall cedar hedging planted in linear alignments along property boundaries, often connecting to structures. They are surface, ladder and canopy fuels combined into a single plant and highly capable of spreading fire and igniting structures.
2-16	The most hazardous surface fuel were large expanses of ornamental juniper ground cover that grows horizontally and has a low height profile. It is very flammable and capable of spreading high-intensity surface fire.
tures P	Page Reference 3-9
2-14	Consists primarily of Ponderosa pine and Douglas fir adjacent to homes at the furthest extent of the WUI (Heritage Blvd, Christie Mountain Ln). Crown land lies immediately to the east of the project area
2-17	Most ladder fuels are young to mature Ponderosa pine and Douglas fire, as well as some ornamental conifers
2-16	Beyond 30m is where ornamental landscaping transitions to native vegetation composed of Ponderosa pine, Douglas fir, bluebunch wheatgrass, antelope brush. Surface layer of pine needles or cured grasses often present.
uctures	Page Reference 3-13 Provide mitigation comments on the prevailing PZ3 fuel type
2-16	Expanses of cured grasses which over easily ignitable fuel
	2-17 2-16 2-17 2-16 2-17

November 29, 2019

RDOS FireSmart

Heritage Hills / Lakeshore Highlands



Hazard Factor	Ref	Mitigation Comments
b. Moderate fuel - mixed wood – light to moderate surface and ladder fuels, shrubs	2-17	antelope brush and big sagebrush
c. Heavy fuel - coniferous - moderate to heavy surface and ladder fuels, shrubs	2-14	Dense C-3 stands of young Ponderosa pine are encroaching into the WUI in areas formerly occupied by grasslands, and is a result of active fire suppression over the last century
d. Logging slash, dead/down fuel accumulations	2-16	No slash or dead/down fuel accumulations
e. Diseased forest – without foliage vs with foliage		No significant forest health factors observed
f. Fuel islands <u>within</u> community - treated vs untreated		Fuel islands are scattered throughout the area and occupy slopes of knolls (Vintage Hills) and depressions. Both occur on public and private property.
4. Topography		
4.1 Slope (within 100m of structures)		
a. Slope - Flat or < 10 %, 10 – 30% or >30%	2-19	The Heritage Hills / Lakeshore Highlands neighbourhood is on moderately sloped land (10-30%) interspersed with a knolls, small hills, and depressions. The most prominent knoll is Vintage Hills which has steep side slopes in excess of 50%
4.2 Buildings setback on slopes >30 %, po	sition o	n slope Provide mitigation comments on items a – c as applicable
<ul> <li>a. Setback from top of slope &gt; 10m, or bottom of slope – valley bottom.</li> <li>b. Buildings located mid-slope</li> <li>c. Setback from top of slope &lt;10m, or upper slope</li> </ul>	2-12	Homes are evenly distributed over the landscape on a mixture of regular-, large-sized, and rural lots. The majority of new development is located at the farthest reaches of the WUI (Heritage Blvd, Christie Mountain Ln). Many homes are positioned at the top of slope in upland areas and on knolls/hills with no setback

RDOS FireSmart 58 November 29, 2019



Hazard Factor	Ref	Mitigation Comments	
5. Infrastructure - Access / Egress, Road	s, Drive	ways and Signage	
5.1 Access Routes - Road Layout To Fit	eSmart	Recommended Guideline?	
a. Single Road or Looped Road 3-28		Single road access only. There are no looped roads or secondary access points. The are two access points into the neighbourhood confined to the south eastern part of the assessment area, and making the northern and upland portions vulnerable.	
5.2 Roads- width, grade, curves, bridges a	nd turn	arounds	
a. To FireSmart Recommended Guideline?	3-30	Primarily paved, but are circuitous and narrow in some sections in order to negotiate grade changes. Many roads end in dead-end cul-de-sacs	
5.4 Fire Service Access / Driveways - Grad	le, Widtl	h/Length, Turnarounds	
a. To FireSmart Recommended 3-30 Highly in cul		Highly variable. Newer developments have ample road widths and turn-around space in cul-de-sacs, older neighbourhoods have roads leading into a single lane driveway with no turn-around	
5.5 Street Signs / House Numbers			
a. To FireSmart Recommended Guideline?	3-30	Yes	
6. Fire Suppression - Water Supply, Fire 5	Service,	Homeowner Capability	
6.1 Water Supply			
Fire Service water supply – hydrants, static source, tender or no water supply		Heritage Hills / Lakeshore Highlands has an uneven distribution of hydrant placement. Furthermore, all wat supply information is held by a private water purveyour and not by the RDOS which would present a challer when developing alternative or additional water supply, water pressure and review of hydrant servicing.	
6.2 Fire Service	1		
<ul> <li>Fire Service &lt; 10 minutes or &gt; 10 minutes, no fire service</li> </ul>	2-25 OK Falls Volunteer Fire Department is > 10 minutes away and does not include mus		
6.3 Homeowners Suppression Equipment		TV:	
<ul> <li>Shovel, grubbing tool, water supply, sprinklers, roof-top access ladder</li> </ul>	3-28	Assessment did not go to this detail	

November 29, 2019 RDOS FireSmart 59



Hazard Factor	Ref	Mitigation Comments
7. Fire Ignition and Prevention – Utilities	Chimne	eys, Burn Barrel / Fire Pit, Ignition Potential
7.1 Utilities		
a. To FireSmart Recommended Guideline?	2-24	Yes. There are BC Hydro transmission and distribution lines.
7.2 Chimneys, Burn Barrel / Fire Pit	<u>l</u> .	
a. To FireSmart Recommended Guideline?	2-22	Not assessed to this detail
7.3 Ignition Potential Provide mitigation	comme	ents on items a – d as applicable
<ul> <li>a. Topographic features adversely affect fire behaviour</li> <li>b. Elevated probability of human or natural ignitions</li> <li>c. Periodic exposure to extreme fire weather or winds</li> <li>d. Other</li> </ul>	2-21	a. Spotting could start fires on lower slopes which could travel uphill and threaten structures. Homes at the top of slope should remove all flammable coniferous foliage to create defensible space. b. Continued development into the WUI and increased use of public trails and greenspaces increase the incidence of human-caused ignitions. Increase education and signage along along trailheads and treed areas on public land. c. The Okanagan valley experiences elevated fire weather conditions during the summer and increased wildfire risk. Beyond individual homeowners FireSmarting their property, evacuation planning and training exercises should occur.

### **General Comments**

- Evacuation is the primary wildfire risk the RDOS, businesses and residents should address, as entrapment would likely occur during a wildfire event. Advance planning with first responders and coordination of mock evacuation exercises should occur
- Evacuation routes should be formalized and mapped. Adequate signage along the routes should be installed taking into consideration poor visibility from smoky conditions.
- conduct individual FireSmart home assessments for lots adjacent to Crown land, located at the top of knolls/small hills, or beside park or forest patches to identify appropriate vegetation removal treatments.
- Homes at the top of slopes, creek ravines, or adjacent to intact forest land should remove all the flammable, hazardous, juniper shrubs and cedar hedging in Priority Zone 1 (10m), as well as remove all bark mulch and combustibles within a 2m zone around the footprint of the home (the footprint also includes exterior decks and stairs, or attached structures such as wood retaining walls). This will create defensible space reduce the ignition potential of structures.

November 29, 2019 RDOS FireSmart 60