

## **REGIONAL DISTRICT OF OKANAGAN-SIMILKAMEEN**

Thursday, October 05, 2017 RDOS Boardroom – 101 Martin Street, Penticton

# SCHEDULE OF MEETINGS

9:00 am	-	12:00 pm	Environment and Infrastructure Committee [Page 2]
12:00 pm	-	12:15 pm	Community Services Committee [Page 22]
12:15 pm	-	12:45 pm	Lunch
12:45 pm	-	3:00 pm	RDOS Board [Page 39]

"Karla Kozakevich"

Karla Kozakevich RDOS Board Chair

Advance Notice of Me	etings:
October 19, 2017	RDOS Board/OSRHD Board/Committee Meetings
November 02, 2017	RDOS Board/Committee Meetings
November 16, 2017	RDOS Board/OSRHD Board/Committee Meetings
December 07, 2017	RDOS Board/Committee Meetings
December 21, 2017	- RDOS Board/OSRHD Board/Committee Meetings - CANCELLED
January 04, 2018	RDOS Board/Committee Meetings



**REGIONAL DISTRICT OF OKANAGAN-SIMILKAMEEN** 

**Environment and Infrastructure Committee** 

Thursday, October 05, 2017

9:00 a.m.

# **REGULAR AGENDA**

#### A. APPROVAL OF AGENDA RECOMMENDATION 1

THAT the Agenda for the Environment and Infrastructure Committee Meeting of October 5, 2017 be adopted.

#### B. DELEGATION

1. Nick Marty, Anarchist Mountain Community Society

Mr. Marty will address the Board to discuss Intervener Status with BCUC on the Fortis 2017 Rate Design Application.

#### C. DELEGATION

1. James Pepper, Natural Resources Director, Penticton Indian Band

Mr. Pepper will address the Board to discuss illegal dumping on Penticton Indian Band lands.

2. Andrew Drouin, President of South Okanagan Trail Alliance and Director of Federation of Mountain Clubs of BC

Mr. Drouin will address the Board to discuss his group's work on illegal dumping.

#### D. DELEGATION

- 1. Kirk Stinchcombe, Stustainability Specialist, Econics Water
- 2. Rebecca Merserau, Sustainability Specialist, Econics Water

Mr. Stinchcombe and Ms. Merserau will address the Board to discuss Regional Water Use Regulation and Conservation Bylaw, Regional Water Conservation Strategy, and Cross Connection Control Bylaw by Econics and RDOS.

- a. Regional Wateruse Regulation and Conservation Bylaw (RWURCB) Summary For Information Only [Page 3]
- b. Regional Water Conservation Strategy Summary For Information Only [Page 9]
- c. Cross Connection Control Bylaw Summary For Information Only [Page 17]



### ADMINISTRATIVE REPORT

TO: Environment and Infrastructure Committee

**FROM:** B. Newell, Chief Administrative Officer

DATE: October 5, 2017

**RE:** Regional Water Use Regulation and Conservation Bylaw (RWURCB) Summary

#### Administrative Recommendation:

#### FOR INFORMATION ONLY

#### Purpose:

To provide a summary of the proposed consolidation and changes to the existing water system regulation and conservation bylaws as well as the Regional Water Conservation Strategy within the Regional District of Okanagan-Similkameen into a new **Regional Water Use Regulation and Conservation Bylaw (RWURCB)**.

#### Reference:

<u>Local Government's Role in Ensuring Clean Drinking Water</u> – Regional District of Okanagan-Similkameen – May 29th, 2017 (Water Audit)

Recommendation 1. The Regional District of Okanagan-Similkameen should continue moving forward with those water-related initiatives identified in its sub-regional growth strategy that are within its mandate and develop performance measures to assess its progress. These should be reported to the Board and the public on a regular basis.

Recommendation 14. The Regional District of Okanagan-Similkameen should develop a regional district-wide water conservation and demand management strategy that:

- Identifies innovative water conservation activities targeted at areas likely to bring the greatest benefits and meet projected future needs
- Takes into account drought management plans already identified
- Includes an action plan, implementation schedule and performance measures for each water system
- Aligns with updated water-related bylaws and an updated strategy to maximize bylaw compliance



#### **Business Plan Objective:**

This project falls under Key Success Driver 3: Build a Sustainable Region Goal 3.3 To Develop an environmentally sustainable region and is identified in the following: Objective 3.3.3 By completing a new Water Regulatory and Conservation Bylaw

### Background:

One of the key objectives in the sub-regional growth strategy includes development of a Regional Water Use Regulation and Conservation Bylaw (RWURCB). To begin this endeavor, the Regional District applied for and received multiple year funding through the Okanagan Basin Water Board's Water Conservation and Quality Improvement Grant Program to create new regional bylaws.

The Regional Water Conservation Strategy will promote unified water conservation throughout all of the Regional District owned and/or operated water systems. The RWURCB has been created alongside the strategy to detail a collaborative approach to water management and promote uniform standards and best practices throughout these water systems. This bylaw is intended to protect and enhance the quality of life for our residents through water conservation/efficiency and sustainable water management, integration of drought management recommendations and consistent interpretation of the regulations.

The Regional District currently owns and operates eight (8) water systems (Faulder, Naramata, Olalla, Gallagher Lake, Loose Bay, Sun Valley, Willowbrook and West Bench). Additionally, the Regional District operates one (1) water system (Sage Mesa) on a contract basis.

The bylaw and strategy are also foundational to, and integrated with, the proposed Okanagan-Similkameen Drought and Flood Management and Mitigation Plan.

In 2016, the Regional District retained Econics to update and compile both the Regional Water Use Regulation and Conservation Bylaw and the Regional Water Conservation Strategy.

#### Analysis:

At the October 5, 2017 meeting of the Environment and Infrastructure Committee, Econics will present a summary, as detailed below, to the Directors regarding the RWURCB. At the end of the presentation Econics will open the floor for questions and discussion.

#### Rationale

At present, twenty bylaws describe the terms under which the RDOS will provide water services to customers in each water system. Maintaining this existing complement of bylaws is not desirable for several reasons:



- the bylaws range in age from 1972 to 2013 and the language and terms of service in the bylaws do not reflect best practices or the RDOS' bylaw format;
- many bylaws were inherited from the irrigation districts that initially operated the water systems and do not reflect the procedures, business objectives, or capacity of the RDOS;
- the terms of water service outlined in the bylaws are highly variable across water systems, resulting in service inequities in different electoral areas;
- the administrative workload associated with adhering to and enforcing the highly variable terms of the bylaws is significant; and,
- except in the West Bench water system, the RDOS appears to have limited means to compel customers to conserve water. This greatly limits the resilience of RDOS water systems to seasonal water limitations and drought events. In turn, this may undermine sustainable service provision and/or contribute to the need for expensive expansion of water supply infrastructure.

### Approach

To produce the consolidated draft RWURCB, a compare and contrast exercise with the existing bylaws for each water system was conducted. A review of comprehensive and recently drafted water use bylaws for other British Columbia jurisdictions was also conducted (e.g., Fraser Valley and Capital Regional Districts, Districts of Kent and Summerland, City of Dawnson Creek) to facilitate a gap analysis.

When missing clauses where identified or terms of service were determined to be inconsistent across water systems, the Contractor and internal project team reviewed options and selected the approach best aligned with current or desired practices, business objectives, and the RDOS'capacity. To the extent possible, the design of water conservation stages aligned closely with the stages adopted by the Kelowna Joint Water Committee, to improve regional consistency and ease of communication to customers.

### Highlights of new features in the draft RWUCB

The draft RWUCB standardizes the terms and conditions under which water may be supplied and used for all water systems operated by the RDOS. Under existing bylaws, these terms and conditions are highly variable and many important clauses that will enable the RDOS to more prudently manage water supplies and water services are omitted. In other cases, the terms in existing bylaws are very prescriptive and limit the RDOS' ability to exercise discretion in dictating the terms of water use and service provision.



Notable features of the draft bylaw include:

- a standard process that individuals must adhere to when applying for a water service;
- provision for the RDOS to refuse to grant water service or to limit water service in the interests of maintaining public safety and service to existing customers, or to undertake repairs;
- clarification of the responsibilities of customers (e.g., repair of frozen or leaking pipes on the privatately-owned portion of the connection, installation of requisite backflow prevention or flow-control devices);
- release of liability for the RDOS, it's officers, employees, or agents for damage caused by a range of scenarios related to water service provision;
- provision for the RDOS to optionally require customers to pay for the purchase and installation of water meters;
- inclusion of staged water-use restrictions (i.e., water conservation stages) for the RDOS to enact to reduce consumption in the summer months or times of drought;
- a prohibition against wasteful use of water (defined in the draft bylaw);
- a requirement for agricultural water users to have water meters to measure water use, backflow-prevention devices to reduce the risk of introducing contaminants into public water systems, and flow-control devices to limit water use; and,
- provision for the RDOS to access private land or dwellings to enforce the terms of the bylaw (e.g., shutting off service or fixing leaks if owners are not present; inspecting private water systems; issuing tickets and notifications for non-compliance).

#### Implementation considerations:

The intent is that the draft RWURCB will replace the existing bylaws that govern terms of water use and water service provision for RDOS-owned and –operated water systems. A single, consolidated bylaw will simplify the administration of water service provision for RDOS, and streamline the integration of new water systems that come under RDOS ownership. When a new water system is acquired, new individual regulatory water service bylaws would not need to be prepared as only the new service area description (e.g., name of the electoral area) could be added as a schedule of the new Regional bylaw.



Additional implications for other RDOS bylaws and operational procedures include:

- it affords the RDOS more flexibility (through optional provisions) to levy fees, charges, and penalties related to water service provision through amendments to the Fees and Charges Bylaw;
- it reduces redundancy and overlap with the Subdivision Servicing Requirements Bylaw (and the new Works and Services Bylaw currently being drafted) by avoiding the inclusion of design considerations for water service connections, and with the Cross Connection Control bylaw (currently in draft form) by omitting design considerations for backflow prevention devices;
- it provides RDOS with an opportunity to formalize and standardize operational procedures related to water services to improve equity for customers, more prudently manage services, and address recommendations from the 2017 water audit. It is recommended that several operational procedures and associated tools be developed to support the successful enactment of the Regional bylaw, including:
  - o a procedure to guide decisions about when to escalate water conservation stages;
  - procedures to guide decisions for granting approval for use of fire hydrants, for extending irrigation periods, and for permitting the use of more than one sevice connection for each property; and,
  - a water application form to elicit the necessary information for those seeking new water service connections, and to ensure the appropriate connection size is selected.

#### Next steps:

The next steps to move the Regional bylaw forward are anticipated to be as follows:

- incorporate feedback from the Board into the draft RWURCB;
- internal review of revised draft (mid-October);
- present highlights from the draft RWURCB to the public (mid October);
- legal review of the draft bylaw (mid late November);
- draft revisions from the legal review and public feedback (late November);
- present the draft to the Regional District Board for 1<sup>st</sup> and 2<sup>nd</sup> reading (proposed date December 7); and,
- present a revised draft to the Regional District Board for 3<sup>rd</sup> reading (proposed Date January 4<sup>th</sup>).



#### **Communication Strategy:**

Public Information Meetings are scheduled as follows: Tuesday, October 17th – Naramata Water System (Econics will be in attendance) Thursday, October 19th – Sun Valley and Willow Brook Water Systems Monday, October 23rd – Olalla Water System Tuesday, October 24th – Loose Bay and Gallagher Lake Water Systems Wednesday, October 25th – Faulder Water System Thursday, October 26th – West Bench and Sage Mesa Water Systems

During these meetings a summary presentation will be given either by Econics or RDOS Staff detailing the regional consolidation and water regulation bylaw changes included in the RWURCB. These presentations will be similar to those given to the Board on October 5<sup>th</sup>, 2017.

Any changes to the key concepts after the Public Information Meetings will be detailed in a newsletter and sent out to Regional District Water Users once the RWURCB has been adopted. This news letter along with the bylaw will be posted on the RDOS website where the public can view it.

#### Implimentation Strategy:

Once the Regional bylaw has been finalized and adopted, some of the requirements anticipated of the Regional District are as follows:

- creation/updates of existing bylaws related to the new bylaw such as the Enforcement bylaws, Subdivision Servicing Requirements and the Fees and Charges Bylaws;
- creation/updates of policies and procedures related to the new bylaw;
- an education program to inform the residents of the changes from existing and new requirements; and,
- review of the 500+ existing total water system related bylaws and repeal of those required.

Implementation of all items included in the Regional Bylaw will require additional resources, including staffing, above the current capacity. In particular, additional resources in enforcement and education will be required, particularly during the summer months when watering infractions are common.

#### **Open for Question and Discussion**

Respectfully submitted:	Endorsed By:
Candace M. Pilling	Liisa Bloomfield
C. Pilling, Engineering Technologist	L. Bloomfield, Engineer

Https://Portal.Rdos.Bc.Ca/Departments/Officeofthecao/Boardreports/2017/20171005/Environment/D.A. RWURCB Summary.Docx File No: 5330.20 Page 6 of 6



### ADMINISTRATIVE REPORT

TO: Environment and Infrastructure Committee

FROM: B. Newell, Chief Administrative Officer

DATE: October 5, 2017

**RE:** Regional Water Conservation Strategy Summary

#### Administrative Recommendation:

#### FOR INFORMATION ONLY

#### Purpose:

To provide a summary of the proposed consolidation of and regional expansion of existing water conservation plans within a new **Regional Water Conservation Strategy** and provide the basis for the new Regional Water Use Regulation and Conservation Bylaw.

#### Reference:

**WATER AUDIT**: <u>Local Government's Role in Ensuring Clean Drinking Water</u> – Regional District of Okanagan-Similkameen – May 29th, 2017

Recommendation 1. The Regional District of Okanagan-Similkameen should continue moving forward with those water-related initiatives identified in its sub-regional growth strategy that are within its mandate and develop performance measures to assess its progress. These should be reported to the Board and the public on a regular basis.

- Objective 2-D provides for "Promote and enhance water conservation and sustainability".
- Recommendation 5. The Regional District of Okanagan-Similkameen should improve data collection, analysis, monitoring and reporting on its water utilities as part of a continual improvement process. This should include:
  - A performance measurement system for its water services
  - Monitoring of progress

Recommendation 12. The Regional District of Okanagan-Similkameen should engage with relevant stakeholders and other small water systems in the region to:

- Understand regional risks related to source water
- Improve regional conservation strategies, drought and climate change responses



Recommendation 14. The Regional District of Okanagan-Similkameen should develop a regional district-wide water conservation and demand management strategy that:

- Implements water accounting or similar analysis to determine the operational efficiency of its water systems
- Identifies innovative water conservation activities targeted at areas likely to bring the greatest benefits and meet projected future needs
- Takes into account drought management plans already identified
- Includes an action plan, implementation schedule and performance measures for each water system
- Aligns with updated water-related bylaws and an updated strategy to maximize bylaw compliance

Recommendation 15. The Regional District of Okanagan-Similkameen should consider implementing a structured and results-based approach to water accounting to manage drinking water consumption and losses.

Recommendation 23. The Regional District of Okanagan-Similkameen should build on its communications and public information foundation by ensuring its communications tools are fully utilized and that drinking water-related information is consolidated, complete and up-to-date.

### **Business Plan Objective:**

This project falls under Key Success Driver 3: Build a Sustainable Region Goal 3.3 To Develop an environmentally sustainable region and is identified in the following: Objective 3.3.3 By completing a new Water Regulatory and Conservation Bylaw

### Background:

The Regional Water Conservation Strategy will promote unified water conservation through out all of the Regional District owned and/or operated water systems. The strategy will contain the nonenforceble recommendations, priorites, and actions. The proposed Regional Water Use Regulation and Conservation Bylaw will contain the management and enforceable components of the regulation and conservation practices. Together these documents will improve the resiliency of the water systems owned and/or operated by the Regional District and will protect and enhance the quality of life for our residents through water conservation/efficiency and sustainable water management, integration of drought management recommendations and consistent interpretation of the regulations.

The Regional Water Conservation Strategy will be available for guidance or reference for other water systems, not operated by the Regional District, that do not have their own conservation plans. The strategy can be used as an example, tying the entire valley together, on how to ensure water sustainability resulting in a drinkable, swimmable and fishable water source.



The Water Conservation strategy has become a requirement to receive the capital infrastructure grants. Currently, the projects funded through the Clean Water and Wastewater Fund require the submission of a water conservation plan/strategy prior to 75% payout of the grant funds. These projects include the Naramata water system upgrade, Olalla water system upgrade, Okanagan Falls Sewer communications, Sun Valley SCADA upgrade and Willowbrook SCADA upgrade.

The Regional District currently owns and operates eight (8) water systems (Faulder, Naramata, Olalla, Gallagher Lake, Loose Bay, Sun Valley, Willowbrook and West Bench) and operates one (1) additional water system (Sage Mesa).

In 2016 the Regional District retained Econics to prepare the Regional Water Conservation Strategy and the Regional Water Use Regulation and Conservation Bylaw.

#### Analysis:

On October 5, 2017 Econics will present a summary, as detailed below, to the Regional District Board regarding the Regional Water Conservation Strategy. At the end of the presentation Econics will open the floor for questions and discussion.

#### Approach

The draft Regional Water Conservation Strategy was developed using the following steps:

- an inventory of RDOS' existing activities related to water conservation was compiled;
- existing water conservation activities were evaluated using Econics' proprietary tool that enables over 165 different activities to be evaluated according to varying criteria such as cost effectiveness and ease of implementation;
- where available, water production data for each water system was analyzed to better understand water use trends and identify opportunities for more efficient use; and,
- a series of recommended conservation practices (both new and enhanced activities) was developed by drawing on information from the following sources:
  - o best practices from other jurisdictions;
  - o ratings from Econics' conservation measures and assessment tool;
  - advice from RDOS staff with respect to internal capacity and characteristics of water users;
  - o recommendations from the 2017 water audit; and,



 the content of the Naramata Water Conservation Plan (2010); the Regional District of Okanagan Similkameen Drought Management Plan for Naramata, Ollala, and Faulder Water Systems (2006); the Water Conservation Plan for the Faulder System (2016); and the West Bench Water System Water Conservation Strategy (2016), to ensure alignment.

### **Summary of Outcomes**

The review of existing RDOS water conservation activities found that most are education based (e.g., public presentations, demonstration rain garden, conservation tips in brochures or online), or incentive based (e.g., rain barrel and compost give-aways). Many existing activities were initially developed through grant funding, and are highly dependent on the availability and initiative of the part-time Public Works Project Coordinator.

The draft Regional Water Conservation Strategy recommends continuing and enhancing many of these existing activities in addition to identifing new initiatives likely to increase conservation across all or most water systems owned and/or operated by RDOS. These conservation measures are grouped into six themes:

- Theme #1: Implement a Long-term Metering Strategy;
- Theme #2: Enhance Non-revenue Water Management;
- Theme #3: Demonstrate Leadership in Water Efficiency;
- Theme #4: Manage Outdoor Residential Water Use;
- Theme #5: Ensure Efficient Agricultural Water Use; and,
- Theme #6: Enhance Water Conservation Education & Outreach.

Two to four specific measures are identified under each theme (see Appendix 1 for a summary table of themes and measures), along with a rationale and implementation considerations. For each of the 18 conservation measures recommended, anticipated outcomes along with indicators and metrics to evaluate effectiveness, are identified. The draft strategy document will include recommendations for an implementation schedule for all 18 measures.

In addition to the recommended conservation measures, the stategy includes a section that outlines recommendations to improve data collection related to water production and use in all water systems. Additional collected data will allow the RDOS to monitor changes in water use over time, and thus evaluate the effectiveness of conservation measures. This will allow the RDOS to prudently plan for future water service provision and ensure existing supplies and infrastructure are sufficient for anticipated growth in service populations and/or water use behaviour. This section addresses recommendations 5, 14, and 15 in the performance audit of RDOS water services recently conducted by the Auditor General for Local Government in British Columbia.



#### Implementation Considerations

Implementation will require commitment from staff across all departments at the RDOS, as well as from residents, businesses, and agricultural users. For a successful implementation, the Regional Water Use Regulation and Conservation Bylaw will be completed to include all the regulatory and enforcement considerations. It is becoming standard practice for local governments to allocate a set annual budget for the implementation of water conservation programs. This provides consistency for the program and guidance on the types of conservation measures that are practicable within allocated budget and timelines.

The RDOS currently does not allocate a budget for water conservation programming, so effort was taken to incorporate scalability into the recommended measures, and flexibility into the proposed schedule. Nonetheless, it is likely that meaningful progress on the measures identified or on water conservation can only be achieved with additional resourcing. Anticipated resource needs that are associated with successful implementation of the strategy, all of which are scalable, include:

- additional capital investment to expand the coverage of metering to additional water users and/or water systems to better understand and measure water use, and to increase incentives for water conservation through volume-based billing;
- funding for the purchase of more efficient water fixtures in RDOS-owed facilities;
- design and printing of a core suite of communication materials featuring the *Make Water Work!* brand to promote water conservation;
- updates to the water-related pages on the RDOS website and the potential addition of a platform to communicate water conservation stages in effect in different water systems;
- additional staff capacity and/or technology to increase monitoring and recording of water production data;
- additional staff capacity to undertake facility water-use audits and a water leakage control program to reduce lost water;
- additional staff capacity to enhance education- and incentive-based activities that encourage water conservation among residential users; and,
- additional staff capacity to conduct outreach to agricultural water users to support transition to meter use and compliance with the forthcoming Regional Water Use Regulation and Conservation Bylaw, as well as increase use of best practices in agricultural water use.



#### Next steps:

The next steps to complete the Regional Conservation Strategy are anticipated as follows:

- incorporate feedback from the Regional District Board into the draft strategy document;
- internal review of revised draft (mid-October);
- present highlights from the draft strategy along with the new proposed draft bylaw to the public (mid October);
- review the draft bylaw with the conservation strategy to ensure synergies between the two documents (mid – late November);
- complete revisions from the review and public feedback (late November);
- present the draft Regional Conservation Strategy to the Regional District Board; and,
- present the final document to the Regional District Board for endorsement.

#### Communication Strategy:

Public Information Meetings are scheduled as follows: Tuesday, October 17th – Naramata Water System (Econics) Thursday, October 19th – Sun Valley and Willow Brook Water Systems Monday, October 23rd – Olalla Water System Tuesday, October 24th – Loose Bay and Gallagher Lake Water Systems Wednesday, October 25th – Faulder Water System Thursday, October 26th – West Bench and Sage Mesa Water Systems

During these meetings a summary presentation will be given either by Econics or RDOS Staff detailing the consolidation of and regional expansion of existing water conservation plans within the Regional Water Conservation Strategy. These presentations will be similar to those given to the Board on October 5<sup>th</sup>, 2017.

Any changes to the key concepts after the Public Information Meetings will be detailed in a newsletter and sent out to Regional District Water Users once the Regional Water Conservation Strategy has been approved. This newsletter, along with the strategy will be posted on the RDOS website where the public can view it.

#### Implimentation Strategy:

Once the Regional Water Conservation Strategy has been finalized, some of the anticipated requirements include:

• Creation and/or updates of policies and procedures related to the new strategy; and,



• an education program to inform the residents on the new requirements.

Implementation of all items included in the Regional Water Conservation Strategy will require additional resources, including staffing, above the current capacity. The extra resources can be introduced on a gradual basis, with an increase in funding each year to expand the scope of work in the implementation.

#### **Open for Question and Discussion**

Respectfully submitted:

**Endorsed By:** 

Candace M. Pilling

Liisa Bloomfield

C. Pilling, Engineering Technologist

L. Bloomfield, Engineer



Appendix 1: Proposed Water Conservation Measures from the Draft Regional Water Conservation Strategy

Theme	Conservation Measure	Status
	Enable metering in all water systems for all customers through regulation	Underway
	Require installation of meters and/or meter boxes at all new developments	New
	Prioritize additional metering in areas that will mostly likely result in reduced customer demand and/or system losses	New
	Transition metered users to volume-based pricing as soon as practicable	Planned
	Conduct utility water audits on all major water systems	New
	Develop and implement a system loss control program	New
	Continue and expand the customer leak notification program	Continue
	Efficient technology in Regional District facilities	Enhance
	Best management practices in RDOS-managed landscapes	Enhance
	Update and standardize outdoor watering regulations	Enhance
	Prohibit wasteful usage of water	New
	Provide incentives for landscaping practices that reduce water use	New
	Educate residents on non-consumptive fire-prevention methods	New
	Prioritize metering and volume-based billing for commercial producing irrigation accounts	Enhance
	Work with OBWB on educational material for agricultural users	New
	Continue to promote best practices in farm irrigation	Enhance
	Continue to promote the <i>Make Water Work!</i> campaign in partnership with OBWB and other regional agencies	Enhance
	Continue and enhance education and awareness efforts targeting residential, commercial, and agricultural users	Enhance



### ADMINISTRATIVE REPORT

TO: Environment and Infrastructure Committee

FROM: B. Newell, Chief Administrative Officer

DATE: October 5, 2017

**RE:** Cross Connection Control Bylaw Summary

#### Administrative Recommendation:

#### FOR INFORMATION ONLY

#### Purpose:

To provide a summary of the proposed Regional District of Okanagan-Similkameen (RDOS) Cross Connection Control Bylaw.

#### Reference:

**WATER AUDIT** <u>Local Government's Role in Ensuring Clean Drinking Water</u> – Regional District of Okanagan-Similkameen – May 29th, 2017

Recommendation 21. The Regional District of Okanagan-Similkameen should implement a formal cross connection control program and evaluate it as necessary to prevent drinking water contamination.

To meet the 2017 condition on the operational permit for the Naramata Water System:

- Develop a Cross-Connection Control Program-March 2018.

#### **Business Plan Objective:**

The Cross Connection Control Bylaw was not a specific objective listed in the Corporate Business Plan for 2017, however it is detailed in the Public Works Engineering Services business plan to meet a requirement in the Operating Certificate of the RDOS water systems.

The Bylaw is being completed in conjunction with the Regional Water Use Regulation and Conservation Bylaw and the Regional Water Conservation Strategy to ensure synergy between all documents.



### Background:

The Regional District currently lacks a Cross Connection Control (CCC) Bylaw and Program, however, within some of the current water regulatory bylaws, there are requirements for customers to have backflow prevention devices installed.

A CCC Bylaw and Program will reduce water contamination risks in water infrastructure where a link between our drinking water systems and non-potable water exists. Loss or reduction of pressure in a water main can cause backflow (back-siphonage) into the distribution system from a potentially non-potable source resulting in a contaminated system. The Regional District works to ensure that water pressure is maintained to minimize cross contamination and reliably meet user demands.

Of the three recently audited water systems (Naramata, Olalla and West Bench) all had some locations that consistently experienced low pressure—for example, an area in Faulder near the reservoir and in the uppermost pressure zone of Naramata. Currently staff adjust pressure reduction valves as necessary to ensure sufficient pressure to supply customers and prevent backflow.

#### Analysis:

At the October 5, 2017 meeting of the Environment and Infrastructure Committee, RDOS Staff will present a summary, as detailed below, to the Directors regarding the CCC Bylaw. At the end of the presentation RDOS Staff will open the floor for questions and discussion.

#### What is a cross connection?

A cross connection is a temporary or permanent link between a potable (drinking) water system and any source containing non-potable water or other substances from which backflow may occur.

Examples include the piping between a public water system, or a resident's water system and a heating or cooling system, fire system or irrigation system.

#### What is a cross connection control device?

A cross connection control device is a mechanical device that stops the backflow of water into public drinking water. The main testable types of cross connection control devices are:

- · reduced-pressure principle assembly,
- pressure vacuum breaker assembly,
- · double-check valve assembly, and;
- registered Air Gaps.



Examples of secondary types of devices are the hose connection vacuum breakers, atmospheric vacuum breakers and residential dual check valves.

#### Approach:

Regional District Staff are recommending that only premise isolation will be the required level of CCC protection. Properties will be required to have a backflow preventer on the main water service to their property and all other cross connections are the responsibility of the property owner to rectify. The RDOS water systems will be protected from cross contamination by water flowing back from a resident's private property.

All backflow preventors must be inspected and tested annually, at the customer's expense, to ensure it continues to meet or exceed the minimum standards. Inspection and testing must be completed by a certified Backflow Assembly Tester and the resulting test report is supplied to the RDOS.

For commercial and agricultural irrigation use, the annual inspection and testing report for the backflow prevention devices will be required by the RDOS prior to irrigation turn on. An approved Reduced Pressure Backflow Assembly will be required whenever fertilizers, chemicals or any other substance detrimental to health are introduced to a commercial or agricultrural irrigation system.

All temporary use of fire hydrant permits will require the use of an Approved Backflow Prevention Assembly.

In the case of potential or existing cross connection conditions, the property owner will be provided written notification requesting correction of the cross connection at the owner's expense within a specified time. It is proposed that if the potential or existing cross connection is not rectified within the allotted time frame, the RDOS may shut off the water supply to the property and/or install an approved backflow prevention assembly at the service connection with all costs being charged to the property owner. The water would be turned back on after all the requirements were met with full documentation to the RDOS as well as all fees, including the installation of a device, decontamination of the water system and turn on fees.

The CCC Bylaw will include the ability to apply fines to any person who disobeys or fails to comply with the Bylaw.

#### Next steps:

The next steps to move the CCC Bylaw forward are anticipated to be as follows:

- incorporate feedback from the Regional District Board into the draft CCC Bylaw;
- internal review of revised draft (mid-October);
- present highlights from the draft CCC Bylaw to the public (mid October);



- legal review of the draft bylaw (mid late November);
- draft revisions from the legal review and public feedback (late November);
- present the draft to the Regional District Board for 1<sup>st</sup> and 2<sup>nd</sup> reading (proposed date December 7<sup>th</sup> in conjunction with the Regional Water Regulatory and Conservation Bylaw); and,
- present a revised draft to the Regional District Board for 3<sup>rd</sup> reading (proposed January 4<sup>th</sup>).

### Communication Strategy:

Public Information Meetings are scheduled as follows: Tuesday, October 17th – Naramata Water System (Econics will be in attendance) Thursday, October 19th – Sun Valley and Willow Brook Water Systems Monday, October 23rd – Olalla Water System Tuesday, October 24th – Loose Bay and Gallagher Lake Water Systems Wednesday, October 25th – Faulder Water System Thursday, October 26th – West Bench and Sage Mesa Water Systems

During these meetings a summary presentation will be given by RDOS Staff detailing the proposed CCC Bylaw. These presentations will be similar to those given to the Board on October 5<sup>th</sup>, 2017.

Any changes to the key concepts after the Public Information Meetings will be detailed in a newsletter and sent out to Regional District Water Users once the CCC Bylaw has been adopted. This news letter along with the bylaw will be posted on the RDOS website where the public can view it.

#### Implimentation Strategy:

Once the CCC Bylaw has been finalized and adopted some of the requirements anticipated of the Regional District are as follows:

- creation of a CCC Program to oversee guidelines for controlling cross connections and ensuring compliance so the RDOS' drinking water supplies are protected;
- update of the current Enforcement Bylaws to include CCC;
- creation of policies and procedures related to the new bylaw; and,
- create and execute an education program to inform the residents of the new CCC requirements.

Implementation of all items included in the CCC Bylaw will require additional resources, including staffing, above the current capacity. In particular, additional resources in enforcement and education will be required, particularly during the spring months prior to irrigation turn on.



Open for Question and Discussion

Respectfully submitted:


Candace M. Pilling

C. Pilling, Engineering Technologist

Endorsed By:

Liisa Bloomfield

L. Bloomfield, Engineer



**REGIONAL DISTRICT OF OKANAGAN-SIMILKAMEEN** 

Community Services Committee Thursday, October 05, 2017 12:00 p.m.

# **REGULAR AGENDA**

#### A. APPROVAL OF AGENDA RECOMMENDATION 1

THAT the Agenda for the Community Services Committee Meeting of September 21, 2017 be adopted.

### **B.** COMMUNITY HERITAGE REGISTER – SEE YA LATER RANCH BARN [Page 23]

- 1. Statement of Significance [Page 24]
- 2. Supporting Documentation [Page 26]

To provide as information on the heritage value of See Ya Later Ranch Barn, for future nomination to the RDOS Community Heritage Register.

**RECOMMENDATION 2** (Unweighted Corporate Vote – Simple Majority) THAT the Committee recommend the Board support the nomination of See Ya Later Ranch Barn for inclusion on the RDOS Community Heritage Register.

C. ADJOURNMENT



#### **ADMINISTRATIVE REPORT**

TO: Community Services Committee

FROM: B. Newell, Chief Administrative Officer

DATE: October 5, 2017

RE: Community Heritage Register – See Ya Later Ranch Barn

#### Administrative Recommendation:

THAT the Committee recommend the Board support the nomination of See Ya Later Ranch Barn for inclusion on the RDOS Community Heritage Register.

#### Purpose:

To provide as information on the heritage value of See Ya Later Ranch Barn, for future nomination to the RDOS Community Heritage Register.

#### Reference:

- Statement of Significance for See Ya Later Ranch Barn
- Supporting Documentation

Business Plan Objective: KSD #3 Goal 3.1: To Develop a Socially Sustainable Community

#### Overview:

As part of the RDOS Heritage Strategic Plan that was completed in 2015, the Regional Heritage Program is focused on increasing recognition and awareness of heritage sites and supporting community groups in their ongoing heritage conservation activities.


As part of the nomination process, staff are holding heritage workshops in which community members identify potential heritage sites while articulating their heritage value. Once a statement of significance is complete with supporting documentation, the nomination is then forwarded for Board consideration on whether to include the site within the RDOS Community Heritage Register.

As an outcome of a heritage workshop held at the Grist Mill in April of 2017, See Ya Later Ranch Barn was selected for nomination to the Community Heritage Register. Aesthetic and social heritage values have been associated with the site, as outlined in the attached Statement of Significance.

#### Respectfully submitted:

#### Candice Gartner

C. Gartner, Rural Projects Coordinator



# STATEMENT OF SIGNIFICANCE See Ya Later Ranch Barn

#### DESCRIPTION OF HISTORIC PLACE

The See Ya Later Ranch barn, located at 2563 Green Lake Road, Okanagan Falls, was built built c1932 for Hugh Fraser as part of general farming operations on what was, essentially, a mixed farming site that included cattle, horses and other livestock, and a small orchard. Beginning in the early 1960s, that farming complex began to include commercial scale grape growing and later, wine making. While the barn was a valuable farm asset, there is some indication that Fraser also had the barn built to help provide work for local neighbours in the early years of the Great Depression. Part of the site's photographic record indicates that there was, in fact, a barn on this site as early as 1918.

While the ranchland was originally purchased from Sam and George Hawthorne in 1921, Major Hugh Fraser had the longest tenure on the See Ya Later Ranch. Over those decades and until his death in 1970, Fraser enlivened the social setting in the south Okanagan through his involvement in and/or support of the Penticton Museum, the SPCA, golf, the Red Cross, and other community groups. In addition, the ranch itself was seen locally as a social hub where Fraser hosted gatherings, visiting dignitaries, and royalty – including King George VI and his entourage in 1939. Other visitors included Lord and Lady Bessborough and the Earl and Countess of Stafford.

The building itself, measuring roughly 7.3m X 17.7m, is oriented squarely north/south, and is a valuable example of a vernacular barn commonly found across many pioneer farming settings. Over its years of use, the building appears to have changed little. Outwardly, it retains the two shed dormer windows built into the lower pitch of the east-facing roof. Interestingly, there are eight windows on the west wall of the barn and only seven windows on the darker east (upslope) wall. The two cupola vents on the apex of the roofline also remain intact. Internally, both the main floor and the upper full loft are open, though the main floor does have eight posts supporting the loft's joist system. A number of these posts have been moved or altered over the years to accommodate the changing needs of the ranch or winery operations.



#### CHARACTER-DEFINING ELEMENTS

- Iconic gambrel roof life;
- Vernacular two story barn building;
- Situated within original farmstead;
- Original hay-moving equipment on-site;
- Many original building features, including windows, sliding access doors, and millwork;
- Association of site with prominent pioneer family of Major Hugh Fraser;

- Retains association with ranch's farm house located to the east

#### HERITAGE VALUES

The See Ya Later Ranch Barn holds aethetic value for the unique architectural features, characteristic of many pioneer farm structures of its time. Much of the building remains in its original form, having undergone limited renovations. The barn also is reminscent of social values of the previous owner, Hugh Fraser, his contributions to the community groups, and the ranch being a hub of social activity.

#### SUPPORTING DOCUMENTATION

- 1. History of Major Hugh Fraser and See Ya Later Ranch
- 2. 1914, Attestation Paper of Hugh Fraser
- 3. No date: Major Hugh Fraser Back From Overseas: Treated Well
- in Two German Camps, Poorly in Others.

4. No date, Was 23 Months in German Camps: Captain H.M. Fraser Repatriated; Now in Holland

5. 1918, Personal note written by King George V to Major Hugh Fraser.

6. Year Unknown Story of Okanagan Falls: Horse and Cattle Brands in the Okanagan Falls District

7. Marriage Invitation of Lillian Phyllis Williams and Mr. Hugh Neil Fraser

8. Photo of King George VI and Queen Elizabeth, (and possibly) Lord and Lady Bessborough served as Governor General of Canada 1931-1935.

9. 1940, January 25. J.B.Fraser Leaves Estate \$2,935,869 the Ottawa Journal.


10. 1940, January 27. Even Legacy of \$1,361,000 No Inducement to Marry. Boston Herald, Boston, Massachusetts.

11. 1961, April 17. Grower's Agreement between Andre's Wines Ltd. and A.K.W. Fraser, Okanagan Falls, B.C.

12. 1970, October 14. Maj.Hugh Fraser Rites On Friday. Source Unkown, Vol. LIX. - No. 239.

13. 1995, Winery License, Le Comte Estate Winery Ltd. Ministry of Attorney General, Province of British Columbia.





# History of Major Hugh Fraser and See Ya Later Ranch

Oct 30, 1885	Hugh Fraser born in Montreal Estherwas IP Fraser, Matherwas Postrice Curren	
000 30, 1883	Hugh Fraser born in Montreal. Father was JB Fraser. Mother was Beatrice Curran.	
1901	Hugh attended Ashbury College, located in the Rockcliffe area of Ottawa.	
1911	Hugh was a bookkeeper in a lumber office in Ottawa.	
Sept 23, 1914	Clerk for Toronto General Truck Company. Hugh's grandfather was the founder. Member of the Governor General's Foot Guard when enlisted at Valcartier. Departed for England as a Lieutenant.	
1915	While in France, Hugh was promoted to Captain under Brigadier General Victor Williams.	
June 2, 2916	At Sanctuary Wood, was captured by a surprise attack.	
1916 to 1918	Was in 4 POW camps – Crefeld, Gutersloh, Shwarmsted, and Holzminden.	
May, 1918	Captain Fraser was moved to Holland under the Hague Agreement. The Swiss Red Cross organized a prisoner exchange. He was released shortly before armistice November 11, 1918.	
Nov 18, 1918	Captain Fraser was repatriated. Returned to England where he was promoted to Major. Received a letter from King George thanking him for his service.	
Jan 25, 1919	Returned home from Liverpool. Arrived in Ottawa on Jan 28, 1919.	
1919	Major Fraser received an invitation from C.C. (Carroll) Aikins to attend a production in Penticton of Oliphant Down's Maker of Dreams". Proceeds went to the Red Cross.	
Oct, 1919	Visited Flanagan – Penticton.	
May, 1920	Visited Darcy Latimer – Penticton.	
Jan 14 to Mar 29, 1921	Major Fraser visited Liverpool, England. When he returned it was to Ottawa.	
1921	Purchased the property from Sam and George Hawthorne.	
June 1, 2921	Hugh's residence was Okanagan Falls, BC. Occupation was fruit farmer/rancher.	
Sept 27, 1922	Travelled to Ottawa.	
Oct 14, 1922	Major Fraser wed Lillian Phyllis Williams, daughter of General Victor Williams in a full	

military wedding.

۰ ۴۰

- Oct 18, 1922 Honeymoon Niagara Falls.
- Oct 21, 1922 The couple travelled to Londonderry, Ireland.
- Dec 13, 1922 Travelled to Edinburgh, Scotland, Paris, the French Riviera, and the Italian Riviera.
- Jan 26, 1923 The couple arrived in Saint John, New Brunswick. Destination was home to Penticton.
- 1923 Earl & Countess of Stafford, and Ladies Elizabeth & Mary stayed at the ranch.
- Feb 21, 1924 Phyllis departed for a holiday to Sherwood Hall, England, and returned to Toronto (the address of her father).
- July 23, 1925 Phyllis departed from Montreal and arrived in England.
- Dec 11, 1926 Phyllis returned from Liverpool to Toronto.
- Dec 15, 1926 Hugh travelled to Liverpool.
- Feb 24, 1927 Major Fraser returned to Okanagan Falls a single man.
- July 28, 1927 Phyllis marries Perry Clarence Fauquier Arnoldi. He was a member of the Royal Dragoons under General Victor Williams.

At some point, Phyllis, along with her two sons, travelled to England. They returned Sept 3, 1938. Phyllis divorced Arnoldi in 1938.

- 1930 Summerland. Hugh established 60 bee apiaries at Summerland Experimental Station.
- Apr 14, 1930 Arthur Worth, aged 14 arrives at Halifax. Destination was Dominion Experimental Farm in Agassiz-Harrison (one of 5 farming stations in Canada) to demonstrate innovative farming methods.
- 1932 Lord & Lady Bessborough visited Major Fraser.
- Aug 4, 1933After his mother's death, Hugh received \$12,188.00 plus jewelry worth \$3,590.00.Dedicated two stained glass windows and the organ to the United Church in OK Falls, in<br/>memory of his mother.
- Oct, 1935 Arthur Kenneth Worth's name is changed from Worth to Fraser.
- 1935 to 1940 Arthur (Bill) is farm manager in OK Falls.
- 1939 King George VI and Queen Elizabeth visited the Ranch.
- 1940 Major Fraser's father passes away. Provision in the will indicates that Hugh must marry in order to inherit \$1.3 million.

1949	Bill travelled to California (UC Davis) and to Summerland Experimental Station to gather information on grape growers.
1961	AKW Fraser plants grapes at SYL.
1 <del>9</del> 61	Agreement with Andres Wines.
1970	Major Hugh Fraser died at the age of 85 in Penticton.
1972	AKW Fraser lived in West Vancouver. SYL Vineyards were managed by George Wilson Tubbs.
1974	SYL Vineyards have new owners – Al and Lee Florko.
1978	Wine award (silver) for "Chelois" – 1975 vintage at the International Wine & Spirit Competition in Bristol, England.
1983	Albert & Dixie Lecomte purchase SYL Vineyards.
1986	Production is on-site.
1995	Renamed Hawthorne Mountain Vineyard under Harry McWatters. Replanting takes place with vitis vinifera.

gt.

T.	
ATTESTATION PAPER.	
CANADIAN OVER-SEAS EXPEDITIONARY FORCE.	L T
QUESTIONS TO BE PUT BEFORE ATTESTATION.	t
1. What is your name?	
2. In what Town. Township or Parish, and in untreal Que	
3. What is the name of your next-of-kin?	
4. What is the address of your next-ol-kin?	fue as
5. What is the date of your birth ?	and a
0. What is your Trade or Calling?	,
7. Are you married ?	
8. Are you willing to be viccinated or re-	S
9. Do you now belong to the Active Militia?	6
10. Have you ever served in any Milliary Foros?.	· ·
11. Do you understand the nature and terms of your ongagement?	í.
12. Are you willing to be attended to serve in the)	~
CANADIAN OVER SEAR EXPEDITIONARY FORCE?	i
Signature of Man).	
(Signature of Witness).	~
I, which is the above questions are true, and that I am willing to folfil the engagements by me now made, and I hereby engage and agree to serve in the Canadian Over-Seas Expeditionary Force, and to be attached to any arm of the service therein, for the term of one year, or during the war now existing between Great Britain and Germany should that war last longer than one year, and for six months after the termination of that war provided His Majosty should so long require my services, or until legally discharged.	
Date SURA 23 1814 Toward (Signature of Witness)	
ATH, TO BE TAKEN BY MAN ON ATTESTATION. I	
Date SIA 23 1914. A Constant (Signature of Witness)	
2.4.1.2.6.0.0.0.0.0.0.0.0.0.0.0.0.0.0.0.0.0.0	
CERTIFICATE OF MAGISTRATE. The Recruit above manied was cautioned by me that If he made any false answer to any of the above questions he would be liable to be punished as provided in the Army Act. The above questions were then read to the Recruit in my presence. I have taken our that he understands each question, and that his answer to each question has been duly entered as replied to, and the said Gorphit has made and signed the declaration and taken the onth tefore me, at	
(Signators of Justico)	
I certify that the above is a true copy of the Attestation of the above named Recruit.	

.

.

100 M.-844. H.Q. IITEEII

.

÷

# MAJUR HUGH FRASER BACK FROM OVERSEAS

J

# Treated Well in Two German Camps, Poorly in Others,

Major Hugh Flaser, son of M and Mrs. J. B. Fraser, 30 Cooperstreet, arrived home Tuesday night, having been overseas since the first Canadian confingent landed in England.

Major Fraser has an interesting war record. He want to Prance in 1915 with the Second Battallon, and, after a lot of service with that unit was premoted to a stall position with the Sth Brigade. While in the Font the transfer at Saudhar; Wood, on June 2, 1916, Captain Franer Was made a prisoper, the oconsion being the heavy German surprise attack on that position. Two years of imprisonment in Germany followed. Captain Fraser-who was mudu a Major utior alla recura Dingland—was confined by turns in tour different German camps: Guterstoh, Creffold, Schunnwete- and Holzminden. In the first two named In the last two it was extremely bad. everything possible being done to make his life unpleasant. ali in a banda iya Major Frager was released under tiller diffie diffilition provide for the exchange of prisoners hold longer than eighteen months and enched Holland in Mur.

KINCHAN PAL 1918. The Lucan & I wish Jon God - speed, a safe return to the happiness & joy of home life with an early restaration to health. A grateful Mather Country thanks you for faithful services. George R. J.

Val Haynes 69 brand is probably the oldest registered brand in the Okanagan. Tweddle's 22 and the Richter 2 brand for cattle and for horses are well known old brands in the southern interior.

### LIST OF REGISTERED BRANDS AT OKANAGAN FALLS

		In ordinionia inco
Rancher	Brand	Location on Animal
R. B. Bassett	Jr.	Left hip of cattle
J. R. Christie	ŝ	Right hip of cattle, right shoulder of horses
V. Fetterly	10	Right ribs of cattle
H. N. Fraser	HE	Right ribs of cattle
	W/S	Right hip of horses
G. Hawthorne	GH	Right hip of cattle
D. McLean	DC	Left hip cattle, left hip horses
D. McLean	下人	Right hip cattle
G. A. McLean	-00	Left shoulder cattle, left shoulder horses
W. McLean	M	Left ribs of cattle, left shoulder horses
G. E. Parham	VL	Left shoulder cattle
F. Phelps	₽	Left hip cattle, left shoulder horses
Mrs. J. Shuttleworth	5	Left hip horses
	55	Left rib cattle
W. Sinclair	Dis	Right hip cattle
J. M. Thomas	S TO	Right hip cattle, left hip horses
W. M. Thomas		Left shoulder cattle
H. Wolstenholme	<b>A</b>	Right ribs cattle (R. Wolstenholme left hip cattle)
	94	Righ hip horses
(Brands and location	of brand	on mimal checked with B.C. Horno

(Brands and location of brand on animal checked with B.C. Horse and Cattle Brands 1948. Thos. Moore, recorder of brands).

るうなななないないないないない

44

King George VI Queen Elizabeth ž Possibly Lord & Lady Bessborough served as Governor General of canada 1431-1935



# J. B. Fraser Leaves Estate \$2,935,869

The will of John Burns Frazer, who died on November 2, was filed today in the Surrogate Court for probate. The will disposes of an estate valued at K2.933,869.18. This is composed of holdings of storks, bonds, real estate and timber limits.

Included in these holdings are large blocks of bonds of the Dominion of Canada, Nova Scotla Sterl and Coal Company, Limited, Province of Onlario. Canadian National Bailwayr Chenpany, Mac-Larent Quebec Power Company and Province of Quebec. Mr. Fraser was a large shareholder in Jan Bank of Nova Scotla, having at the date of his deally 843 shares

#### To Charities.

Legacies of \$300 each were left to the Home for Errordless Women, the Minison Fund of the Church of England in the Diocese of Otlawa, the Protestant Home for the Aged and the Protestant Orphanal Home.

A large number of relatives, and old and present employes, were remembered with legacies and the residue of the estate is digided equally among his two sens, Major Hugh N. Fraser, of Okanagan Falls, B.C., Lleut. Colmel John D. Fraser, of Ottawa, and his daughter, Mrs. Isobel Bulmer, of Florida, and her children. The executors of the will are his two sous. Hill, Hill and Hill are solicitors for the estate.

#### To Employer and Friends.

Bequests to employes were to Aifterd Allern, Chaik River, David Dytor, chauffeur; Robert Wilson, \$1.500 each; Christins Caldwell, formess worse, \$2,000; Klizabeth Heistry servant, \$2,000; Annie Maule, servant, \$2,000; Annie Baron servant, \$1,000.

Bistor estimati, 41,500. Mit. Frazer also left legacies to many friends, including Beatrice Dunlop, of Lie Angeles, who reressed interest from a stuit fund of \$10,000 on the death of a sister of \$17,000 on the death of a sister of \$18,000 on the death of a sister of \$18,000 on the death of a sister Sister, all of Ottawa, Caroline Chamberiain, Los Angeles, \$500 each, Mrs. Clifton B. Gates, Virginia, \$1,000.

Before dividing the residue among his iwn sons and daughter Mr. Fraser left bequests to a number of relatives including Jessie Daw, satter, Hamilton, Ont, income from \$60,000 for life; Caro F. Fee, sister, Los Angeles, income from \$30,000 for life; Mary Anrep. rousin, Almonie, \$3,000; Loretti Ceccia Fraser, daughter, in-iaw, Rockcliffe, \$10,000; Joan Fraser, granddaughter, \$3,000; Beattice, Fraser, aughter, \$2,000; Mr. Charlotte F. Armstrong, miese, Victoris, \$5,000; Vera Daw, wile of nephew, Hamliton, income from \$10,000.

Provision is also made in the will that the income from their shares of the residue, provided for the two sons and daughter, will go

Balks at Marrying, Even for \$1,500,000 OKANAGAN FALLS, B. C. Jan.

26 (Canadian Press)—Maj. Hugh N. Fraser, rancher, prefers being single to marrying to collect \$1,-500,000.

He said today his father, John Burns Fraser, a former president of the Bank of Nova Scotia, left half his \$3,000,000 estate to him, in trust until he married. Fraser said he "will try and not marry." He will receive the income any way.

Source: Date: Saturday, January 27, 1940 Paper: Boston Herald (Boston, Massachusetts)

#### Even Legacy of \$1,361,000 No Inducement To Marry By United Press tune of his father, John Fraser of OKANAGAN FALLS, B. C., Ottawa, on conditions that he get . Feb. 1 — Not even the promise of married, said: a \$1,361,000 inheritance will tempt "I will try and not marry in Major Hugh N. Fraser into matrispite of the will. mony, he said here. John Fraser's will stipulated that Major Fraser must marry be-The World War veteran and fore he gets his share of the forrancher, on being advised he was tune, or it will be held in trust and willed half of the \$2;722,000 for-'he will receive the interest only.



#### ANDRE'S WINES LTD.

BOX 640, PORT MOODY, BRITISH COLUMBIA

# Crower's Agreement

Chiz Agreement made this SEVENTEENTH day of APRIL A.D. 1961

BETWEEN:

ANDRE'S WINES LTD. a company duly incorporated under the laws of the Province of British Columbia and having its registered office at 916/475 Howe Street, Vancouver, British Columbia

(hereinafter called the "PURCHASER")

OF THE FIRST PART

AND:

1

#### A.K.W. FRASER

#### OKANAGAN FALLS B.C.

(hereinafter called the "VENDOR")

OF THE SECOND PART.

#### WHEREBY IT IS AGREED AS FOLLOWS:

1. The Vendor will sell and the Purchaser will buy all the suitable and proper crop or crops of grapes of the varieties and kinds hereinafter set out, that the Vendor shall produce on his vineyard or vineyards in the **CKANAGAN FAILLS** area in the Province of British Columbia, during each and every crop year for a term of **TEN** years commencing the 1st day of January, 1844. and terminating the 31st day of December, 19274

2. The purchase price of the said crop or crops of grapes shall be One Hundred and Twenty (\$120.00) Dollars per ton for Number One grade grapes and One Hundred and Ten (\$110.00) Dollars per ton for Number Two grade grapes; Provided that the amount of the said purchase price may be varied by

subsequent Agreement between the parties herein; All grapes to be delivered F.O.B. at RANCH SYL OR OKK. FALLS DEPOT, SUBJECT TO British Columbia at the Provincial Government weigh scale.

3. That all grapes delivered in accordance with the terms and conditions herein shall be properly matured and in the condition satisfactory to the Purchaser for the making of wine. And it is further agreed that in determining the respective grades of grapes delivered, that the grading by the Department of Agriculture of Canada shall be accepted by both parties.

4. That the grapes to be delivered pursuant to this Agreement shall be of the following varieties:----

# BUFFALO, RIESLINGS & SEIHELS & HYBRIDS

5. The Purchaser having fulfilled the covenants herein shail, up to TWO years prior to the termination date hereof, have the option to renew this Agreement for a further term drug years.

THIS AGREEMENT shall be binding upon the parties hereto their heirs, executors, administrators, successors and assigns.

IN WITNESS WHEREOF the Parties hereto have executed these presents and have caused their Corporate Seal to be affixed in the presence of their proper officers duly authorized in that behalf, the day and year first above written.

The Corporate Sect of ANDRE'S WINES LTD. was hereinto affixed in the presence of

SIGNED, SEALED AND DELIVERED by

A.K.V. "BILL! FRASER


in the presence of

102 Se

The Corporate Seal of was hereunder affixed in the presence of

original regimal of sealed for

akh have



Oct 14/70



### Maj. Hugh Fraser **Rites On Friday**

Penticton resident for the past 15 years are to be held at 2 p.m. Friday in St. Saviour's Church.

Major Fraser, known for his community activities and for work with the Red Cross and the SPCA, died in Penticton on Tuesday. He would have been 85 on Oct. 30.

If was born in Montreal in 1885 and graduated from McGill University in 1912, After gradu-ation he engaged in accounting until the outbreak of war in 1914.

During the value are of ware in During the war he served for itwo years in the front lines near Press as a licutionant and was resout when the Germans first used gas in April 1915. A short ime later he was promoted to implain and on April 6, 1916 he vas captured and spent two vars in prisoner of war camps or commissioned officers. At the end of the war he was ischarged with the rank of ajor.

Funeral services for Major Hugh Neil Fraser, a ploneer 320 acres on the west side of Okanagan Falls rancher and Penticion resident for the past Speare are to be held at 2 p.m. Friday in St. Saviour's Church.

anch, was hanned the S.Y.L. ranch.
In 1564 Major Fraser moved to Pentiticion and his adopted son, A. K. W. Fraser, took over operation of the ranch which is now planted in grapes. Major Fraser was active in community affairs at Okanagan Falls and purticipated purticipated fill and purticipated for ance the building of the com is munity hal, contributed to the Legion Hail and initiated the the founding of Christle Memorial in Fark.

Park. The stained glass window in in the Okanagan Falls church me morializes his mother who start. U ed the Victorian Order et Nuser i in Ottawa. He was very inter-ested in this work and served as president of the Red Cross there for live years.

icharged with the rank of adjor. Major Fraser first came to itation of playwright Carrol ikke his home in the valley d after looking at the southern

In 1927 Major Fraser donated a pure silver challenge cup for Penticton's women golfers and cach year he would attend the championship matches at the golf course to present the trophy bearing his name.

An avid historian, he posses-sed a collection of priceless pa-pers and was a major contribu-tor Penticion's museum.

Major Frazer is survived by his son in Okanagan Falls; one brother, Col. J. D. Frazer of <sup>1</sup> Pembroke, Ontarlo; one slster, Mrs. Isabel Cox of Phoenix, Ar- v izona; three grandchildren and w one great-grandchild. Funeral services are to be con-ducted by Rev. Tom Wilding and Rev. W. S. Beames. Crema-tion will follow,

| 49 C (

, toY



#### **REGIONAL DISTRICT OF OKANAGAN-SIMILKAMEEN**

**BOARD of DIRECTORS MEETING** 

Thursday, October 05, 2017 12:45 p.m.

## **REGULAR AGENDA**

#### A. APPROVAL OF AGENDA

RECOMMENDATION 1 (Unweighted Corporate Vote – Simple Majority) THAT the Agenda for the RDOS Board Meeting of October 5, 2017 be adopted.

- 1. Consent Agenda Corporate Issues
  - **a.** Electoral Area "C" Advisory Planning Commission Appointment [Page 46] THAT the Board of Directors appoint Louise Conant and Randy Houle as members of the Electoral Area "C" Advisory Planning Commission until November 30, 2018.
  - Electoral Area "D" Advisory Planning Commission September 19, 2017 [Page 47]

THAT the Minutes of the September 19, 2017 Electoral Area "D" Advisory Planning Commission be received.

 c. Electoral Area "E" Advisory Planning Commission – September 11, 2017 [Page 49]

THAT the Minutes of the September 11, 2017 Electoral Area "E" Advisory Planning Commission be received.

- **d.** Kaleden Recreation Commission September 19, 2017 [Page 51] THAT the Minutes of the September 19, 2017 Kaleden Recreation Commission be received.
- e. Area "F" Parks and Recreation Commission April 19, 2017 [Page 53] THAT the Minutes of the April 19, 2017 Area "F" Parks and Recreation Commission be received.
- f. Similkameen Recreation Commission September 19, 2017 [Page 56] THAT the Minutes of the September 19, 2017 Similkameen Recreation Commission be received.
- **g.** Corporate Services Committee September 21, 2017 [Page 58] THAT the Minutes of the September 21, 2017 Corporate Services Committee be received.

h. Community Services Committee – September 21, 2017 [Page 60] THAT the Minutes of the September 21, 2017 Community Services Committee be received.

THAT the Board of Directors provide a letter of support for the Okanagan Agricultural Innovation Centre.

- i. Environment and Infrastructure Committee September 21, 2017 [Page 62] THAT the Minutes of the September 21, 2017 Environment and Infrastructure Committee be received.
- **j.** Protective Services Committee September 21, 2017 [Page 64] THAT the Minutes of the September 21, 2017 Protective Services Committee be received.
- k. RDOS Regular Board Meeting September 21, 2017 [Page 66] THAT the minutes of the September 21, 2017 RDOS Regular Board meeting be adopted.

**RECOMMENDATION 2** (Unweighted Corporate Vote – Simple Majority) **THAT the Consent Agenda – Corporate Issues be adopted**.

#### 2. Consent Agenda – Development Services

a. Development Variance Permit Application – 4850 Weyerhauser Road, Electoral Area "D" [Page 72]

i. Permit No. D2017.113-DVP [Page 76] THAT the Board of Directors approve Development Variance Permit No. D2017.113-DVP.

 b. Development Variance Permit Application – 276 Link Lake Road, Electoral Area "H" [Page 80]

i. Permit No. H2017.118-DVP [Page 84]

THAT the Board of Directors approve Development Variance Permit No. H2017.118-DVP.

**RECOMMENDATION 3** (Unweighted Rural Vote – Simple Majority) **THAT the Consent Agenda – Development Services be adopted**.

#### **B.** DEVELOPMENT SERVICES – Rural Land Use Matters

- 1. Early Termination of a Land Use Contract 8127 River Road, Electoral Area "C" [Page 91]
  - a. Bylaw No. 2452.18, 2017 [Page 99]
  - b. Bylaw No. 2453.31, 2017 [Page 101]
  - c. Responses Received [Page 105]

To replace Land Use Contract No. LU-4-C-77 with an Administrative and Institutional (AI) Zone.

**RECOMMENDATION 4** (Unweighted Rural Vote – Simple Majority)

THAT Bylaw No. 2452.18, 2017, Electoral Area "C" Official Community Plan Amendment Bylaw and Bylaw No. 2453.31, 2017, Electoral Area "C" Zoning Amendment Bylaw be read a first and second time and proceed to a public hearing; and further,

THAT the Board considers the process, as outlined in the report from the Chief Administrative Officer dated October 5, 2017, to be appropriate consultation for the purpose of Section 475 of the *Local Government Act*; and further,

THAT, in accordance with Section 477 of the *Local Government Act*, the Board has considered Amendment Bylaw No. 2452.18, 2017, in conjunction with its Financial and applicable Waste Management Plans; and further,

THAT the holding of a public hearing be scheduled for the Regional District Board meeting of November 2, 2017; and further,

THAT staff give notice of the public hearing in accordance with the requirements of the *Local Government Act.* 

October 5, 2017

- a. Bylaw No. 2453.32, 2017 [Page 119]
- b. Responses Received [Page 122]

To allow for the development of indoor self storage up to 692m<sup>2</sup> and formalize an existing duplex.

**RECOMMENDATION 5** (Unweighted Rural Vote – Simple Majority)

THAT Bylaw No. 2453.32, 2017, Electoral Area "C" Zoning Amendment Bylaw be read a first and second time and proceed to a public hearing.

**RECOMMENDATION 6** (Unweighted Corporate Vote – Simple Majority) THAT the holding of the public hearing be delegated to Director Schafer or delegate; and further,

THAT staff schedule the date, time, and place of the public hearing in consultation with Director Schafer; and further,

THAT staff give notice of the public hearing in accordance with the requirements of the *Local Government Act*.

- 3. Zoning Bylaw Amendment 2804 Liddicoat Road, Electoral Area "G" [Page 134]
  - a. Bylaw No. 2462.03, 2017 [Page 140]
  - b. Public Hearing report on Amendment Bylaw No. 2462.03, 2017 dated September 25, 2017 [Page 144]
  - c. Responses Received [Page 148]

To allow for the development of an accessory dwelling unit as part of a new garage.

RECOMMENDATION 7 (Unweighted Corporate Vote – Simple Majority) THAT the public hearing report on Amendment Bylaw No. 2462.03, 2017 dated September 25, 2017 be received.

**RECOMMENDATION 8** (Unweighted Rural Vote – Simple Majority) THAT Bylaw No. 2462.03, 2017, Electoral Area "G" Zoning Amendment Bylaw be read a third time. Zoning Bylaw Amendment – 3492 Princeton-Summerland Road, Electoral Area "H" [Page 206]
 a. Bylaw No. 2498.12, 2017 [Page 209]

To amend the land use on the subject property in order to formalize five RV "pads".

RECOMMENDATION 9 (Unweighted Rural Vote – Simple Majority) THAT Bylaw No. 2498.12, 2017, Electoral Area "H" Zoning Amendment Bylaw, be adopted.

#### **C.** LEGISLATIVE SERVICES

- 1. Dog Control Regulatory Bylaw No. 2671, 2017 [Page 212]
  - a. Bylaw No. 2671, 2017 [Page 215]

The purpose of this bylaw is to specify one Dog Control Bylaw, remove reference to cats and to wild and domestic sheep, and update it to current legislation and practices related to dog ("i.e. canine") control enforcement.

RECOMMENDATION 10 (Unweighted Corporate Vote – 2/3 Majority) THAT Dog Control Bylaw No 2671, 2017 be read a first, second, and third time, and be adopted.

Animal Control Bylaw No. 2763, 2017 [Page 225]
 a. Bylaw No. 2673, 2017 [Page 227]

The purpose of this bylaw is to remove sections pertaining to horses, cattle, pigs, sheep, goats and rabbits from the three current Animal Control Bylaws. These specific livestock and small animal restrictions currently do and will only apply to Electoral Areas "B" and "G" as they are the only areas paying into this service.

**RECOMMENDATION 11** (Unweighted Corporate Vote – 2/3 Majority) **THAT Animal Control Bylaw No. 2763, 2017, be read a first, second, and third time, and be adopted.**  **3.** Amendment of RDOS Fees and Charges Bylaw No. 2771, 2017 [Page 230] a. Bylaw No. 2771.01, 2017 [Page 232]

To update the Naramata Cemetery Fees and Charges to comply with requirements from Consumer Protection BC.

RECOMMENDATION 12 (Weighted Corporate Vote – 2/3 Majority) THAT Regional District of Okanagan-Similkameen Fees and Charges Amendment Bylaw No. 2771.01, 2017 be read a first, second, and third time, and be adopted.

Olalla Local Community Commission By-Election Result – For Information Only [Page 235]
 a. Declaration of Election by Acclamation [Page 236]

To advise the Board that Neil Gair was elected by acclamation as a Commissioner on the Olalla Local Community Commission.

- 5. Electoral Area "D" Division For Information Only [Page 237]
  - a. Appendix "A" Public Consultation Summary [Page 238]
  - b. Enclosure 1 Administrative Report of October 6, 2016 [Page 248]
  - c. Enclosure 2 Administrative Report of July 20, 2017 [Page 251]

#### D. CAO REPORTS

1. Verbal Update

#### E. OTHER BUSINESS

1. Chair's Report

#### 2. Directors Motions

a. Director Knodel – 2017 Fortis Electrical Rate Design Application

THAT the Board of Directors seek to obtain intervener status with the BCUC on the "2017 Fortis B.C. Rate Design Application" and that administration applies for any funding assistance available to assist with obtaining intervener status.

b. Director Siddon – Sharing of Legal Jurisdiction and Maintenance Authority along Ministry of Transportation & Infrastructure Rights-of-Way in Rural Communities

Whereas Electoral Area Directors are regularly challenged by the inadequacy of bylaw enforcement and roadside maintenance standards along MOTI Rights of Way within unincorporated communities,

And recognizing the need to provide greater jurisdictional clarity with respect to such issues as illegal vehicle parking, unauthorized encroachment, signage, squatter camping and neglected roadside maintenance such as blocked culverts, grass cutting and weed control,

Be it therefore resolved that RDOS staff prepare a negotiating strategy to guide the preparation of a Memorandum of Agreement between the RDOS and the Ministry of Transportation and Infrastructure (MOTI) to embody an improved "standard of shared responsibility" for roadside maintenance and enforcement capacity within the rural communities of RDOS,

And This Agreement To Incorporate a new form of Roadside Maintenance Service for designated rural areas, and a joint funding arrangement with the MOTI.

**3.** Board Members Verbal Update

#### F. ADJOURNMENT

TO: Board of Directors
FROM: B. Newell, Chief Administrative Officer
DATE: October 5, 2017
RE: Appointment to the Electoral Area "C" Advisory Planning Commission

#### Administrative Recommendation:

THAT the RDOS Board of Directors appoint Louise Conant and Randy Houle as members of the Electoral Area "C" Advisory Planning Commission until November 30, 2018.

#### Purpose:

In accordance with Section 4.1 of the Regional District's Advisory Planning Commission (APC) Bylaw No. 2339, 2006, "the Board, by resolution, shall appoint members to [an APC] on the recommendation of the Electoral Area Director."

#### Background:

Under the APC Bylaw, the role of a Commission is to provide recommendations to the Regional District on matters referred to it by the Regional District or by its Electoral Area Director respecting land use, the preparation and adoption of an official community plan or a proposed bylaw and permits under Divisions 2, 7, 9, and 11 of Part 26 of the *Local Government Act*.

The term of the Commission runs concurrently with that of the Board, with no term to extend beyond the term of the Electoral Area Director, unless re-appointed by the Board.

#### Analysis:

The recommended persons have been put forward at the request of Director Schafer.

#### Alternative:

1. THAT the Board of Directors not appoint Louise Conant and Randy Houle as a member of the Electoral Area "C" Advisory Planning Commission.

**Respectfully submitted:** 

Endorsed by:

Endorsed by:

FRiechert

E. Riechert, Planner

C. Garrish, Planning Supervisor

B. Dollevoet, Dev. Services Manager





# Minutes

Electoral Area "D" Advisory Planning Commission Meeting of Tuesday, September 19, 2017 Okanagan Falls Firehall (Rear Door) 5013 – 11<sup>th</sup> Avenue, Okanagan Falls, BC

Present:	Mr. T. Siddon, Director, Area "D"
Members:	Jerry Stewart, Don Allbright, Bob Haddow, Robert Pearce, Navid Chaudry, Ron
	Obirek
Absent:	Jill Adamson, Yvonne Kennedy Doug Lychak, Robert Handfield, Doreen Olson
Staff:	Chris Garrish, Planning Supervisor
	Vickie Hansen, Recording Secretary
Delegates:	David Sereda, Agent for Peturs & Black Holdings Inc.

#### 1. CALL TO ORDER

The meeting was called to order at 7:06 p.m.

**ADOPTION OF AGENDA** 

Gerry to add an item at end of meeting

Navid to add item at end of meeting

#### MOTION

It was Moved and Seconded that the Agenda be adopted.

#### CARRIED (UNANIMOUSLY)

#### 2. APPROVAL OF PREVIOUS MEETING MINUTES

#### MOTION

It was Moved and Seconded by the APC that the Minutes of July 11, 2017 be approved.

The Chair called for errors or omissions and there were none.

#### CARRIED (UNANIMOUSLY)



REGIONAL DISTRICT OF OKANAGAN-SIMILKAMEEN 101 Martin Street, Penticton, BC V2A 5J9 | 250-492-0237 | www.rdos.bc.ca | info@rdos.bc.ca Serving the citizens of the Okanagan-Similkameen since 1966.

#### 3. DEVELOPMENT APPLICATIONS

# **3.1** Development Application: D01114.000 (D2017.113-DVP) – Development Variance Permit Application

Agent: Sereda, David

Discussion

#### MOTION

It was Moved and Seconded that the APC recommends to the RDOS Board that the subject Development Variance Permit Application be approved to allow up to a 16m wide panhandle.

#### CARRIED (UNANIMOUSLY)

# 4. OTHER 4.1 APC meetings schedules. Discussion

**4.2** Area D Electoral Boundary change – Thoughts to consider future make up Area D and I APC – discussion.

#### 5. <u>ADJOURNMENT</u>

#### MOTION

It was Moved and Seconded that the meeting be adjourned at 7:48 pm.

#### CARRIED (UNANIMOUSLY

Advisory Planning Commission Chair

Advisory Planning Commission Recording Secretary



# Minutes

Electoral Area 'E' Advisory Planning Commission

Meeting of Monday, September 11th, 2017 at 7:30 p.m.

OAP Hall, 330 - 3rd Street, Naramata, BC

#### Present:

- Members: Bruce Clough (Chair, Electoral Area 'E' APC), Heather Fleck, Tim Forty, Don Mancell, Tom Hoenisch
- Absent: Phil Janzen
- Staff: Evelyn Riechert, RDOS Planner
- Guests: Jane Gainsforth, Dennis Halfhide, Velma Bateman, Karla Kozakevich (RDOS Area 'E' Director), Samantha Niddery
- Recording Secretary: Heather Lemieux (Recording Secretary)
- Delegates: Ryan Niddery

#### 1. ADOPTION OF AGENDA

The meeting was called to order at 7:32 p.m. Quorum Present.

#### **MOTION**

It was Moved and Seconded that the Agenda be adopted as presented.

**CARRIED** 

#### 2. APPROVAL OF PREVIOUS MEETING MINUTES

#### **MOTION**

It was Moved and Seconded by the APC that the Minutes of August 14th, 2017 be approved.

**CARRIED** 

#### 3. DELEGATIONS

3.1 Niddery, George for Zoning Bylaw Amendment Application Agent: Niddery, Chad E04571.010 (E2017.103-ZONE)

#### 4. DEVELOPMENT APPLICATIONS

4.1 E04571.010 (E2017.103-ZONE) – Zoning Bylaw Amendment Application Administrative Report submitted by Evelyn Riechert, Planner

#### **MOTION**

It was Moved and Seconded in favour of Option 2. THAT the APC recommends to the RDOS Board of Directors that the subject development application be approved with the following conditions:

- i) That an Environmental Impact Assessment is carried out to the satisfaction of the RDOS.
- ii) That the applicant provides a written commitment to the implementation of agricultural production on said property.

**CARRIED** 

#### 5. OTHER

5.1 Next Electoral Area 'E' Advisory Planning Commission Meeting Tuesday, October 10th, 2017 at 7:30 p.m.

#### 6. ADJOURNMENT

#### **MOTION**

It was Moved and Seconded that the meeting be adjourned at 7:49 p.m.

**CARRIED** 

Advisory Planning Commission Chair

Advisory Planning Commission Recording Secretary / minute taker



MINUTES Kaleden Recreation Commission



Tuesday, September 19, 2017 Kaleden Community Hall

Members Present:	Doug King (Chair), Jaynie Malloy, Wendy Busch, Randy Cranston, Neal
	Dockendorf, Gail Jeffery, Jen Charlish, Jennifer Strong, Tom Siddon

Absent:	Director Siddon
Staff:	Maureen Hayter, Shona Schleppe, Janet Black, Justin Shuttleworth
Recording:	Shona Schleppe

Call to Order: 7:00 pm

1. APPROVAL OF AGENDA

#### RECOMMENDATION

#### IT WAS MOVED AND SECONDED

That the Agenda for the Kaleden Parks and Recreation Meeting of September 19, 2017 be adopted.

2. APPROVAL OF LAST MEETING MINUTES

#### RECOMMENDATION

#### IT WAS MOVED AND SECONDED

That the minutes for the Kaleden Parks & Recreation Meeting of August 15, 2017 be adopted.

#### 3. CORRESPONDENCE/DELEGATIONS No correspondence or delegations.

#### 4. RDOS STAFF REPORTS

- 4.1 Park Coordinator Justin
  - provided financial 2017 projections and 2018 budget.
- 4.2 Recreation Coordinator Report Janet
  - establish a subcommittee to examine fees for rentals.
- 5. COMMISSION MEMBER REPORTS
- 6. RDOS DIRECTOR REPORT



MINUTES Kaleden Recreation Commission

Tuesday, September 19, 2017 Kaleden Community Hall



7. BUSINESS ARISING
7.1 Budget process – Maureen Hayter
7.2 Capital Projects – identification of priority projects for 2018 – 2022.

#### 8. ADJOURNMENT

The meeting was adjourned at 9:20 pm.

NEXT MEETING:

Tuesday October 17, 2017 at 7:00pm

Kaleden Community Hall

**Recreation Commission Chair** 

**Recording Secretary** 



#### MINUTES Area "F" Parks and Recreation Commission Wednesday April 19, 2017, 7:10 pm

RDOS Office

Members Present:	Heather Allen, Warren Everton, Tristan Mennell, Jane Windeler, Larry
	Farley
Absent:	Ben Arcuri
Area Director	Michael Brydon
Staff:	Mark Woods
<b>Recording Secretary:</b>	Warren Everton
Guests:	

#### 1. APPROVAL OF AGENDA

#### IT WAS MOVED AND SECONDED

That the Agenda for the Area "F" Parks and Recreation Meeting of April 19, 2017 be adopted and all presentations and reports be accepted. – CARRIED

#### 2. APPROVAL OF LAST MEETING MINUTES

#### IT WAS MOVED AND SECONDED That the minutes for the Area "F" Parks and Recreation Meeting of February 2, 2017 be adopted. – CARRIED

3. CORRESPONDENCE/DELEGATIONS There was no correspondence

#### 4. RDOS STAFF REPORTS

4.1. Spring Clean-up and upgrades

Staff reported that parks are cleaned and are now up and running. Planned upgrade is the tennis court net installation in Mariposa. Comment that this would be a good time to install pickle ball courts if the commission desired. Discussion on line painting costs and possible other locations. Reported that washrooms in each park to be formally opened by this weekend. Staff are also planning to add material to main path at Selby Park due to deterioration **Action**: Staff to install pickle ball lines along with the tennis line installation



MINUTES Area "F" Parks and Recreation Commission

Wednesday April 19, 2017, 7:10 pm RDOS Office

4.2. West Bench School Usage Agreement

Staff reported that a meeting was held with the School District over usage of the school. The School District asked for a formal proposal and said that they would consider it. Reported that the Chair had asked for feedback from the community before spring break. **Action** – staff to work with the Chair to build a proposal for the May or June School Board meetings.

4.3. Information Boards/Heritage workshop

Staff has approached the Penticton Indian Band on working together on information boards. Richard from Enow'kan Centre has been engaged to help with the project. Another item the Commission expressed interest in was the white bridges. Staff plans to host a workshop on heritage, with ultimate goal to develop a statement of significance.

#### IT WAS MOVED AND SECONDED

That the Report be accepted for information – CARRIED Opposed: None

#### 5. COMMISSION MEMBER REPORTS

5.1. Mariposa Park Easter Egg Hunt

Chair reported that the Easter Egg Hunt was a great success. Ben Acuri organized it with the Leadership Students from the high school. Discussion around making future events more of a community picnic. No action at this point.

5.2. Bonin Park

OASISS group has expressed interest in keeping the area weed free and to assess what invasive species exist in the park.

#### IT WAS MOVED AND SECONDED

That the report from the Chair be accepted for information- CARRIED

#### 6. RDOS DIRECTOR REPORT

6.1. General Items

Director reported that most items are on hold due to the provincial election, and advised. He then turned to the current road issue. Reported that there is a water line under the area that's sloughing.

6.2. West Bench OCP process

The Director reported on the OCP review saying that there is a large group committed so far and that most are from West Bench. He then gave the Commission an overview of the review



MINUTES Area "F" Parks and Recreation Commission

Wednesday April 19, 2017, 7:10 pm RDOS Office

process stressing the volunteer side of the commitment. advised that there are a large number of primarily West Bench members willing to volunteers on the OCP Review committee, and provided the commission an overview of the volunteers responsibilities and commitments.

7. BUSINESS ARISING

7.1. No items.

8. ADJOURNMENT

**NEXT MEETING:** June, specific date by poll, RDOS Office

Recreation Commission Chair

**Recording Secretary** 



## MINUTES

#### Similkameen Recreation Commission

September 19, 2017 at 7.00pm Similkameen Recreation Centre 208<sup>th</sup> meeting

Members Present:	Charlene Cowling, Marie Marven, Tom. Robins
Absent:	M. Todd, W. Stewart and J. Roe (all approved by email)
Area Representatives	G. Bush (Area B), R. Mayer (Alt Area G), J. Evans (Keremeos)
Staff:	Karl Donoghue,
<b>Recording Secretary:</b>	Karl Donoghue
Guests:	-

1. Approval of Agenda

#### RECOMMENDATION

#### IT WAS MOVED AND SECONDED

That the Agenda for the Similkameen Recreation Meeting of September 19, 2017 be adopted and all presentations and reports be accepted. – CARRIED

\_\_\_\_\_

2. Approval of Last Meeting Minutes

#### RECOMMENDATION

#### IT WAS MOVED AND SECONDED

That the minutes for the Similkameen Recreation Meeting of August 22, 2017 be adopted. – CARRIED

3. Correspondence/Delegations/Public Questions

#### RECOMMENDATION

IT WAS MOVED AND SECONDED

<u>That the survey and press release be approved for distribution subject to agreed changes.</u> – CARRIED or DEFEATED

Opposed:



#### MINUTES Similkameen Recreation Commission

September 19, 2017 at 7.00pm Similkameen Recreation Centre

208<sup>th</sup> meeting

4. Adjournment

#### RECOMMENDATION

IT WAS MOVED AND SECONDED – CARRIED or DEFEATED Opposed:

NEXT MEETING: September 26, 2017 Similkameen Recreation Centre

**Recreation Commission Chair** 

**Recording Secretary** 



#### Minutes are in DRAFT form and are subject to change pending approval by the Regional District Board

**REGIONAL DISTRICT OF OKANAGAN-SIMILKAMEEN** 

Corporate Services Committee

Thursday, September 21, 2017 9:00 a.m.

# Minutes

#### MEMBERS PRESENT:

Chair K. Kozakevich, Electoral Area "E" Vice Chair M. Bauer, Village of Keremeos Director F. Armitage, Town of Princeton Director T. Boot, District of Summerland Director M. Brydon, Electoral Area "F" Director G. Bush, Electoral Area "B" Director E. Christensen, Electoral Area "G" Director B. Coyne, Electoral Area "H" Director R. Hovanes, Town of Oliver

MEMBERS ABSENT:

Director T. Schafer, Electoral Area "C"

#### STAFF PRESENT:

B. Newell, Chief Administrative Officer

G. Cramm, Administrative Assistant

#### A. APPROVAL OF AGENDA RECOMMENDATION 1

#### IT WAS MOVED AND SECONDED

THAT the Agenda for the Corporate Services Committee Meeting of September 21, 2017 be adopted. - CARRIED

#### B. CLOSED SESSION

#### RECOMMENDATION 2 IT WAS MOVED AND SECONDED

THAT in accordance with Section 90(2)(b) and 90(2)(d) of the *Community Charter*, the Board close the meeting to the public on the basis of the consideration of information received and held in confidence relating to negotiations between the Regional District and a provincial government or the federal government or both, or between a provincial government or the federal government or both a third party; and a matter that, under another enactment, is such that the public must be excluded from the meeting. **CARRIED** 

The meeting was closed to the public at 9:02 a.m. The meeting was opened to the public at 9:35 a.m.

Director A. Jakubeit, City of Penticton Director H. Konanz, City of Penticton Director A. Martin, City of Penticton Director S. McKortoff, Town of Osoyoos Director M. Pendergraft, Electoral Area "A" Director R. Knodel, Alt. Electoral Area "C" Director J. Sentes, City of Penticton Director T. Siddon, Electoral Area "D" Director P. Waterman, District of Summerland

#### C. SUBDIVISION KAIZEN

The Committee was advised of the results of the Subdivision Kaizen held last week at the RDOS office.

#### D. ADJOURNMENT

By consensus, the Corporate Services Committee meeting of September 21, 2017 adjourned at 10:10 a.m.

APPROVED:

CERTIFIED CORRECT:

K. Kozakevich RDOS Board Chair B. Newell Corporate Officer



#### Minutes are in DRAFT form and are subject to change pending approval by the Regional District Board

**REGIONAL DISTRICT OF OKANAGAN-SIMILKAMEEN** 

Community Services Committee Thursday, September 21, 2017 10:47 a.m.

# Minutes

#### MEMBERS PRESENT:

Chair R. Hovanes, Town of Oliver Vice Chair M. Bauer, Village of Keremeos Director F. Armitage, Town of Princeton Director T. Boot, District of Summerland Director M. Brydon, Electoral Area "F" Director G. Bush, Electoral Area "B" Director E. Christensen, Electoral Area "G" Director B. Coyne, Electoral Area "H" Director A. Jakubeit, City of Penticton

MEMBERS ABSENT:

Director T. Schafer, Electoral Area "C"

#### STAFF PRESENT:

B. Newell, Chief Administrative Officer

- G. Cramm, Administrative Assistant
- A. APPROVAL OF AGENDA RECOMMENDATION 1

#### IT WAS MOVED AND SECONDED

THAT the Agenda for the Community Services Committee Meeting of September 21, 2017 be adopted. - CARRIED

#### B. DELEGATION

1. Larry Olson

Regional Economic Development Manager South Okanagan Similkameen Economic Development (SOSED)

a. Presentation

Mr. Olson addressed the Board to discuss SOSED, its projects and goals around regional economic development.

Director H. Konanz, City of Penticton Director K. Kozakevich, Electoral Area "E" Director A. Martin, City of Penticton Director S. McKortoff, Town of Osoyoos Director M. Pendergraft, Electoral Area "A" Director R. Knodel, Alt. Electoral Area "C" Director J. Sentes, City of Penticton Director T. Siddon, Electoral Area "D" Director P. Waterman, District of Summerland  Christine Petkau Executive Director Summerland Chamber of Commerce a. Presentation

Ms. Petkau addressed the Board to discuss the Okanagan Agricultural Innovation Centre coming to Summerland.

#### IT WAS MOVED AND SECONDED

THAT the Board of Directors provide a letter of support for the Okanagan Agricultural Innovation Centre. - **CARRIED** 

Director Jakubeit vacated the Boardroom at 11:25 a.m.

#### C. ADJOURNMENT

By consensus, the Community Services Committee meeting of September 21, 2017 adjourned at 11:41 a.m.

APPROVED:

CERTIFIED CORRECT:

M. Bauer Community Services Committee Vice Chair B. Newell Chief Administrative Officer



#### Minutes are in DRAFT form and are subject to change pending approval by the Regional District Board

**REGIONAL DISTRICT OF OKANAGAN-SIMILKAMEEN** 

Environment and Infrastructure Committee

Thursday, September 21, 2017 11:43 a.m.

# Minutes

#### MEMBERS PRESENT:

Chair T. Siddon, Electoral Area "D" Vice Chair M. Pendergraft, Electoral Area "A" Director F. Armitage, Town of Princeton Director M. Bauer, Village of Keremeos Director T. Boot, District of Summerland Director M. Brydon, Electoral Area "F" Director G. Bush, Electoral Area "B" Director B. Coyne, Electoral Area "H" Director E. Christensen, Electoral Area "G"

#### **MEMBERS ABSENT:**

Director T. Schafer, Electoral Area "C"

#### STAFF PRESENT:

B. Newell, Chief Administrative Officer G. Cramm, Administrative Assistant

#### A. APPROVAL OF AGENDA RECOMMENDATION 1

IT WAS MOVED AND SECONDED

THAT the Agenda for the Environment and Infrastructure Committee Meeting of September 21, 2017 be adopted. - CARRIED

#### B. ILLEGAL DUMPING SERVICE – For Information Only

a. Presentation

To provide information on the Regional Illegal Dumping program.

Directors Martin and Konanz vacated the Boardroom at 11:45 a.m.

#### C. MINISTRY OF TRANSPORTATION ROAD REPAIRS

Director R. Hovanes, Town of Oliver Director H. Konanz, City of Penticton Director K. Kozakevich, Electoral Area "E" Director A. Martin, City of Penticton Director S. McKortoff, Town of Osoyoos Director R. Knodel, Alt. Electoral Area "C" Director J. Sentes, City of Penticton Director P. Waterman, District of Summerland

Director A. Jakubeit, City of Penticton

#### D. ADJOURNMENT

By consensus, the Protective Services Committee meeting of September 21, 2017 adjourned at 12:17 p.m.

APPROVED:

CERTIFIED CORRECT:

T. Siddon Environment and Infrastructure Committee Chair B. Newell Chief Administrative Officer



#### Minutes are in DRAFT form and are subject to change pending approval by the Regional District Board

**REGIONAL DISTRICT OF OKANAGAN-SIMILKAMEEN** 

Protective Services Committee Thursday, September 21, 2017

1010 a.m.

# Minutes

#### MEMBERS PRESENT:

Chair A. Jakubeit, City of Penticton Director F. Armitage, Town of Princeton Director M. Bauer, Village of Keremeos Director T. Boot, District of Summerland Director M. Brydon, Electoral Area "F" Director G. Bush, Electoral Area "B" Director E. Christensen, Electoral Area "G" Director B. Coyne, Electoral Area "H" Director R. Hovanes, Town of Oliver

#### MEMBERS ABSENT:

Vice Chair T. Schafer, Electoral Area "C"

#### STAFF PRESENT:

B. Newell, Chief Administrative Officer

- G. Cramm, Administrative Assistant
- A. APPROVAL OF AGENDA RECOMMENDATION 1

IT WAS MOVED AND SECONDED

THAT the Agenda for the Protective Services Committee Meeting of September 21, 2017 be adopted. - CARRIED

#### B. DELEGATION

1. Mark Provencal

Community Policing Coordinator, Restorative Justice and Community Partnerships City of Penticton

a. Presentation

Mr. Provencal addressed the Board to present an update on the Restorative Justice Program.

Director R. Knodel, Alt. Electoral Area "C" Director H. Konanz, City of Penticton Director K. Kozakevich, Electoral Area "E" Director A. Martin, City of Penticton Director S. McKortoff, Town of Osoyoos Director M. Pendergraft, Electoral Area "A" Director J. Sentes, City of Penticton Director T. Siddon, Electoral Area "D" Director P. Waterman, District of Summerland

#### C. ADJOURNMENT

By consensus, the Protective Services Committee meeting of September 21, 2017 adjourned at 10:37 a.m.

APPROVED:

CERTIFIED CORRECT:

A. Jakubeit Protective Services Committee Chair B. Newell Chief Administrative Officer



#### Minutes are in DRAFT form and are subject to change pending approval by the Regional District Board REGIONAL DISTRICT OF OKANAGAN-SIMILKAMEEN BOARD of DIRECTORS MEETING

Minutes of the Board Meeting of the Regional District of Okanagan-Similkameen (RDOS) Board of Directors held at 1:00 p.m. Thursday, September 21, 2017 in the Boardroom, 101 Martin Street, Penticton, British Columbia.

#### **MEMBERS PRESENT:**

Chair K. Kozakevich, Electoral Area "E" Director F. Armitage, Town of Princeton Vice Chair M. Bauer, Village of Keremeos Director T. Boot, District of Summerland Director M. Brydon, Electoral Area "F" Director G. Bush, Electoral Area "B" Director E. Christensen, Electoral Area "G" Director B. Coyne, Electoral Area "H" Director R. Hovanes, Town of Oliver

#### MEMBERS ABSENT:

Director T. Schafer, Electoral Area "C"

#### STAFF PRESENT:

B. Newell, Chief Administrative Officer

G. Cramm, Administrative Assistant

Director A. Jakubeit, City of Penticton Director H. Konanz, City of Penticton Director A. Martin, City of Penticton Director S. McKortoff, Town of Osoyoos Director M. Pendergraft, Electoral Area "A" Director J. Sentes, City of Penticton Director R. Knodel, Alt. Electoral Area "C" Director T. Siddon, Electoral Area "D" Director P. Waterman, District of Summerland

#### A. APPROVAL OF AGENDA

#### **RECOMMENDATION 1** (Unweighted Corporate Vote – Simple Majority) <u>IT WAS MOVED AND SECONDED</u>

THAT the <u>Agenda</u> for the RDOS Board Meeting of September 21, 2017 be amended by removing Item A2a DVP Application for 4850 Weyerhaeuser Road. - **CARRIED** 

- 1. Consent Agenda Corporate Issues
  - a. Kaleden Recreation Commission June 20, 2017 THAT the Minutes of the June 20, 2017 Kaleden Recreation Commission be received.
  - b. Kaleden Recreation Commission August 15, 2017 THAT the Minutes of the August 15, 2017 Kaleden Recreation Commission be received.
  - c. Similkameen Recreation Commission July 11, 2017 THAT the Minutes of the July 11, 2017 Similkameen Recreation Commission be received.
  - d. Similkameen Recreation Commission August 15, 2017 THAT the Minutes of the August 15, 2017 Similkameen Recreation Commission be received.

- e. Electoral Area "E" Advisory Planning Commission August 14, 2017 THAT the Minutes of the August 14, 2017 Electoral Area "E" Advisory Planning Commission be received.
- f. Electoral Area "G" Advisory Planning Commission August 16, 2017 THAT the Minutes of the August 14, 2017 Electoral Area "G" Advisory Planning Commission be received.
- g. Community Services Committee September 7, 2017 THAT the Minutes of the September 7, 2017 Community Services Committee be received.

THAT the Committee recommend the Board of Directors support the nomination of Hedley Grace Church for inclusion on the RDOS Community Heritage Register.

- h. Planning and Development Committee September 7, 2017 THAT the Minutes of the September 7, 2017 Planning and Development Committee be received.
- i. Protective Services Committee September 7, 2017 THAT the Minutes of the September 7, 2017 Protective Services Committee be received.
- j. RDOS Regular Board Meeting September 7, 2017 THAT the minutes of the September 7, 2017 RDOS Regular Board meeting be adopted.

#### **RECOMMENDATION 2** (Unweighted Corporate Vote – Simple Majority) <u>IT WAS MOVED AND SECONDED</u>

THAT the Consent Agenda – Corporate Issues be adopted. - CARRIED

- 2. Consent Agenda Development Services
  - a. Development Variance Permit Application 4850 Weyerhaeuser Road, Electoral Area "D"

This item was removed from the agenda.

#### B. DEVELOPMENT SERVICES – Rural Land Use Matters

- Zoning Bylaw Amendment G. Niddery, 1362 Greyback Mountain Road, Electoral Area "E"
  - a. Bylaw No. 2459.26, 2017
  - b. Responses Received

To allow for the development of a "craft distillery".

#### **RECOMMENDATION 3** (Unweighted Rural Vote – Simple Majority) IT WAS MOVED AND SECONDED

THAT Bylaw No. 2459.26, 2017, Electoral Area "E" Zoning Amendment Bylaw be read a first and second time and proceed to a public hearing. - CARRIED

#### **RECOMMENDATION 4** (Unweighted Corporate Vote – Simple Majority) <u>IT WAS MOVED AND SECONDED</u>

THAT the holding of the public hearing be scheduled for the Regional District Board meeting of October 19, 2017; and further,

THAT staff give notice of the public hearing in accordance with the requirements of the *Local Government Act*. **CARRIED** 

#### C. PUBLIC WORKS

1. Naramata Mill Road Urgent Watermain Repairs

The Mill Road watermain requires replacement prior to winter as the flood actions exposed the watermain along the lakeshore.

#### **RECOMMENDATION 5** (Weighted Corporate Vote – Majority) IT WAS MOVED AND SECONDED

THAT the Board of Directors approve the expenditure of up to \$270,000 for the Mill Road watermain replacement as part of the flood recovery activities from the Naramata Emergency Reserve funds. - **CARRIED** 

#### D. LEGISLATIVE SERVICES

- 1. Fire Services Master Plan Rise and Report from the September 7, 2017 Protective Services Committee Closed Session
  - a. Fire Master Plan dated August 2017
  - b. Implementation Plan dated September 7, 2017

#### IT WAS MOVED AND SECONDED

- 1. THAT the Board receive the Fire Services Master Plan and Fire Department Audits as guiding documents.
- 2. THAT the Board:
  - a. Realign the Emergency Services Supervisor position into a Fire Services Coordinator position funded by the seven Rural Fire Departments; and
  - b. Create an Emergency Management Coordinator position funded by the Emergency Planning Program; and
  - c. Authorize the CAO to commence recruitment for the Emergency Program Coordinator in Q4-2017.
- 3. THAT the Board declare that each of the seven RDOS Fire Departments shall operate as Exterior Operations Service Level fire departments until competency and training requirements to move to an Interior Operations Service Level are achieved.
- 4. THAT the Board investigate the creation of a sub-regional service to accommodate the requirements of the Fire Safety Act.

5. THAT the Board adopt the Fire Services Master Plan Implementation Strategy. **CARRIED** 

- 2. UBCM Ministry Meetings Briefing Notes For Information Only
  - a. Completion of the Kettle Valley Rail (KVR) Trail Crown Land Tenure Application Process
  - b. Wildfire Mitigation Program
  - c. South Okanagan-Similkameen Emergency Issues Spring/Summer 2017

#### E. CAO REPORTS

1. Verbal Update

- 4 -

- 5 -

#### F. OTHER BUSINESS

- 1. Chair's Report
- 2. Board Representation
  - a. Developing Sustainable Rural Practice Communities McKortoff
  - b. Intergovernmental First Nations Joint Council Kozakevich, Bauer, Pendergraft
  - c. Municipal Finance Authority (MFA) Kozakevich, Bauer
  - d. Municipal Insurance Association (MIA) Kozakevich, Bauer
  - e. Okanagan Basin Water Board (OBWB) McKortoff, Hovanes, Waterman
  - f. Okanagan Film Commission (OFC) Jakubeit
  - g. Okanagan Regional Library (ORL) Kozakevich
  - h. Okanagan Sterile Insect Release Board (SIR) Bush
  - i. Okanagan-Similkameen Health Living Coalition Boot
  - j. Okanagan-Similkameen Regional Hospital District (OSRHD) Brydon
  - k. Southern Interior Beetle Action Coalition (SIBAC) Armitage
  - I. Southern Interior Local Government Association (SILGA) Kozakevich
  - m. Southern Interior Municipal Employers Association (SIMEA) Kozakevich, Martin
  - n. Starling Control Bush
  - o. UBCO Water Chair Advisory Committee Bauer
- 3. Directors Motions
  - a. Director Bauer Greyhound Bus

#### IT WAS MOVED AND SECONDED

THAT the Board of Directors send a letter to the Provincial Transportation Board expressing the Regional District's opposition to Greyhound Canada's intention to reduce or eliminate certain routes in the Regional District of Okanagan-Similkameen. - **CARRIED** 

- b. Director Knodel Notice of Motion regarding 2017 Fortis electrical rate design application
- c. Director Siddon -

Notice of motion:

That staff prepare a report on the feasibility of creating a roadside maintenance service area.

4. Board Members Verbal Update

#### G. ADJOURNMENT

By consensus, the meeting adjourned at 2:03 p.m.

APPROVED:

CERTIFIED CORRECT:

K. Kozakevich RDOS Board Chair B. Newell Corporate Officer

TO:	Board of Directors	RDOS
FROM:	B. Newell, Chief Administrative Officer	OKANAGAN-
DATE:	October 5, 2017	
RE:	Development Variance Permit Application — Electoral Area "D"	

#### Administrative Recommendation:

#### THAT the Board of Directors approve Development Variance Permit No. D2017.113–DVP

Purpose:	To vary the minimum interior side setback from 15.0 metres to 3.90 metres			
Owners:	Peturs and Black Holdings	Agent: David Sereda (McElhanney Associates)	<u>Folio</u> : D-01114.000	
<u>Civic</u> :	4850 Weyerhauser Road	Legal: Lot 2, Plan KAP10100, District Lot 5512		
<u>OCP</u> :	Industrial (I)	Zone: Industrial (Light) One (I1)		
Variance Request: To vary the minimum setback from 15.0 metres to 11.0 metres				

#### **Proposed Development:**

This application seeks to reduce the minimum interior parcel line setback in the Industrial (Light) One (I1) Zone from an existing building from 15.0 metres to 3.90 metres in order to facilitate the subdivision of a new 2.43 ha parcel, while leaving a remainder parcel of 1.19 ha.

The applicant has stated that the Ministry of Transportation and Infrastructure's (MOTI) requirements for a panhandle access to a parcel is a minimum width of 10.0 metres. In this instance, however, the available land between the eastern side parcel line and an existing building is approximately 22.0 metres. Consequently, to comply with the Ministry's standard for panhandle width results in the existing building being situated within the required 15.0 metre setback from the new parcel line.

In support of the requested variance, the applicant has stated that "introducing bends into a lot boundary, simply to conform to a setback requirement, would decrease the Proposed Panhandle width to less than 10.0m, and would introduce unnecessary bends into a lot line."

#### Site Context:

The subject property is approximately 3.7 ha in area and is located on the north side of Weyerhauser Road approximately 150 metres south of its intersection with Maple Street. It is understood that the property has historically be utilised for the manufacture of log homes.

The surrounding pattern of development is predominantly industrial with agricultural operations occurring to the north-east and rural-residential uses to the west (one the adjacent side of Highway 97).

#### Background:

The subject property was created by a plan subdivision deposited in the Land Titles Office in Kamloops on October 15, 1959. Available Regional District records indicate the previous issuance of building permits for accessory structures (1996, 1997, 2002), office (2003) and the relocation of a log home (2014). More recently (July of 2017), an application to subdivide the property into two new parcels was referred to the Regional District by MoTI.

Under the Electoral Area "D-2" Official Community Plan (OCP) Bylaw No. 2603, 2013, the property is within the Growth Area Boundary for Okanagan Falls and is designated as Industrial (I), as a Hillside / Steep Slope Development Permit (HSSDP) Area and Environmentally Sensitive Development Permit (ESDP) Area.

Under the Electoral Area "D-2" Zoning Bylaw No. 2455, 2008, the property is zoned Industrial (Light) One (I1) Zone, which establishes a minimum interior parcel line setback of 15.0 metres.

### **Public Process:**

At its meeting of September 19, 2017, the Electoral Area "D" APC resolved to recommend to the Board that Development Variance Permit No. D2017.113-DVP be approved, subject to allowing the panhandle width to be increased to a uniform 16.0 metres.

At its meeting of September 21, 2017, the Regional District Board resolved to defer consideration of this application to its meeting of October 5, 2017, in order to allow the applicant to amend their proposal in accordance with the recommendation of the Electoral Area "D" Advisory Planning Commission (APC).

Adjacent property owners will have received notification of this application with written comments regarding the proposal being accepted until the commencement of the regular Board meeting.

### Analysis:

When assessing variance requests a number of factors are generally taken into account. These include the intent of the zoning; the presence of any potential limiting physical features on the subject property; established streetscape characteristics; and whether the proposed development would have a detrimental impact upon the amenity of the area and/or adjoining uses.

The purposes of a setback regulation is to provide physical separation between neighbouring properties and, in the context of industrial uses, to ensure a greater separation between potentially deleterious uses by requiring significantly larger setbacks than found in other zones.

In this instance, Administration considers the requested variance is unlikely to adversely impact on the use of the proposed panhandle or the continued use of the proposed Lot A.

At its meeting of June 15, 2017, the Planning and Development (P&D) Committee of the Regional District Board considered a series of proposed amendments to the industrial zones found in the Okanagan Electoral Area Zoning Bylaws. This included a review of existing setbacks in the I1 Zone, including a proposed new interior side parcel line setback requirement of 1.5 metres.

While the preparation of a formal amendment bylaw related to the update of the industrial zones remains on-going, Administration is aware of a potential issue with existing setback requirements in the I1 Zone being excessive.

Conversely, the applicant could modify the existing building by removing a portion of it in order to comply with the required setback from the proposed new parcel line.

As an aside, should the requested variance be supported, the issuance of an Environmentally Sensitive Development Permit will be required prior to subdivision. While the property is within a Hillside and Steep Slope Development Permit Area, it *may* qualify for an exemption if any existing slopes are less than 20%.

#### Alternative:

THAT the Board of Directors deny Development Variance Permit No. D2017.113-DVP.

Respectfully submitted


Endorsed by:

C. Garrish, Planning Supervisor

B. Dollevoet, Development Services Manager

Attachments: No. 1 – Site Photo

Attachment No. 1 – Site Photo





# **Development Variance Permit**

FILE NO.: D2017.113-DVP

Owner: Peturs & Black Holdings Inc. Agent: 158 Lakeside Court Penticton, BC, V2A-8W7 David Sereda McElhanney Associates Land Surveying Ltd #102 130 Nanaimo Avenue West Penticton, BC, V2A-8G1

### GENERAL CONDITIONS

- 1. This Development Variance Permit is issued subject to compliance with all of the bylaws of the Regional District of Okanagan-Similkameen applicable thereto, except as specifically varied or supplemented by this Permit.
- 2. The land described shall be developed strictly in accordance with the terms and conditions and provisions of this Permit, and any plans and specifications attached to this Permit that shall form a part thereof.
- 3. Where there is a conflict between the text of the permit and permit drawings or figures, the drawings or figures shall govern the matter.
- 4. This Development Variance Permit is not a Building Permit.

### APPLICABILITY

5. This Development Variance Permit is substantially in accordance with Schedules 'A' and 'B' and applies to and only to those lands within the Regional District described below, and any and all buildings, structures and other development thereon:

Legal Description:		trict Lot 10 and 551, SDYD, Except and 42916, and Parcels F & H on
Civic Address:	4850 Weyerhauser Road, Okanagan Falls	
Parcel Identifier (PID):	009-586-717	Folio: D-01114.000

### CONDITIONS OF DEVELOPMENT

6. The land specified in Section 5 may be developed in accordance with the following variances to the Electoral Area "D" Zoning Bylaw No. 2455, 2008, in the Regional District of Okanagan-Similkameen:

- a) The minimum interior parcel line setback for a principal building in the Industrial (Light) One (I1) Zone, as prescribed at Section 14.1.5(a)(iii), is varied:
  - i) from: 15.0 metres.
    - to: 3.90 metres, as measured to the outermost projection and as shown on Schedule 'B'.

### 7. COVENANT REQUIREMENTS

a) Not Applicable

### 8. SECURITY REQUIREMENTS

a) Not applicable

### 9. EXPIRY OF PERMIT

The development shall be carried out according to the following schedule:

- a) In accordance with Section 504 of the *Local Government Act* and subject to the terms of the permit, if the holder of this permit does not substantially start any construction with respect to which the permit was issued within two (2) years after the date it was issued, the permit lapses.
- b) Lapsed permits cannot be renewed; however, an application for a new development permit can be submitted.

Authorising resolution passed by the Regional Board on \_\_\_\_\_\_, 2017.

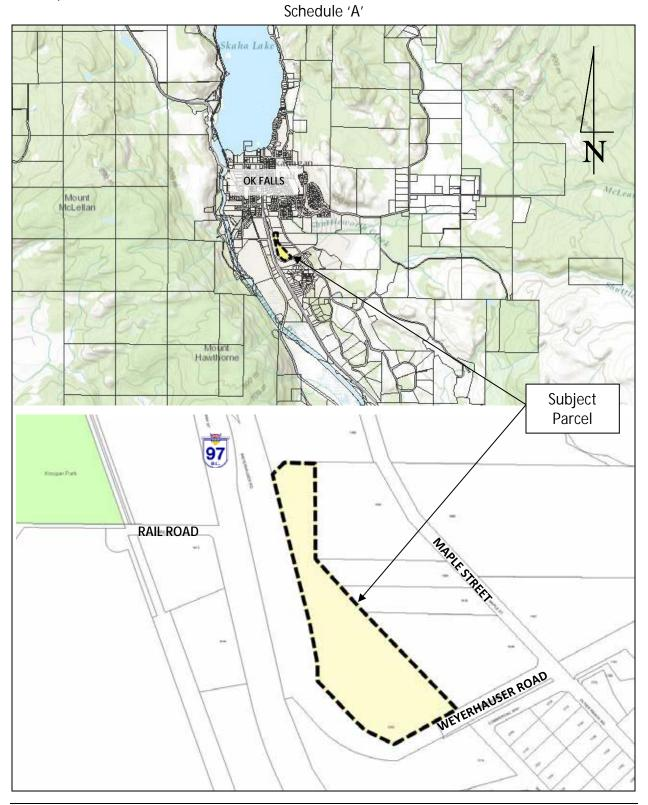
B. Newell, Chief Administrative Officer

101 Martin St, Penticton, BC, V2A-5J9 Telephone: 250-492-0237 Email: <u>info@rdos.bc.ca</u>



### Development Variance Permit

File No. D2017.113-DVP

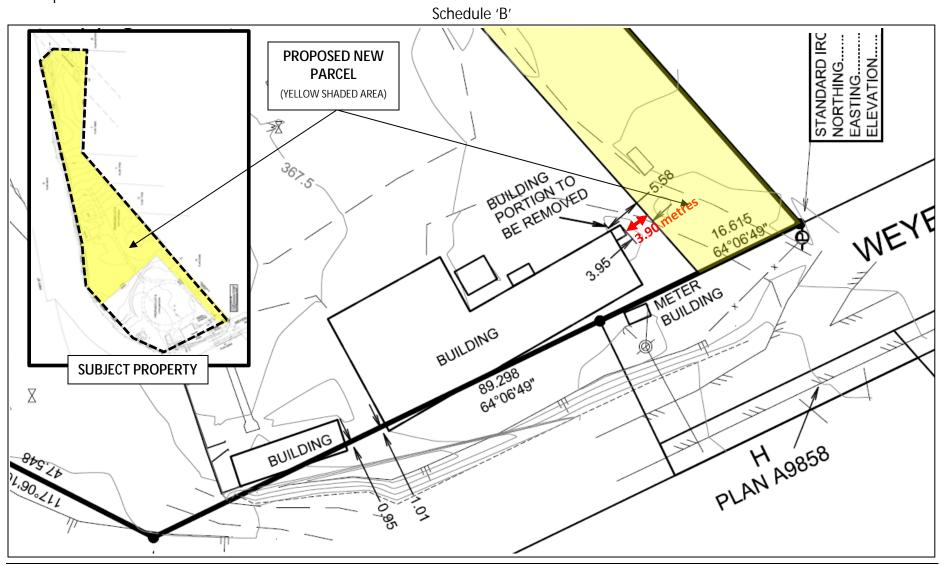


101 Martin St, Penticton, BC, V2A-5J9 Telephone: 250-492-0237 Email: <u>info@rdos.bc.ca</u>

**Development Variance Permit** 



File No. D2017.113-DVP



FROM: B. Newell, Chief Administrative Officer

DATE: October 5, 2017

**RE:** Development Variance Permit Application — Electoral Area "H"

#### Administrative Recommendation:

### THAT the Board of Directors approve Development Variance Permit No. H2017.118–DVP

Purpose:	To allow for the development of a single detached dwelling in front setback.		
Owners:	Skye Thomson	<u>Folio</u> : H-01361.005	
<u>Civic</u> :	276 Link Lake Road	Legal: Lot 1, Plan KAP21263, District Lot 4166, KDYD	
<u>OCP</u> :	Low Density Residential (LR)	Zone: Residential Single Family One (RS1)	
Variance Request: to vary the minimum front parcel line setback from 7.5 metres to 4.0 metres.			

### **Proposed Development:**

The applicant seeks approval to construct a new single detached dwelling to within 4.5 metres of the front parcel line setback when the Residential Single Family One (RS1) Zone otherwise requires a setback of 7.5 metres. The dwelling is proposed to extend approximately 4.0 metres into the SPEA.

In support of the application, the applicant has stated that "the QEP advises not to go into the SPEA and is requesting a front setback variance.... In order to protect the streetscape, trees will be maintained along the roadway. Also, the home will be located down a slope, so it won't be visible from roadway."

### Site Context:

The subject property is approximately 1,347 m<sup>2</sup> in area and is located between the southern shore of Link Lake and the north side of Link Lake Road. There are currently no buildings or structures on the property.

The surrounding pattern of development is generally characterized by similar low density residential development to the south and east and undeveloped Crown lands to the west.

#### Background:

The subject property was created by a plan of subdivision registered with the Land Titles Office on April 1, 1971, and has remained undeveloped since that time (i.e. there are no records of a building permit having been previously issued for this property).

Under the Electoral Area "H" Official Community Plan (OCP) Bylaw No. 2497, 2012, the subject property is designated as Low Density Residential (LR), and is also identified as being within a Watercourse Development Permit (WDP).



Section 22.3.7 Variances to Protect the SPEA states "the Regional District encourages Development Variance Permit (DVP) applications for the relaxation of zoning (parcel line) setbacks on existing small lots in order to reduce impacts and preserve the SPEA."

A Watercourse Development Permit (WDP) application including a *Riparian Area Regulation (RAR) Assessment Report*, prepared by Dwight Shanner, R.P.Bio, of Aarde Environmental Limited and dated September 4, 2017, was been submitted to the Regional District. This RAR Assessment Report establishes a Streamside Protection and Enhancement Area (SPEA) of 30.0 metres, but includes an approximately 54.2 m<sup>2</sup> intrusion into the SPEA by the dwelling and a deck.

Under the Electoral Area "H" Zoning Bylaw No. 2498, 2012, the subject property is zoned Residential Single Family One (RS1), wherein a "single detached dwelling" is a permitted use.

### **Public Process:**

Adjacent property owners will have received notification of this application with written comments regarding the proposal being accepted until the commencement of the regular Board meeting.

### Analysis:

When assessing variance requests a number of factors are generally taken into account and these include the intent of zoning; the presence of any potential limiting physical features on the subject property; established streetscape characteristics; and whether the proposed development will have a detrimental impact upon the amenity of the area and/or adjoining uses.

While development within a front setback is considered to represent poor streetscape design and is generally not supported, Administration also recognises that the OCP encourages the relaxation of front setbacks if this will result in a greater protection of the riparian values.

In this instance, the RAR assessment report completed for this property is recommending that the proposed dwelling be situated within the front setback in order to reduce impact on the 30.0 metre SPEA associated with Link Lake.

While a majority of the dwellings on the north side of Link Lake Road have been situated well away from the front setback, and the placement of the proposed dwelling within the front setback would be uncharacteristic or the area, local topography may mitigate the impact.

For instance, the property slopes away from Link Lake Road and, based upon the submitted site plan, there appears to be 7.0 metre drop in elevation from the constructed road to the proposed footprint of the dwelling.

Yet, the northern elevation of the house is shown as being approximately 5.2 metres in height, increasing a further 1.5 metres (to 6.7 metres) at the southern elevation. As such, while the dwelling will be visible from the Link Lake Road, it will be primarily below the road grade and will not dominate the streetscape.

Conversely, and in order to comply with the front setback requirement, other options are available to the property owner, such as constructing a smaller dwelling unit (NOTE: the current proposal contemplates a footprint of approximately 92 m<sup>2</sup>).

### Alternative:

THAT the Board of Directors deny Development Variance Permit No. H2017.118–DVP.

Respectfully submitted:

*Jimothy Donegan* T. Donegan, Planning Tech.

Endorsed by:

Endorsed by:

C. Garrish, Planning Supervisor B.

Attachments: No. 1 – Site Photos

B. Dollevoet, Dev. Services Manager

Attachment No. 1 – Site Photos



File No: H2017.118-DVP



# **Development Variance Permit**

FILE NO.: H2017.118-DVP

Owner: Skye Thomson P.O. Box 93 Kaleden, BC VOH-1K0

### GENERAL CONDITIONS

- 1. This Development Variance Permit is issued subject to compliance with all of the bylaws of the Regional District of Okanagan-Similkameen applicable thereto, except as specifically varied or supplemented by this Permit.
- 2. The land described shall be developed strictly in accordance with the terms and conditions and provisions of this Permit, and any plans and specifications attached to this Permit that shall form a part thereof.
- 3. Where there is a conflict between the text of the permit and permit drawings or figures, the drawings or figures shall govern the matter.
- 4. This Development Variance Permit is not a Building Permit.

### APPLICABILITY

5. This Development Variance Permit is substantially in accordance with Schedules 'A', 'B' and 'C' and applies to and only to those lands within the Regional District described below, and any and all buildings, structures and other development thereon:

Legal Description:	Lot 1, Plan KAP21263, District Lot 4166, KDYD	
Civic Address:	276 Link Lake Road, Bankeir	
Parcel Identifier (PID):	007-548-435	Folio: H-01361.005

### CONDITIONS OF DEVELOPMENT

- 6. The land specified in Section 5 may be developed in accordance with the following variances to the Electoral Area "H" Zoning Bylaw No. 2498, 2012, in the Regional District of Okanagan-Similkameen:
  - a) The minimum front parcel line setback for a principal building in the Residential Single Family One (RS1) Zone, as prescribed at Section 12.1.5(a)(i), is varied:

- i) from: 7.5 metres.
  - to: 4.5 metres, , as measured to the outermost projection and as shown on Schedule 'B'.

### 7. COVENANT REQUIREMENTS

a) Not Applicable

### 8. SECURITY REQUIREMENTS

a) Not applicable

### 9. EXPIRY OF PERMIT

The development shall be carried out according to the following schedule:


- a) In accordance with Section 504 of the *Local Government Act* and subject to the terms of the permit, if the holder of this permit does not substantially start any construction with respect to which the permit was issued within two (2) years after the date it was issued, the permit lapses.
- b) Lapsed permits cannot be renewed; however, an application for a new development permit can be submitted.

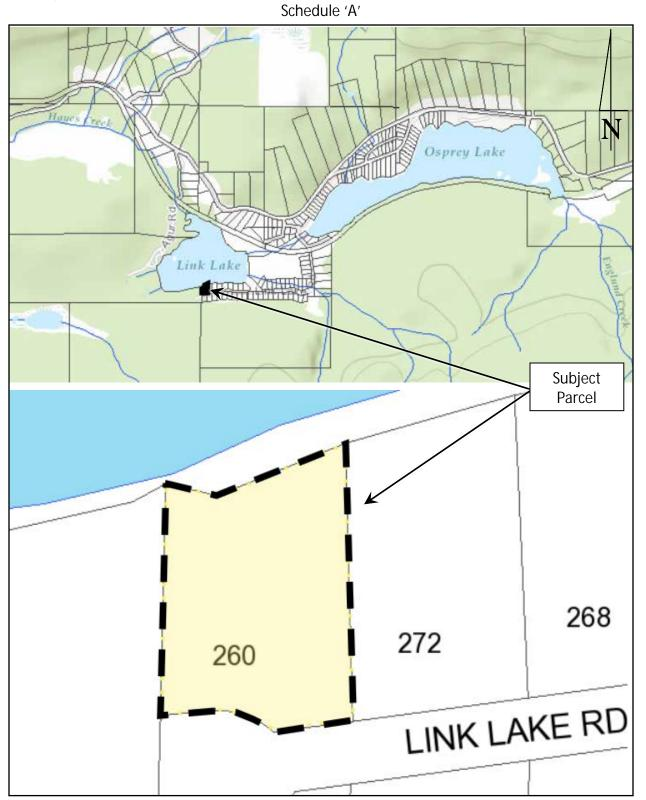
Authorising resolution passed by the Regional Board on \_\_\_\_\_\_, 2017.

B. Newell, Chief Administrative Officer

101 Martin St, Penticton, BC, V2A-5J9 Tel: 250-492-0237 Email: <u>info@rdos.bc.ca</u>

**Development Variance Permit** 



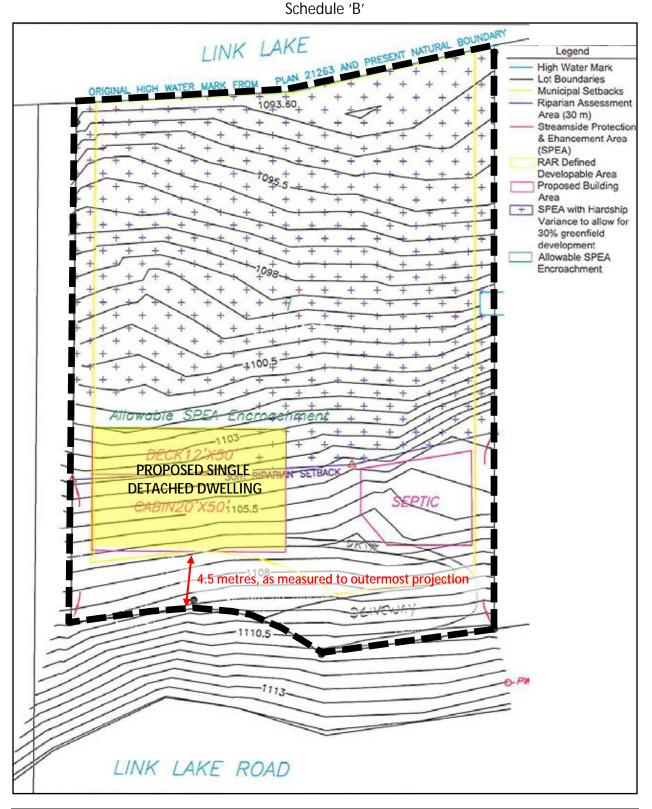


101 Martin St, Penticton, BC, V2A-5J9 Tel: 250-492-0237 Email: <u>info@rdos.bc.ca</u>



**Development Variance Permit** 

#### File No. H2017.118-DVP



101 Martin St, Penticton, BC, V2A-5J9 Tel: 250-492-0237 Email: <u>info@rdos.bc.ca</u>

**Development Variance Permit** 

Schedule 'C' 12 **\_** P4 LIVING ROOM 13'x 20' ...... 10' -----. .. . .... MASTER BEDROOM 3' BEDLOOM 10'x9.25' 12.5'×12' ۵ -----..... ..... .... 111. .... V .. ..... A ... ... F F 18 . 1. 25 BEDROOM 10 \*::\* WALK IN CLOSET 10'x9.25' MAIN BATH ... 7.5'x5" RES 7' 11. .... ..... .... ..... . 26' 13' -11/ × 3 50'

OKANAGAN-SIMILKAMEEN File No. H2017.118-DVP

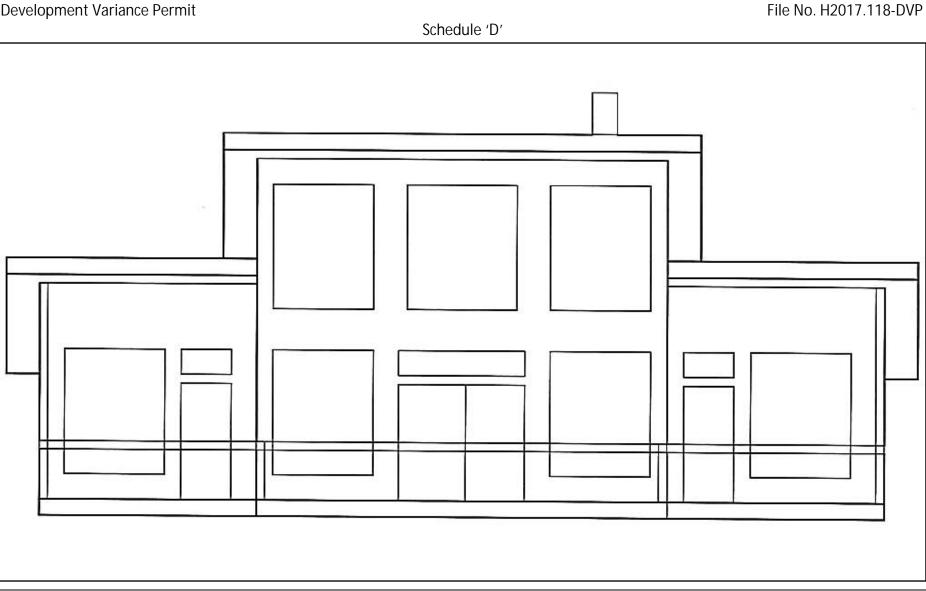


Development Variance Permit No. H2017.118-DVP Page 5 of 7

101 Martin St, Penticton, BC, V2A-5J9 Tel: 250-492-0237 Email: info@rdos.bc.ca

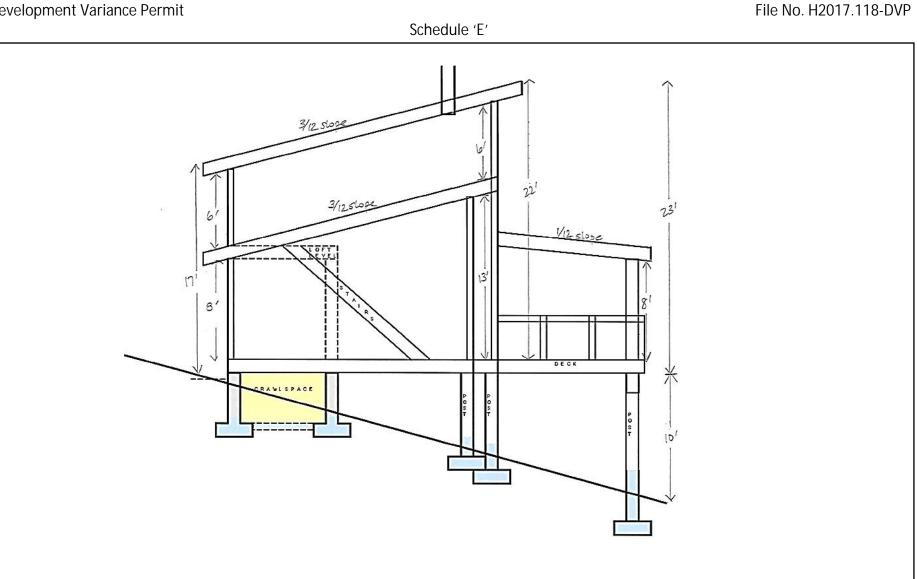
**Development Variance Permit** 

OKANAGAN-

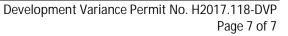


101 Martin St, Penticton, BC, V2A-5J9 Tel: 250-492-0237 Email: info@rdos.bc.ca

**Development Variance Permit** 







### **ADMINISTRATIVE REPORT**

TO: Board of Directors

FROM: B. Newell, Chief Administrative Officer

DATE: October 5, 2017

**RE:** Early Termination of a Land Use Contract – Electoral Area "C"

#### Administrative Recommendation:

THAT Bylaw No. 2452.18, 2017, Electoral Area "C" Official Community Plan Amendment Bylaw and Bylaw No. 2453.31, 2017, Electoral Area "C" Zoning Amendment Bylaw be read a first and second time and proceed to a public hearing;

AND THAT the Board considers the process, as outlined in the report from the Chief Administrative Officer dated October 5, 2017, to be appropriate consultation for the purpose of Section 475 of the *Local Government Act*;

AND THAT, in accordance with Section 477 of the *Local Government Act*, the Board has considered Amendment Bylaw No. 2452.18, 2017, in conjunction with its Financial and applicable Waste Management Plans;

AND THAT the holding of a public hearing be scheduled for the Regional District Board meeting of November 2, 2017;

AND THAT staff give notice of the public hearing in accordance with the requirements of the *Local Government Act*.

Purpose:	To replace Land Use Contract No. L	U-4-C-77 with an Administrative and Institution	onal (AI) Zone.
Owners:	Living Way Christian Centre	Agent: Not applicable	Folio: C-05192.020
<u>Civic</u> :	8127 River Road	Legal: Lot 2, Plan KAP35036, District Lot 245	50S, SDYD
<u>OCP</u> :	Small Holdings (SH)	Proposed OCP: Administrative, Cultural and	Institutional (AI)
Zone:	Not applicable (Land Use Contract)	Proposed Zoning: Administrative and Institu	utional Site Specific (Als)

### **Proposed Development:**

Administration is proposing that the Regional District Board terminate Land Use Contract No. LU-4-C-77 (being Bylaw No. 393) from the the property at 8127 River Road (being Lot 2, Plan KAP35036, District Lot 2450S, SDYD) and to designate and zone the property under the Electoral Area "C" Official Community Plan (OCP) and Zoning Bylaws.

Specifically, it is being proposed to introduce the following land use designation

- Administrative, Cultural and Institutional (AI) designation under the Electoral Area "C" Official Community Plan Bylaw No. 2452, 2008; and
- Administrative and Institutional Site Specific (Als) Zone under the Electoral Area "C" Zoning Bylaw No. 2453, 2008.



The purpose of the proposed site specific regulation is to ensure the proposed new AI Zone closely approximates the provisions of LUC No. LU-4-C-77 (see Attachment No. 2).

### Site Context:

The subject property is approximately 2.03 ha in area and is situated on the south side of River Road, approximately 370 metres north of its intersection with Highway 97 and is understood to be comprised of a church and a accessory (detached) dwelling unit.

The surrounding pattern of development is generally characterised by agricultural properties in the Agricultural Land Reserve (ALR) to the west and Osoyoos Indian Band (OIB) lands – including the Band's industrial park – to the east.

### Background:

The current boundaries of the subject property were established by a subdivision deposited at the Land Titles Office in Kamloops on October 25, 1984, and available Regional District records indicate that Building Permit applications for an addition to a church (1988), single family dwelling (1993) and the placement of a portable building were previously issued in 2009.

At its meeting of June 22, 1978, the Regional District Board adopted Bylaw No. 393, which introduced LUC No. LU-4-C-77 in order to facilitate the development of the subject property for the purposes of a "Christian Youth Centre" (aka Antioch Bible Fellowship).

At its meeting of July 23, 1981, the Board resolved (No. B442/81) to support an amendment to LU-4-C-77 in order to allow for the subdivision of the property so that a parcel (i.e. 8075 River Road) could be created and sold to a member of the Fellowship for agricultural purposes.

LU-4-C-77 was further amended in 1995 in order to allow the development of a single detached dwelling at 8075 River Road and to clarify the range of uses permitted at 8127 River Road (by adding a "church" and a "private Christian school with a limited enrollment of 65 students").

Under the Electoral Area "C" OCP Bylaw No. 2452, 2008, the subject property is designated as Small Holdings (SH), is subject to an Environmentally Sensitive Development Permit (ESDP) Area designation and is also within the floodplain associated with the Okanagan River Channel.

In 2014, the provincial government amended the *Local Government Act* in order that all remaining land use contracts will automatically be terminated, and shall be deemed to be discharged from the title of the applicable parcel by June 30, 2024.

Section (547) of the Act allows the Regional District to terminate, by bylaw, a Land Use Contract prior to 2024 provided it does so in accordance with the standard procedures for amending a land use bylaw (i.e. public hearing). Importantly, the provisions of any new zoning applied to a property currently subject to a LUC will not come into effect for one (1) year following adoption.

### **Referrals:**

Approval from the Ministry of Transportation and Infrastructure (MoTI) is required as the proposal is situated within 800 metres of a controlled area (i.e. Highway 97).

Pursuant to Section 476 of the *Local Government Act*, the Regional District must consult with the relevant School District when proposing to amend an OCP for an area that includes the whole or any

part of that School District. In this instance, School District No. 53 has been made aware of the proposed amendment bylaw.

Pursuant to Section 477 of the *Local Government Act*, after first reading the Regional Board must consider the proposed OCP amendment in conjunction with Regional District's current financial and waste management plans. The proposed OCP amendment has been reviewed by the Public Works Department and Finance Department, and it has been determined that the proposed bylaw is consistent with RDOS's current waste management plan and financial plan.

### Public Process:

At its meeting of September 19, 2017, the Electoral Area "C" Advisory Planning Commission (APC) was scheduled to consider the proposed amendments but failed to achieve a quorum.

A Public Information Meeting was held ahead of the APC meeting on September 19, 2017, and was attended by approximately 22 members of the public (8 of whom were attending for this proposal, and the remaining 14 for a separate rezoning application).

Administration recommends that the proposed consideration by the APC, the public information meeting as well as formal referral to the agencies listed at Attachment No.1 should be considered appropriate consultation for the purpose of Section 475 of the *Local Government Act*. As such, this process is seen to be sufficiently early and does not need to be further ongoing consultation.

Agency comments have been received from the Ministry of Forests, Lands and Natural Resource Operations (Ecosystems Section), Agricultural Land Commission (ALC) and FortisBC (Electric) and these are included as a separate item on the Board Agenda.

### Analysis:

Administration considers that the principal challenge associated with the termination of a Land Use Contract is going to be the transition of a parcel into the zoning bylaw, given its use under the provisions of the LUC may be completely incongruous with available zonings.

In resolving this, two options are seen to be available and these include:

- 1. recreating the provisions of the LUC in the form of a new zone; or
- 2. applying an existing zone, which *may* result in the use of the land becoming lawfully nonconforming use under section 911 of the *Local Government Act*.

In this instance, Administration believes this question can best be resolved through the introduction of a site specific Administrative and Institutional (AI) Zone that generally recreates the same regulations as currently contained within LUC No. LU-4-C-77.

The intent of the AI designation and zoning is to accommodate "public, non-profit or utility uses" such as schools, recreation facilities, community centres, fire halls, libraries, post offices, and churches.

For reference purposes, a summary comparison of LU-4-C-77 versus the proposed AIs Zone is included at Attachment No. 2.

### Alternatives:

.1 THAT Bylaw No. 2452.18, 2017, Electoral Area "C" Official Community Plan Amendment Bylaw and Bylaw No. 2453.31, 2017, Electoral Area "C" Zoning Amendment Bylaw be denied; OR

.2 THAT Bylaw No. 2452.18, 2017, Electoral Area "C" Official Community Plan Amendment Bylaw and Bylaw No. 2453.31, 2017, Electoral Area "C" Zoning Amendment Bylaw be read a first and second time and proceed to public hearing;

AND THAT the holding of the public hearing be delegated to Director Schafer or delegate;

AND THAT staff schedule the date, time, and place of the public hearing in consultation with Director Schafer;

AND THAT staff give notice of the public hearing in accordance with the requirements of the *Local Government Act*.

Respectfully submitted:

C. Garrish, Planning Supervisor

Endorsed by:

B. Dollevoet, Development Services Manager

Attachments:

No. 1 – Agency Referral List

No. 2 – Summary comparison of LU-4-C-77 & Proposed Als Zone

No. 3 – Site Photo (Google Streetview)

### Attachment No. 1 – Agency Referral List

Referrals to be sent to the following agencies as highlighted with a **b**, prior to the Board considering first reading of Amendment Bylaw No. 2452.18, 2017.

þ	Agricultural Land Commission (ALC)	Ο	Kootenay Boundary Regional District
Þ	Interior Health Authority (IHA)	0	City of Penticton
þ	Ministry of Agriculture	0	District of Summerland
ο	Ministry of Energy & Mines	0	Town of Oliver
0	Ministry of Community, Sport and Cultural Development	0	Town of Osoyoos
þ	Ministry of Environment	0	Town of Princeton
0	Ministry of Forest, Lands & Natural Resource Operations	0	Village of Keremeos
þ	Ministry of Jobs, Tourism and Innovation	0	Okanagan Nation Alliance (ONA)
0	Ministry of Transportation and Infrastructure	0	Penticton Indian Band (PIB)
ο	Integrated Land Management Bureau	þ	Osoyoos Indian Band (OIB)
ο	BC Parks	0	Upper Similkameen Indian Bands (USIB)
þ	School District #53 (Okanagan Similkameen)	0	Lower Similkameen Indian Bands (LSIB)
ο	School District #58 (Nicola Similkameen)	0	Environment Canada
ο	School District #67 (Okanagan Skaha)	0	Fisheries and Oceans Canada
ο	Central Okanagan Regional District	þ	Archaeology Branch
þ	Fortis	0	Westbank First Nation

Land Use Contract LU- <u>04-C</u>	
Permitted	Permitted Uses:
Uses:	Principal uses:
a) church;	a) churches;
b) private	b) educational facility for a maximum of 65 students;
Christian	c) single detached dwelling;
school,	Secondary uses:
with a limited	d) agriculture;
enrollment	e) home occupation;
of 65	f) accessory buildings and structures.
students;	
c) one	
combinatio	
n eight- bedroom	
student	
residence	
and	
communal	
hall which	
includes a gymnasium	
room and a	
gathering	
room;	
d) one single	
family	
residence;	
e) agriculture;	
f) home	
occupation; and	
g) accessory	
buildings	
and	
structures.	
Minimum	Minimum Parcel Size:
Parcel Size:	2.0 ha
Not applicable	
Minimum	Minimum Parcel Width:
Parcel Width:	30.0 metres

### Attachment No. 2 – Summary comparison of LU-4-C-77 & Proposed Als Zone

Not applicable         Maximum         Maximum Number of Dwellings Per Parcel:           Number of overlings Per Parcel:         one (1) dwelling per parcel         one (1) dwelling per parcel           Owellings Per Parcel:         one (1) dwelling per parcel         one (1) dwelling per parcel           Minimum Ketbacks:         Principal buildings:         Principal buildings:           No building Ashall be vithin Ashall be vithin Ashall be within Ashall be within Ashall be within 10;         Principal parcel line: 7.5 m           No building housing livestock shall be within 12.19 m of a property line:         Asimum Height:           Maximum Keceed a height of 15.0 metres:         No building or structure shall exceed a height of 15.0 metres:           No building shall exceed a height of 15.0 metres:         No building or structure shall exceed a height of 15.0 metres:           No building shall exceed a height of 15.0 metres:         No building or structure shall exceed a height of 15.0 metres:           No building shall exceed a height of 15.0 metres:         No building or structure shall exceed a height of 15.0 metres:           No building shall exceed a height of 15.0 metres:         No building or structure shall exceed a height of 15.0 metres:           No building or structure shall exceed a height of 15.0 metres:         How building or structure shall exceed a height of 15.0 metres:           No for the for the parcel Coverage:         40%         How building or structure shall exceed a height of 15.0		
Number of Dwellings Per Parcel       one (1) dwelling per parcel         One (1) dwelling welling       one (1) dwelling per parcel         Minimum Setbacks:       Principal buildings:         No building housing       i) Front parcel line: 7.5 m         ii) Rear parcel line: 7.5 m         iii) Exterior side parcel line: 4.5 m         iv) Interior side parcel line: 4.5 m         vo building housing         ivestock shall be within         12.19 m of a property line.         No building or structure shall exceed a height of 15.0 metres:         No building or structure shall exceed a height of 15.0 metres:         No building unit exceed a height of 15.0 metres:         No building unit exceed a height of 15.0 metres:         No building unit exceed height of thirty (30) feet.         Maximum Parcel Coverage:         40%	Not applicable	
Dwellings Per Parcel:       Amount of y anothing per parcel         One (1)       Minimum         Minimum Setbacks:       Principal buildings:         No building shall be       i)         ii) Rear parcel line:       7.5 m         located within       I. Rear parcel line:       7.5 m         iii) Exterior side parcel line:       4.5 m         volusing livestock shall be       vi) Interior side parcel line:       4.5 m         No building huiding roperty line:       Naximum Height:       No building or structure shall exceed a height of 15.0 metres;         No building shall exceed a height of fifty (50) feet, wold willing unit exceed a height of thirty (30) feet.       Maximum Parcel Coverage:         Maximum Maximum Parcel Coverage:       40%       Maximum Parcel Coverage:	Maximum	Maximum Number of Dwellings Per Parcel:
Parcel:       one (1)         dwelling       Minimum Setbacks:         Principal buildings:       Principal buildings:         No building       1)       Front parcel line:       7.5 m         shall be       ii)       Rear parcel line:       7.5 m         iii) Exterior side parcel line:       4.5 m       4.5 m         voising       iv)       Interior side parcel line:       4.5 m         ivoising       ivoising       Interior side parcel line:       4.5 m         voising       No building       No building       No building         housing       No building       No building       No building         housing       No building       No building or structure shall exceed a height of 15.0 metres:         No building       No building or structure shall exceed a height of 15.0 metres:         No building or structure shall exceed a height of 15.0 metres:       No building or structure shall exceed a height of 15.0 metres:         No building or structure shall exceed a height of fit/vit/vit/vit/vit/vit/vit/vit/vit/vit/v		one (1) dwelling per parcel
one dwellingMinimum Setbacks: Principal buildings: No building 	-	
dwelling       Immum Setbacks:         No       Buildings:         No       Principal building:         No       Principal building:         No       Principal building:         No       Principal building:         No       Exterior side parcel line:       4.5 m         Property line:       Principal building:         Maximum Height:       No building or structure shall exceed a height of 15.0 metres;         No building shall exceed a height of fifty (50) feet, except that in no case shall a height of fifty (30) feet, is parcel coverage:       How         Maximum Parcel Coverage:       How		
Minimum Setbacks:       Minimum Setbacks:         No       building shall       Principal buildings:         10       Front parcel line:       7.5 m         10       Rear parcel line:       7.5 m         10       Rear parcel line:       7.5 m         10       Rear parcel line:       4.5 m         11       Exterior side parcel line:       4.5 m         12       19 m of a property line.       Maximum         Maximum Height:       Maximum Height:       No building or structure shall exceed a height of 15.0 metres:         No building shall exceed a height of fifty (50) feet, except that in no case shall a dwelling unit exceed a height of thirty (30) feet.       Maximum Parcel Coverage:         Maximum Coverage:       Maximum       Maximum		
Setbacks:       Principal buildings:         No       building         Shall obe       Principal buildings:         A5 m of a       Principal celline:         A5 m of a       Principal celline:         No       building         No       building or structure shall exceed a height of 15.0 metres:         No       building or structure shall exceed a height of 15.0 metres:         No       building or structure shall exceed a height of 15.0 metres:         No building unit exceed a height of thirty       strue         shall exceed a height of thirty       strue         strue       building or structure shall exceed a height of 15.0 metres:         No       building or structure shall exceed a height of 15.0 metres:         No       building or strue         Barcel       Strue		
No building shall be located within 4.5 m of a property line:       Front parcel line:       7.5 m         ii) Rear parcel line:       7.5 m         wiii) Exterior side parcel line:       4.5 m         v) Interior side parcel line:       4.5 m         vi) Interior side parcel line:       4.5 m         within       1         12.19 m of a property line.       Maximum Height:         Maximum height:       Maximum Height:         No building shall exceed a height of fifty (50) feet,       No building or structure shall exceed a height of 15.0 metres;         No building unit exceept that in no case shall a height of fifty (30) feet.       Maximum Parcel Coverage: 40%		
shall       be located within 4.5 m of a property line;       i)       Rear parcel line:       7.5 m         No       building housing livestock shall be within 12.19 m of a property line.       Interior side parcel line:       4.5 m         Maximum Height:       Maximum Height:       No building or structure shall exceed a height of 15.0 metres;         No       building or structure shall exceed a height of 15.0 metres;         No       building or structure shall exceed a height of 15.0 metres;         No       building or structure shall exceed a height of 15.0 metres;         No       building or structure shall exceed a height of 15.0 metres;         No       building or structure shall exceed a height of 15.0 metres;         No       building or structure shall exceed a height of 15.0 metres;         No       building or structure shall exceed a height of 15.0 metres;         No       building or structure shall exceed a height of 15.0 metres;         No       building or structure shall exceed a height of 15.0 metres;         Maximum (30) feet.       Maximum Aveline         Maximum Coverage:       Maximum Aveline         Maximum Coverage:       Maximum Aveline		
located within       ii)       Exterior side parcel line:       1.5 m         4.5 m of a property line:       iv)       Interior side parcel line:       4.5 m         No building housing livestock shall be within       interior side parcel line:       4.5 m         12.19 m of a property line:       Maximum Height:       No building or structure shall exceed a height of 15.0 metres;         No building shall exceed a height of fifty (50) feet, except that in no case shall a height of thirty (30) feet.       Maximum Parcel Coverage:         Maximum Parcel       Maximum Parcel Coverage:       40%	•	
4.5 m of a property line;       ii)       Exterior side parcel line:       4.5 m         No building housing livestock shall be within 12.19 m of a property line.       iv)       iv)       iv)         Maximum Height:       Maximum Height:       No building or structure shall exceed a height of 15.0 metres;         No building shall exceed a height of fifty of fifty (50) feet, except that in no case shall a dwelling unit exceed a height of thirty (30) feet.       Maximum Parcel Coverage:         Maximum Parcel Coverage:       Maximum Parcel Coverage:       4.5 m		
property line;       No building         No building       hight of a property line.         Maximum       Maximum Height:         No building shall exceed a height of 15.0 metres;         No building shall exceed a height of fifty (50) feet, except that in no case shall a dwelling unit exceed a height of thirty (30) feet.         Maximum       Maximum Parcel Coverage:         Maximum       Maximum Parcel Coverage:		
housing livestock shall be within 12.19 m of a property line.Maximum Height: No building or structure shall exceed a height of 15.0 metres; No building or structure shall exceed a height o	property line;	IV) Interior side parcei line: 4.5 m
livestock shall be within 12.19 m of a property line.Maximum Height: No building or structure shall exceed a height of 15.0 metres;Maximum Height: No building shall exceed a height of fifty (50) feet, except that in no case shall a dwelling unit exceed a height of thirty (30) feet.Maximum Parcel Coverage: 40%Maximum Parcel Coverage:Maximum Parcel Coverage: 40%	0	
be within       12.19 m of a         property line.       Maximum         Height:       Maximum Height:         No building       No building or structure shall exceed a height of 15.0 metres;         Shall exceed a       height of fifty         (50) feet,       except that in         exceed a       height of thirty         (30) feet.       Maximum Parcel Coverage:         Maximum       Maximum Parcel Coverage:	0	
12.19 m of a property line.Maximum Height: No building or structure shall exceed a height of 15.0 metres;Nobuilding shall exceed a height of fifty (50) feet, except that in no case shall a dwelling unit exceed a a height of thirty (30) feet.Maximum Parcel Coverage: 40%Maximum Parcel Coverage:Maximum Parcel Coverage:		
property line.Maximum Height: No building or structure shall exceed a height of 15.0 metres;No building shall exceed a height of fifty (50) feet, except that in no case shall a dwelling unit exceed a a height of thirty (30) feet.Maximum Parcel Coverage: 40%Maximum Parcel Coverage:Maximum Parcel Coverage:		
Maximum       Maximum Height:         No       building         shall exceed a       height of fifty         (50)       feet,         except that in       no case shall a         dwelling unit       exceed a         height of thirty       (30) feet.         Maximum       Maximum Parcel Coverage:         40%       Coverage:		
Height:No building or structure shall exceed a height of 15.0 metres;No building shall exceed a height of fifty (50) feet, except that in no case shall a dwelling unit exceed a height of thirty (30) feet.No building or structure shall exceed a height of 15.0 metres;Maximum Parcel Coverage:Maximum Parcel Coverage: 40%		Maximum Height
Nobuilding shall exceed a height of fifty (50) feet, except that in no case shall a dwelling unit exceed a height of thirty (30) feet.Image: Comparison of the		
shall exceed a       height of fifty         height of fifty       (50) feet,         except that in       no case shall a         dwelling unit       exceed a         height of thirty       (30) feet.         Maximum       Maximum Parcel Coverage:         Parcel       40%		
(50) feet, except that in no case shall a dwelling unit exceed a height of thirty (30) feet	0	
except that in   no case shall a   dwelling unit   exceed a   height of thirty   (30) feet.     Maximum   Parcel   40%		
no case shall a		
dwelling unit exceed a height of thirty (30) feet.     Hatimum Parcel Coverage: 40%       Maximum Parcel Coverage: 40%		
exceedaheight of thirty (30) feet.Maximum Parcel Coverage:Maximum Parcel Coverage:Maximum Parcel Coverage:		
height of thirty (30) feet.Maximum Parcel Coverage:Maximum Parcel Coverage:Maximum Parcel Coverage:	•	
(30) feet.       Maximum Parcel Coverage:       Maximum Parcel Coverage: 40%		
Parcel 40% Coverage:		
Coverage:	Maximum	Maximum Parcel Coverage:
		40%
30%		
	30%	I



Attachment No. 3 – Site Photo (Google Streetview)

BYLAW NO. 2452.18

#### **REGIONAL DISTRICT OF OKANAGAN-SIMILKAMEEN**

### BYLAW NO. 2452.18, 2017

### A Bylaw to amend the Electoral Area "C" Official Community Plan Bylaw No. 2452, 2008

The REGIONAL BOARD of the Regional District of Okanagan-Similkameen in open meeting assembled, ENACTS as follows:

- 1. This Bylaw may be cited for all purposes as the "Electoral Area "C" Oliver Rural Official Community Plan Amendment Bylaw No. 2452.18, 2017."
- The Official Community Plan Bylaw Map, being Schedule 'B' of the Electoral Area "C" Official Community Plan Bylaw No. 2452, 2008, is amended by changing land use designation on the land described as Lot 2, Plan KAP35036, District Lot 2450S, SDYD, and shown shaded yellow on Schedule 'A', which forms part of this Bylaw, from Small Holdings (SH) to Administrative, Cultural and Institutional (AI).

READ A FIRST AND SECOND TIME this \_\_\_\_\_ day of \_\_\_\_\_, 2017.

PUBLIC HEARING held on this \_\_\_\_\_ day of \_\_\_\_\_, 2017.

READ A THIRD TIME this \_\_\_\_\_ day of \_\_\_\_\_, 2017.

ADOPTED this this \_\_\_\_\_ day of \_\_\_\_\_, 2017.

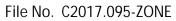
Board Chair

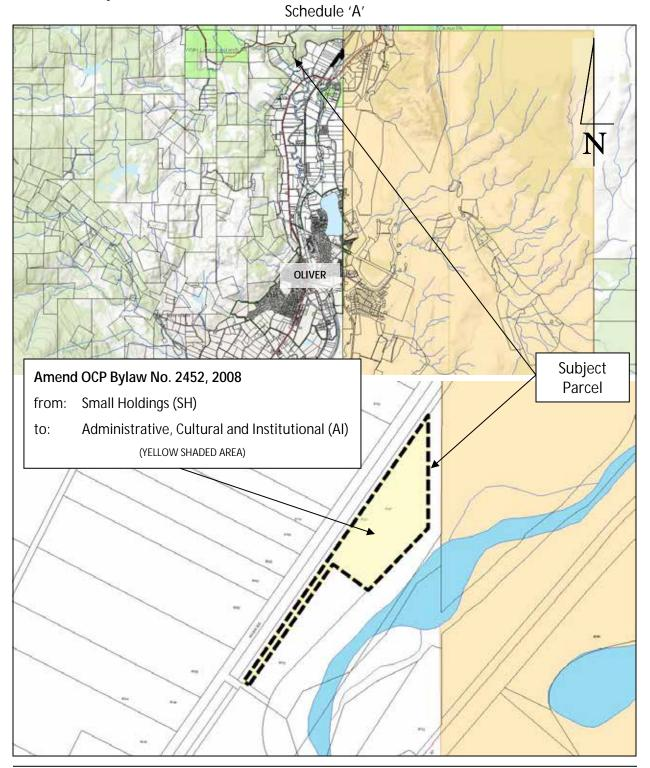
Corporate Officer

101 Martin St, Penticton, BC, V2A-5J9 Tel: 250-492-0237 Email: <u>info@rdos.bc.ca</u>



Amendment Bylaw No. 2452.18, 2017





BYLAW NO. 2453.31

### **REGIONAL DISTRICT OF OKANAGAN-SIMILKAMEEN**

### BYLAW NO. 2453.31, 2017

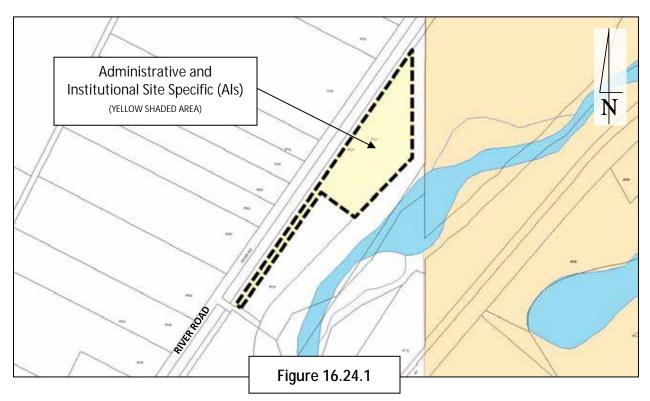
# A Bylaw to terminate Land Use Contract No. LU-4-C-77 and to amend the Electoral Area "C" Zoning Bylaw No. 2453, 2008

WHEREAS pursuant to s. 548 of the *Local Government Act*, a local government may, by bylaw, terminate a land use contract that applies to land within the jurisdiction of the local government;

The REGIONAL BOARD of the Regional District of Okanagan-Similkameen in open meeting assembled, ENACTS as follows:

- 1. This Bylaw may be cited for all purposes as the "Electoral Area "C" Antioch Bible Fellowship Land Use Contract LU-4-C-77 Termination and Zoning Amendment Bylaw No. 2453.31, 2017."
- 2. The Land Use Contract No. LU-4-C-77, registered in the Kamloops Land Title Office under charge number N43718 against title to the land described as Lot 2, Plan KAP35036, District Lot 2450S, SDYD, and shown shaded yellow on the attached Schedule 'A' (which forms part of this Bylaw), is terminated.
- 3. The land described as Lot 2, Plan KAP35036, District Lot 2450S, SDYD, and shown shaded yellow on the attached Schedule 'A' (which forms part of this Bylaw) is zoned Administrative and Institutional Site Specific (Als) in Regional District Okanagan-Similkameen, Electoral Area "C" Zoning Bylaw No. 2453, 2008 and the Zoning Map, being Schedule '2' of the Electoral Area "C" Zoning Bylaw No. 2453, 2008, is amended accordingly.
- 4. The Electoral Area "C" Zoning Bylaw No. 2453, 2008, is amended by:
  - i) amending section following 16.24.1 under Section 16.42 (Site Specific Administrative and Institutional (AI) Provisions) with the following:
    - .1 in the case of land described as Lot 2, Plan KAP35036, District Lot 2450S, SDYD, and shown shaded yellow on Figure 16.24.1:
      - a) the following principal uses and no others shall be permitted on the land:

- i) churches;
- ii) educational facility for a maximum of 65 students; and
- iii) single detached dwelling.
- b) the following accessory uses and no others shall be permitted on the land:
  - i) agriculture, subject to Section 7.23;
  - ii) home occupations, subject to Section 7.17; and
  - iii) accessory buildings and structures, subject to Section 7.13.
- c) despite Section 15.1.3, the minimum parcel size shall be 2.0 ha.
- d) the maximum number of dwellings permitted per parcel shall be one (1) principal dwelling unit.
- e) despite Section 9.6 (Off-Street Parking and Loading), 40 off-street parking stall shall be provided on the site for a church use.



5. This Bylaw shall come into force on the day that is one year and one day after the date this Bylaw is adopted.

READ A FIRST AND SECOND TIME this \_\_\_\_\_ day of \_\_\_\_\_, 2017.

PUBLIC HEARING held on this \_\_\_\_\_ day of \_\_\_\_\_, 2017.

READ A THIRD TIME this \_\_\_\_\_ day of \_\_\_\_\_, 2017.

I hereby certify the foregoing to be a true and correct copy of the "Electoral Area "C" Antioch Bible Fellowship Land Use Contract LU-4-C-77 Termination and Zoning Amendment Bylaw No. 2453.31, 2017" as read a Third time by the Regional Board on this \_\_\_\_day of \_\_\_\_, 2017.

Dated at Penticton, BC this \_\_\_ day of \_\_\_\_, 2017.

Corporate Officer

Approved pursuant to section 52(3)(a) of the *Transportation Act* this \_\_\_\_\_ day of \_\_\_\_\_, 2017.

Approved pursuant to Section 546(4) of the *Local Government Act* this \_\_\_\_\_ day of \_\_\_\_\_, 2017.

ADOPTED this \_\_\_\_\_ day of \_\_\_\_\_, 2017.

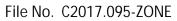
Board Chair

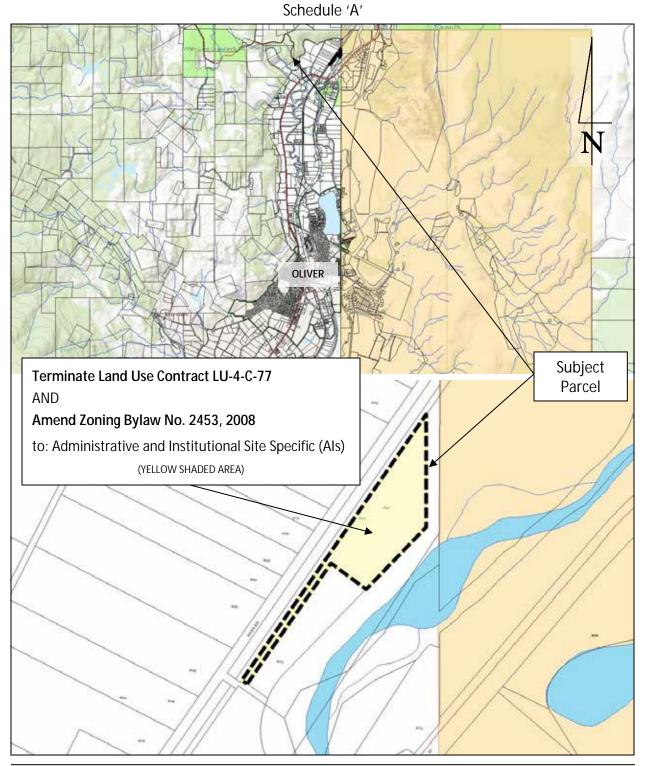
Corporate Officer

101 Martin St, Penticton, BC, V2A-5J9 Tel: 250-492-0237 Email: <u>info@rdos.bc.ca</u>



Amendment Bylaw No. 2453.31, 2017







Ministry of Transportation and Infrastructure

Your File #: C2017.095-ZONE -LU4-C077 eDAS File #: 2017-05230 September 11, 2017

Page 1 of

#### Regional District Okanagan-Similkameen 101 Martin Street Penticton, BC V2A 5J9

Attention: Lauri Feindell

#### Re: Proposed Text Amendment Bylaw 2453.31, 2017 for: Lot A, District Lot 2450S, SDYD, Plan KAP35036 8127 River Road, Oliver, BC

Preliminary Approval is granted for the rezoning for one year pursuant to section 52(3)(a) of the *Transportation Act* and not pursuant to Section 546(4), as this bylaw proposal is an Early Termination.

Could you kindly affix a space for the Ministry to sign pursuant to Section 52(3)(a).

If you have any questions please feel free to call Rob Bitte at (250) 490-2280. Yours truly,

H1183P-eDAS (2009/02)

Rob Bitte District Development Technician

Local District Address	



#### Lauri Feindell

From: Sent: To: Cc: Subject: Cooper, Diana FLNR:EX <Diana.Cooper@gov.bc.ca> September 21, 2017 10:19 AM Planning Lauri Feindell RE: Bylaw Referral C2017.095-ZONE

Hello RDOS planners,

Apologies for the late response.

Thank you for your referral C2017.095-ZONE, regarding 8127 River Road in Oliver, PID 002910039, L 2 DL 2450S SIMILKAMEEN DIVISION YALE DISTRICT PL 35036. According to Provincial records there are no known archaeological sites recorded on the subject property. However, archaeological potential modeling for the area indicates there is the possibility for unknown/unrecorded archaeological sites to exist on the property.

Archaeological sites (both recorded and unrecorded, disturbed and intact) are protected under the *Heritage Conservation Act* and must not be altered or damaged without a permit from the Archaeology Branch.

Prior to any land alterations (*e.g.*, addition to home, property redevelopment, extensive landscaping, service installation), an Eligible Consulting Archaeologist should be contacted to review the proposed activities and, where warranted, conduct a walk over and/or detailed study of the property to determine whether the work may impact protected archaeological materials. An Eligible Consulting Archaeologist is one who is able to hold a Provincial heritage permit that allows them to conduct archaeological studies. Ask an archaeologist if he or she can hold a permit, and contact the Archaeology Branch (250-953-3334) to verify an archaeologist's eligibility. Consulting archaeologists can be contacted through the BC Association of Professional Archaeologists (<u>www.bcapa.ca</u>) or through local directories.

If the archaeologist determines that development activities will not impact any archaeological deposits, then a permit is not required. Occupying an existing dwelling or building without any land alterations does not require archaeological study or permitting.

In the absence of a confirmed archaeological site, the Archaeology Branch cannot require the proponent to conduct an archaeological study or obtain a permit prior to development. In this instance it is a risk management decision for the proponent.

If any land-altering development is planned and proponents choose not to contact an archaeologist prior to development, owners and operators should be notified that if an archaeological site is encountered during development, activities **must** be halted and the Archaeology Branch contacted at 250-953-3334 for direction. If an archaeological site is encountered during development and the appropriate permits are not in place, proponents will be in contravention of the *Heritage Conservation Act* and likely experience development delays while the appropriate permits are obtained.

Please review the screenshot of the property below (outlined in yellow) in relation to the archaeological potential (brown/orange areas). If this does not represent the property listed in the data request please contact me.

Kind regards,

Diana

	010652842 006265076
	0/0602909
(011250739	
011250721	
001978152	
8308420	004258451 002910039 004256527
544100 / 1	
2	002895650
	02910012
	0111101008
	\12 <u>88899</u> 08

Diana Cooper | Archaeologist/Archaeological Site Inventory Information and Data Administrator

Archaeology Branch | Ministry of Forests, Lands, Natural Resource Operations and Rural Development Unit 3 – 1250 Quadra Street, Victoria, BC V8W2K7 | PO Box 9816 Stn Prov Govt, Victoria BC V8W9W3 Phone: 250-953-3343 | Fax: 250-953-3340 | Website: <u>http://www.for.gov.bc.ca/archaeology/</u>

From: Lauri Feindell [mailto:lfeindell@rdos.bc.ca]
Sent: Friday, August 18, 2017 2:58 PM
To: HBE@interiorhealth.ca; 'fbclands@fortisbc.com'; mbjerkan@sd53.bc.ca; Pellett, Tony ALC:EX; Referral Apps REG8
FLNR:EX; Cooper, Diana FLNR:EX
Cc: Christopher Garrish
Subject: Bylaw Referral C2017.095-ZONE

Re: Bylaw Referral Legal: Lot A, Plan KAp35036, DL2450S, SDYD



 From:
 Himmat Sarkaria

 To:
 Christopher Garrish

 Subject:
 C2017.095-ZONE

 Date:
 September 11, 2017 6:48:34 PM

#### Hello Mr. Garrish,

I have received the letter in regards to the "Early Termination" of Land Use Contract No. LU-4-C-77 - 8127 River Road. My family owns the property at 8102 Highway 97. I or any of my family member cannot attend the meeting on September 19 but we would like to convey that we don't have any objections to the proposed amendment.

Kind Regards, Himmat Sarkaria



September 11, 2017

File: 58000-20/2017084 Your File: C2017.095-ZONE

Regional District of Okanagan-Similkameen 101 Martin Street Penticton BC V2A 5J9

Attention: Christopher Garrish, Planning Supervisor, planning@rdos.bc.ca

Re: Bylaw Referral (C2017.095-Zone) Lot A, Plan KAp35036, DL2450S, SDYD, 8127 River Road, Oliver, B.C. Bylaw # 2452.18 & 2453.31

The Ecosystems Section of the Ministry of Forests, Lands, and Natural Resource Operations (FLNR) has reviewed the above noted referral and believes that our interests are unaffected by the proposal providing;

 The area in question continues to be subject to an Environmentally Sensitive Development Permit Area designation under the AL zoning.

If we are not correct in this assumption please contact the undersigned at <u>Brian.Robertson@gov.bc.ca</u> or 250-558-1721 as soon as possible as this may cause us to alter our response.

Sincerely,

Brian Robertson Ecosystem Officer

BR/cl

Resource Management Thompson Okanagan Region 102 Industrial Place Penticton, BC V2A 7C8



From:	Danielson, Steven <steven.danielson@fortisbc.com></steven.danielson@fortisbc.com>
Sent:	September 1, 2017 1:53 PM
To:	Planning
Subject:	River Rd, 8127 Oliver (C2017.095-ZONE)

With respect to the above noted file,

There are FortisBC Inc (Electric) ("FBC(E)") primary distribution facilities along River Road. The applicant is responsible for costs associated with any change to the subject property's existing service, if any, as well as the provision of appropriate land rights where required.

For more information, please refer to FBC(E)'s overhead and underground design requirements:

FortisBC Overhead Design Requirements http://fortisbc.com/ServiceMeterGuide

FortisBC Underground Design Specification http://www.fortisbc.com/InstallGuide

In order to initiate the design process, the customer must call 1-866-4FORTIS (1-866-436-7847). Please have the following information available in order for FBC(E) to set up the file when you call.

- Electrician's Name and Phone number
- FortisBC Total Connected Load Form
- Other technical information relative to electrical servicing

Otherwise, FBC(E) has no concerns with this circulation.

It should be noted that additional land rights issues may arise from the design process but can be dealt with at that time, prior to construction.

If you have any questions or comments, please contact me at your convenience.

Best Regards,

Steven Danielson, Contract Land Agent for:

Nicholas Mirsky, B.Comm., AACI, P.App. Supervisor | Property Services | FortisBC Inc.

2850 Benvoulin Rd Kelowna, BC V1W 2E3 Office: 250.469.8033 Mobile: 250.718.9398 Fax: 1.866.636.6171 nicholas.mirsky@fortisbc.com

FORTISBC

To: Subject: Pellett, Tony ALC:EX RE: Bylaw Referral C2017.095-ZONE

From: Pellett, Tony ALC:EX [mailto:Tony.Pellett@gov.bc.ca] Sent: August 18, 2017 3:28 PM To: Lauri Feindell <lfeindell@rdos.bc.ca> Cc: Christopher Garrish <cgarrish@rdos.bc.ca> Subject: RE: Bylaw Referral C2017.095-ZONE

The interests of the Provincial Agricultural Land Commission are unaffected by the proposed Bylaw, given that the land in question is not within the ALR and no evidence has been submitted to suggest any conflict with agricultural operations on the west side of River Road.

K.A. Pellett

Tony Pellett RPP, MCIP, Regional Planner Provincial Agricultural Land Commission 133 - 4940 Canada Way BURNABY BC V5G 4K6 604 660-7019 FAX 660-7033 web site: www.alc.gov.bc.ca

From: Sent: To:	2	Janine Dougall August 21, 2017 9:36 AM Cameron Baughen; Lauri Feindell; Maureen Christopher Garrish
Cc: Subiect:		RE: Bylaw Referral C2017.095-ZONE

Further to Cam's email, there does not seem to be a Liquid Waste Management Plan for Area C.



Janine Dougall • Public Works Manager Regional District of Okanagan-Similkameen 101 Martin Street, Penticton, BC V2A 5J9 p. 250.490.4103 • tf. 1.877.610.3737 • f. 250.492.0063 www.rdos.bc.ca • jdougall@rdos.bc.ca FACEBOOK • YOUTUBE • Sign up for <u>REGIONAL CONNECTIONS</u>

This Communication is intended for the use of the recipient to which it is addressed, and may contain confidential, personal and/or privileged information. Please contact the sender immediately if you are not the intended recipient of this communication and do not copy, distribute or take action relying on it. Any communication received in error, or subsequent reply, should be deleted or destroyed.

Hayter

From: Cameron Baughen
Sent: August 21, 2017 8:58 AM
To: Lauri Feindell <lfeindell@rdos.bc.ca>; Janine Dougall <jdougall@rdos.bc.ca>; Maureen Hayter
<mhayter@rdos.bc.ca>
Cc: Christopher Garrish <cgarrish@rdos.bc.ca>
Subject: RE: Bylaw Referral C2017.095-ZONE

This amendment would have no effect on the Solid Waste Management Plan or vice versa. A Liquid Waste Management Plan may exist for Area C but I'm not aware of one.

Cameron Baughen, RDOS Solid Waste Management Coordinator 101 Martin Street, Penticton BC

From:Maureen HayterSent:August 21, 2017 9:10 AMTo:Cameron Baughen; Lauri Feindell; Janine DougallCc:Christopher GarrishSubject:RE: Bylaw Referral C2017.095-ZONE

I cannot see any concerns from a financial cost perspective.

Maureen Hayter

Finance Manager



TO: Board of Directors

FROM: B. Newell, Chief Administrative Officer

DATE: October 5, 2017

**RE:** Zoning Bylaw Amendment – Electoral Area "C"

Administrative Recommendation:

THAT Bylaw No. 2453.32, 2017, Electoral Area "C" Zoning Amendment Bylaw be read a first and second time and proceed to a public hearing;

AND THAT the holding of the public hearing be delegated to Director Schafer or delegate;

AND THAT staff schedule the date, time, and place of the public hearing in consultation with Director Schafer;

AND THAT staff give notice of the public hearing in accordance with the requirements of the *Local Government Act*.

Purpose:	To allow for the development of indoor self storage up to $692 \text{ m}^2$ and formalize an existing duplex			
Owner:	Avro Oil Ltd	Applicant: Terry Feeny	<u>Folio</u> : C-01139.000	
<u>Civic</u> :	8332 Gallagher Lake Frontage Road	Legal: Lot 5, Plan 11959, District Lot 28s	, SDYD	
Zoning: Tourist Commercial One (CT1)		Proposed Zoning: General Commercial Site Specific (C1s)		

# **Proposed Development:**

This application proposes to develop an indoor self storage facility consisting of three buildings with a total of 728.3 m<sup>2</sup> in area, and to formalize an existing duplex at the rear of the subject property.

Specifically, it is being proposed to introduce a General Commercial Site Specific (C1s) zoning that will allow indoor commercial warehousing up to 728.3 m<sup>2</sup> in gross floor area. Currently the C1 zone permits indoor commercial warehousing of up to 250 m<sup>2</sup> in gross floor area. As well, the site specific will formalize the existing duplex and limit it to the existing area and location.

In support of the proposal the applicant states that "we would like to have the same zoning as our property to the north... to allow for phase two of the EZ Self Storage." As well, the applicant has stated of the duplex that "the resident self storage manager is on the top floor and the bottom (small one bedroom) suite is currently rented."

The applicant has also included a petition of 69 signatures from people in support of the proposed development.

# Site Context:

The subject parcel is approximately 0.34 ha in area and is situated on the west side of Gallagher Lake Frontage Road, approximately 20 metres north of the OIB Indian Reserve boundary.



The property contains one dwelling unit, currently used as a duplex and several smaller accessory structures. The surrounding pattern of development is characterised by the Gallagher Lake Village Modular Home Park to the west, vacant OIB lands to the south, tourist commercial facilities to the east along Gallagher Lake, and mixed commercial, industrial and residential to the north along the frontage road.

# Background:

The subject property was created by a subdivision plan prepared in 1961, and available Regional District records indicate that a building permit was issued in 1981 for warehousing and a dwelling unit building. A BC Tel switching unit was constructed on the property in 1983.

Under the South Okanagan Regional Growth Strategy Bylaw No. 2770, 2017, Gallagher Lake is identified as a Rural Growth area.

Under the Electoral Area "C" Official Community Plan (OCP) Bylaw No. 2452, 2008, the property is designated Commercial (C) therefore the proposal will not require an OCP amendment; and is also the subject of a Gallagher Lake Commercial Development Permit Area designation.

Gallagher Lake has recently undertaken a Local Area Plan that is meant to provide specific guidance on the growth of the community. The community expressed a desire to keep large format retail stores out of the community but did support limited commercial expansion.

Under the Electoral Area "C" Zoning Bylaw No. 2453, 2008, the property is currently zoned Tourist Commercial One (CT1) which does not permit "indoor commercial warehousing" (indoor self storage) as a use.

The applicant has applied to be in the community water and sewer service area and will need to be connected prior to any building permit. The Gallagher Lake Plan requires that any new development petition the Regional District in order to formally enter into water and sewer services areas.

# Referrals:

Approval from the Ministry of Transportation and Infrastructure (MoTI) is required prior to adoption of the amendment bylaw as the proposal is situated within 800 metres of a controlled area (i.e. Highway 97).

Referral comments on this proposal have been received from Ministry of transportation & Infrastructure, and Ministry of Forests, Lands, and Natural Resource Operations, and these are included as a separate item on the Board Agenda.

# **Public Process:**

At its meeting of September 19, 2017, the Electoral Area "C" Advisory Planning Commission (APC) did not have quorum.

A Public Information Meeting was held ahead of the APC meeting on September 19, 2017, and was attended by 22 members of the public; however, 8 people were in attendance regarding another rezoning application.

# Analysis:

In considering this proposal, Administration notes that the current Electoral Area "C" Official Community Plan (OCP) recognizes that the subject property is designated as Commercial and therefore sets the preferred direction allowing commercial development to occur.

The change from the current CT1 zone which is a Tourist Commercial zone to a C1, General Commercial, would impact the immediate neighbourhood only in terms of potential uses. The CT1 zone permits such uses as motel, resorts, retail and eating and drinking establishments; whereas, the C1 Zone also allows for a number of retail types and uses as well as an eating and drinking establishment but also a number of other commercial such as car wash and service stations.

In addition, by rezoning the property to a General Commercial, a few tourist orientated commercial uses would be lost.

The proposed use will entail buildings only one storey in height and the amount of noise and traffic should remain minimal. Self-storage facilities are generally guiet and suitable commercial next to neighbouring residential use. Nearby uses also include a variety of commercial, tourist commercial and light industrial thereby the proposed use would not seem to be out of place in the Gallagher Lake Frontage Road area.

As the subject property is identified as being within the Gallagher Lake Commercial Development Permit Area a permit must be obtained prior to issuance of a building permit. The Commercial DP provides guidelines for buildings and structures, signage, access and parking, as well as screening, landscaping and amenities.

With regard to the formalisation of the duplex dwelling units, Administration notes that the RGS directs limited residential development to Rural Growth Areas. Given the subject property will have community water and sewer, permitting a duplex on the property is consistent with this direction.

In summary, Administration feels that the proposed use is suitably located and would not be out of character with the surrounding area uses. Moreover, the proposal is seen to fulfill the policy direction provided by the OCP.

**Respectfully submitted** 

Endorsed by:

E. Riechert

E. Riechert, Planner

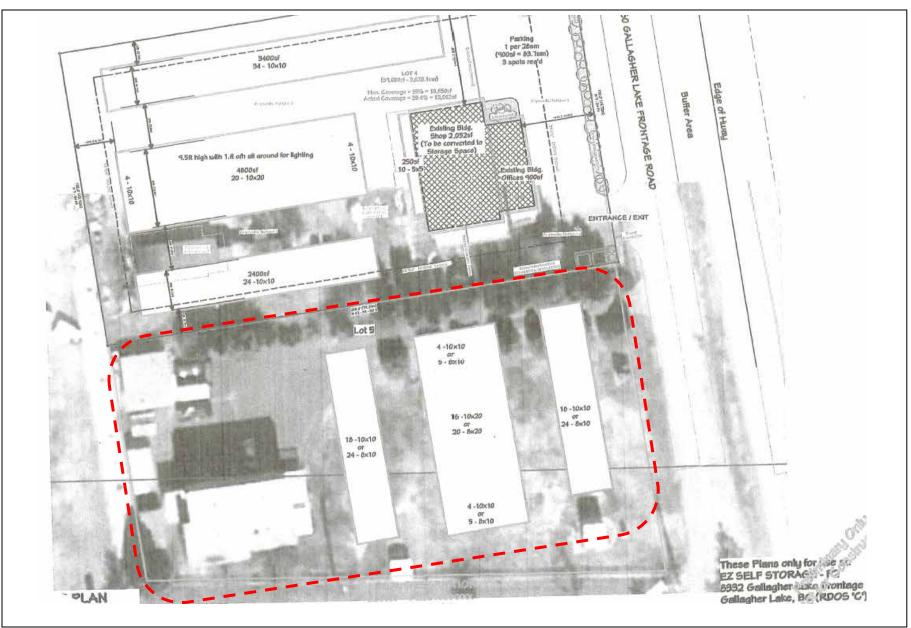
C. Garrish, Planning Supervisor

Endorsed by:

B. Dollevoet, Dev. Services Manager

Attachments: No. 1 – Applicant's Site Plan

No. 2 – Site Photos (Google Streetview)



Attachment No. 1 – Applicant's Site Plan

# Attachment No. 2 – Site Photo (Google Streetview)



BYLAW NO. 2453.32

### **REGIONAL DISTRICT OF OKANAGAN-SIMILKAMEEN**

# BYLAW NO. 2453.32, 2017

### A Bylaw to amend the Electoral Area "C" Zoning Bylaw No. 2453, 2008

The REGIONAL BOARD of the Regional District of Okanagan-Similkameen in open meeting assembled, ENACTS as follows:

- 1. This Bylaw may be cited for all purposes as the "Electoral Area "C" Zoning Amendment Bylaw No. 2453.32, 2017."
- The Official Zoning Map, being Schedule '2' of the Electoral Area "C" Zoning Bylaw No. 2453, 2008, is amended by changing the land use designation on the land described as Lot 5, Plan 11959, District Lot 28s, SDYD, and shown shaded yellow on Schedule 'A', which forms part of this Bylaw, from Tourist Commercial One (CT1) to General Commercial Site Specific (C1s).
- 3. The "Electoral Area "C" Zoning Bylaw No. 2453, 2008" is amended by:
  - i) replacing Section 16.15.2 under "Site Specific General Commercial (C1s) Provisions" with the following:
    - 1. In the case of land described as Lot 5, Plan 11959, District Lot 28s, SDYD, and shown shaded yellow on Figure 16.15.2:
      - a) despite Section 13.1.1(f), the maximum gross floor area of an indoor commercial warehousing use shall not exceed 728.3 m<sup>2</sup>; and
      - b) despite Section 13.1.5(m), one duplex residential unit with a total floor area of no more than 230 m<sup>2</sup> is permitted.

General Commercial ( Site Specific (C1s) (YELLOW SHADED AREA)		KE FRONTAGE RU	6321	164	N
OSOYOOS INDIAN BAND		Figure 16.15.2	97		GALLAGHER LAKE
READ A FIRST AND SECO	ND TIME this	day of	, 2017.		
PUBLIC HEARING held or	۱ this day o	f, 2	017.		
READ A THIRD TIME this	day of	, 2017.			
I hereby certify the fore Amendment Bylaw No. 2 of, 2017.					
Dated at Penticton, BC th	nis day of _	, 201	7.		
Chief Administrative Offi Approved pursuant to Se		e Transportation	Act this of	day of	. 2017
					,2017
AND ADOPTED this	uay 01	, 2017.			
Board Chair		Corpo	orate Officer		
			Amendment	Bylaw No. 2	453.32, 2017

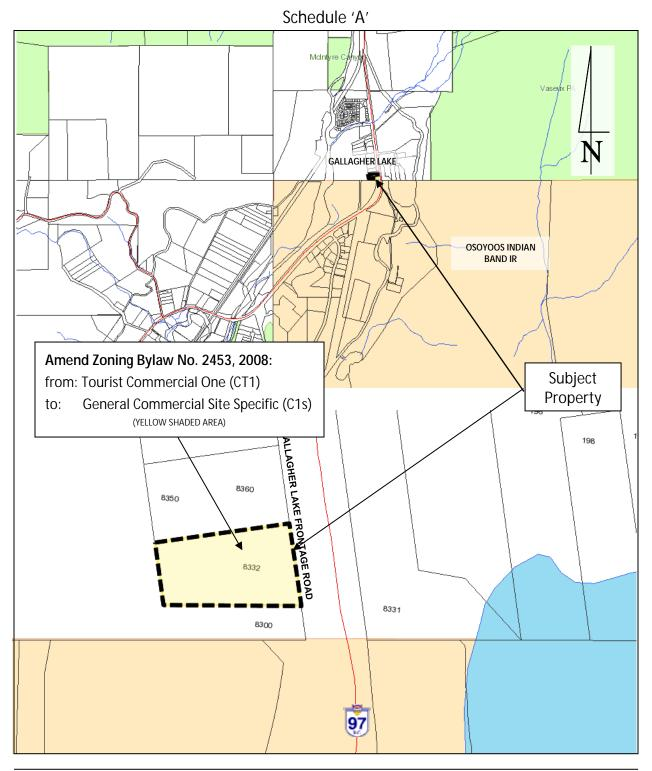
# Regional District of Okanagan-Similkameen

101 Martin St, Penticton, BC, V2A-5J9 Telephone: 250-492-0237 Email: <u>info@rdos.bc.ca</u>



# Amendment Bylaw No. 2453.32, 2017

File No. C2017.099-ZONE



To: Subject: Referral Apps REG8 FLNR:EX RE: Bylaw Referral - C2017.099-ZONE

From: Referral Apps REG8 FLNR:EX [mailto:ReferralAppsREG8@gov.bc.ca] Sent: September 21, 2017 3:40 PM To: Lauri Feindell <lfeindell@rdos.bc.ca> Cc: Evelyn Riechert <eriechert@rdos.bc.ca> Subject: RE: Bylaw Referral - C2017.099-ZONE

Hi,

Senior Ecosystems Biologist, Lora Nield, with the Ecosystems Section of the Ministry of Forest Lands & Natural Resources has reviewed the above noted referral and has "No Comment".

Thank you for the referral.

Cathy Lacey Admin Support MFLNRO Penticton





Your File #: C2017.099-ZONE-Avro Oil eDAS File #: 2017-05698 September 15, 2017

### Regional District Okanagan-Similkameen 101 Martin Street Penticton, BC V2A 5J9

Attention: Lauri Feindell

### Re: Proposed Zoning Amendment Bylaw 2453.32 for: Lot 5, District Lot 28s, SDYD, Plan 1959 8332 Gallagher Lake Frontage Road, Oliver, BC

Preliminary Approval is granted for the rezoning for one year pursuant to section 52(3)(a) of the *Transportation Act*.

If you have any questions please feel free to call Rob Bitte at (250) 490-2280.

Yours truly,

Rob Bitte District Development Technician

 Local District Address	





Regional District of Okanagan Similkameen 101 Martin Street, Penticton, BC, V2A-5J9 Tel: 250-492-0237 / Email: planning@rdos.bc.ca



TO:

Regional District of Okanagan Similkameen

FILE NO .: C2017.099-ZONE

FROM: Name:

OUG TINSWORTH (please prinn

Street Address

Tel/Email:

RE: Electoral Area "C" Zoning Amendment Bylaw No. 2453.32, 2017. 8332 Gallagher Lake Frontage Road Rezone from Tourist Commercial (CT1) to General Commercial Site Specific (C1s)

My comments / concerns are:



I do support the proposed development.

I do support the proposed development, subject to the comments listed below.

I do not support the proposed development.

Written submissions received from this information meeting will be considered by the Regional District Board prior to 1<sup>st</sup> reading of Amendment Bylaw No. 2453.32.

WELL AUCE IN MAC TRAFFIC (UNGESTION. AA

- WELL BE AN EXESORE FOR THAT CORNER. THE WAY MALTS ARE LAID OUT.

LEAST THERE SHOULD BE A CONDITION THAT THE CHAIN Feedback Forms must be completed and returned to the Regional District FENCE

no later than Friday September 29, 2017

" PRIVACY SLATS'

Protecting your personal information is an obligation the Regional District of Okanagan-Similkameen takes seriously. Dur practices have been designed to ensure compliance with the privacy provisions of the Freedom of Information and Protection of Privacy Act (British Columbia) ("FIPPA"). Any personal or proprietary information you provide to us is collected, used and disclosed in accordance with FIPPA. Should you have any questions about the collection, use or disclosure of this information please contact: Manager of Legislative Services, RDOS, 101 Martin Street, Penticton, BC V2A 5J9, 250-492-0237.

REGIONAL DISTRICT
RDOS
OKANAGAN-



Regional District of Okanagan Similkameen 101 Martin Street, Penticton, BC, V2A-5J9 Tel: 250-492-0237 / Email: <u>planning@rdos.bc.ca</u>

TO:	<b>D:</b> Regional District of Okanagan Similkameen			FILE NO.:	C2017.099-ZONE
FROM:	Name:	Kate	Curry (please print)		
	Street Address:	1 - 1	(piease print)	1.	
	Tel/Email:	ě.			

RE: Electoral Area "C" Zoning Amendment Bylaw No. 2453.32, 2017. 8332 Gallagher Lake Frontage Road Rezone from Tourist Commercial (CT1) to General Commercial Site Specific (C1s)

My comments / concerns are:



I <u>do</u> support the proposed development, subject to the comments listed below.

I <u>do not</u> support the proposed development.

Written submissions received from this information meeting will be considered by the Regional District Board prior to 1<sup>st</sup> reading of Amendment Bylaw No. 2453.32.

Feedback Forms must be completed and returned to the Regional District no later than Friday **September 29, 2017** 

Protecting your personal information is an obligation the Regional District of Okanagan-Similkameen takes seriously. Our practices have been designed to ensure compliance with the privacy provisions of the *Freedom of Information and Protection of Privacy Act* (British Columbia) ("FIPPA"). Any personal proprietary information you provide to us is collected, used and disclosed in accordance with FIPPA. Should you have any questions about the collection, use or disclosure of this information please contact: Manager of Legislative Services, RDOS, 101 Martin Street, Penticton, BC V2A 5J9, 250-492-0237.



Regional District of Okanagan Similkameen 101 Martin Street, Penticton, BC, V2A-5J9 Tel: 250-492-0237 / Email: planning@rdos.bc.ca

TO:

Regional District of Okanagan Similkameen

FILE NO.: C2017.099-ZONE

FROM: Name:

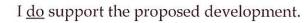
KENCORRI (please print)

Street Address:

Tel/Email:

RE: Electoral Area "C" Zoning Amendment Bylaw No. 2453.32, 2017. 8332 Gallagher Lake Frontage Road Rezone from Tourist Commercial (CT1) to General Commercial Site Specific (C1s)

My comments / concerns are:



I <u>do</u> support the proposed development, subject to the comments listed below.

I do not support the proposed development.

Written submissions received from this information meeting will be considered by the Regional District Board prior to 1<sup>st</sup> reading of Amendment Bylaw No. 2453.32.

### Feedback Forms must be completed and returned to the Regional District no later than Friday September 29, 2017

Protecting your personal information is an obligation the Regional District of Okanagan-Similkameen takes seriously. Our practices have been designed to ensure compliance with the privacy provisions of the *Freedom of Information and Protection of Privacy Act* (British Columbia) ("FIPPA"). Any personal or proprietary information you provide to us is collected, used and disclosed in accordance with FIPPA. Should you have any questions about the collection, use or disclosure of this information please contact: Manager of Legislative Services, RDOS, 101 Martin Street, Penticton, BC V2A 5J9, 250-492-0237.



Regional District of Okanagan Similkameen 101 Martin Street, Penticton, BC, V2A-5J9 Tel: 250-492-0237 / Email: <u>planning@rdos.bc.ca</u>

Regional District of Okanagan Similkameen FILE NO.: C2017.099-ZONE

FROM: Name:

TO:

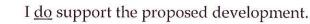
LARRY THOMPSON (please print)

Street Add

Tel/Email:

RE: Electoral Area "C" Zoning Amendment Bylaw No. 2453.32, 2017. 8332 Gallagher Lake Frontage Road Rezone from Tourist Commercial (CT1) to General Commercial Site Specific (C1s)

My comments / concerns are:



1.11

I <u>do</u> support the proposed development, subject to the comments listed below.

I <u>do not</u> support the proposed development.

Written submissions received from this information meeting will be considered by the Regional District Board prior to 1st reading of Amendment Bylaw No. 2453.32.

THE CLUTTER OF MORE STORAGE UNLES

MENTS.

G AL

A Call

### Feedback Forms must be completed and returned to the Regional District no later than Friday **September 29, 2017**

Protecting your personal information is an obligation the Regional District of Okanagan-Similkameen takes seriously. Our practices have been designed to ensure compliance with the privacy provisions of the *Freedom of Information and Protection of Privacy Act* (British Columbia) ("FIPPA"). Any personal or proprietary information you provide to us is collected, used and disclosed in accordance with FIPPA. Should you have any questions about the collection, use or disclosure of this information please contact: Manager of Legislative Services, RDOS, 101 Martin Street, Penticton, BC V2A 5J9, 250-492-0237.



) ...



Regional District of Okanagan Similkameen 101 Martin Street, Penticton, BC, V2A-5J9 Tel: 250-492-0237 / Email: <u>planning@rdos.bc.ca</u>

DOUGLAS

TO:	Regional District of Okanagan Similkameen	FILE NO.:	C2017.099-ZONE
-----	---	-----------	----------------

FROM: Name:

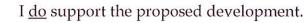
WALMSLEY (please print)

Street Addre

Tel/Email:

RE: Electoral Area "C" Zoning Amendment Bylaw No. 2453.32, 2017. 8332 Gallagher Lake Frontage Road Rezone from Tourist Commercial (CT1) to General Commercial Site Specific (C1s)

My comments / concerns are:



I <u>do</u> support the proposed development, subject to the comments listed below.

I do not support the proposed development.

Written submissions received from this information meeting will be considered by the Regional District Board prior to 1<sup>st</sup> reading of Amendment Bylaw No. 2453.32.

#### Feedback Forms must be completed and returned to the Regional District no later than Friday September 29, 2017

Protecting your personal information is an obligation the Regional District of Okanagan-Similkameen takes seriously. Our practices have been designed to ensure compliance with the privacy provisions of the *Freedom of Information and Protection of Privacy Act* (British Columbia) ("FIPPA"). Any personal of proprietary information you provide to us is collected, used and disclosed in accordance with FIPPA. Should you have any questions about the collection, use or disclosure of this information please contact: Manager of Legislative Services, RDOS, 101 Martin Street, Penticton, BC V2A 5J9, 250-492-0237.



Regional District of Okanagan Similkameen 101 Martin Street, Penticton, BC, V2A-5J9 Tel: 250-492-0237 / Email: <u>planning@rdos.bc.ca</u>

TO:

Regional District of Okanagan Similkameen

FILE NO.: C2017.099-ZONE

FROM:

Name:

ICHAE K	BAFI	257		-
Chippen	ise print'		ACE	Ra

Street Address

Tel/Email:

RE: Electoral Area "C" Zoning Amendment Bylaw No. 2453.32, 2017. 8332 Gallagher Lake Frontage Road Rezone from Tourist Commercial (CT1) to General Commercial Site Specific (C1s)

My comments / concerns are:



X

I do support the proposed development.

I <u>do</u> support the proposed development, subject to the comments listed below.

I do not support the proposed development.

Written submissions received from this information meeting will be considered by the Regional District Board prior to 1<sup>st</sup> reading of Amendment Bylaw No. 2453.32.

HAR

Feedback Forms must be completed and returned to the Regional District no later than Friday September 29, 2017

Protecting your personal information is an obligation the Regional District of Okanagan-Similkameen takes seriously. Our practices have been designed to ensure compliance with the privacy provisions of the *Freedom of Information and Protection of Privacy Act* (British Columbia) ("FIPPA"). Any personal or proprietary information you provide to us is collected, used and disclosed in accordance with FIPPA. Should you have any questions about the collection, use or disclosure of this information please contact: Manager of Legislative Services, RDOS, 101 Martin Street, Penticton, BC V2A 5J9, 250-492-0237.



Regional District of Okanagan Similkameen 101 Martin Street, Penticton, BC, V2A-5J9 Tel: 250-492-0237 / Email: <u>planning@rdos.bc.ca</u>

TO:	Regional Dist	ict of Okanagaı	n Similkameen	FILE NO.:	C2017.099-ZONE
FROM:	Name:	Kerry	Brewer (please prin	nt)	
	Street Address				
	Tel/Email:				
RE:		r Lake Frontage	e Road (CT1) to General Con	nmercial Site Spe	ecific (C1s)
My comm	nents / concerns are	:			
	I <u>do</u> support the p	proposed develo	opment.		
	I <u>do</u> support the p	proposed develo	opment, subject to th	he comments lis	sted below.
V	I <u>do not</u> support t	he proposed de	evelopment.		
			his information meeti I <sup>#</sup> reading of Amendr		
lis. Je me nes	in a residential den de sel not a residentes		eres, which is	what this,	property should

Feedback Forms must be completed and returned to the Regional District no later than Friday September 29, 2017

Protecting your personal information is an obligation the Regional District of Okanagan-Similkameen takes seriously. Our practices have been designed to ensure compliance with the privacy provisions of the *Freedom of Information and Protection of Privacy Act* (British Columbia) ("FIPPA"). Any personal or proprietary information you provide to us is collected, used and disclosed in accordance with FIPPA. Should you have any questions about the collection, use or disclosure of this information please contact: Manager of Legislative Services, RDOS, 101 Martin Street, Penticton, BC V2A 5J9, 250-492-0237.

ŧ

We, the undersigned, fully support the development of 8332 Gallagher Lake Frontage Road as Phase 2 of the EZ Storage facility, recognizing the need for this service in our area.

Name ERIC SOLENSEN MARK SKUBA Jim wial 10741 CONANT LIDWEL CONANT Melara VELLAND) SIMAN SOLTYS MARY Catherine alinn Pelinour Quesnelle MARTIN 1100 leni 100 Schucz Druck Charlo RIASAKA 9-21K Inda KOUSK RGARET

1.5

.

We, the undersigned, fully support the development of 8332 Gallagher Lake Frontage Road as Phase 2 of the EZ Storage facility, recognizing the need for the second second

KF HENSURGER BHILE SION Trace 12 DO ICA AZIXEF Altinea M M. wertite hin Row -1.20-Chantal Mailhut Larsen éC. 11

We, the undersigned, fully support the development of 8332 Gallagher Lake Frontage Road as Phase 2 of the EZ Storage facility, recognizing the need for this corrigo in our groa

C. WADMAN RADISE JEULS ANAN /all 0 PANKO OURRY HBB IE ふか TRUDY + BO JAKOBSEN CIEL FERNANDES MAXWELL Kal adish ETTA an RROW di Al TIZN 14600

TO: Board of Directors

FROM: B. Newell, Chief Administrative Officer

DATE: October 5, 2017

**RE:** Zoning Bylaw Amendment – Electoral Area "G"

### Administrative Recommendation:

### THAT Bylaw No. 2462.03, 2017, Electoral Area "G" Zoning Amendment Bylaw be read a third time.

Purpose:	To allow for the development of an accessory dwelling unit as part of a new garage.				
Owners:	Robert & Kelly Sanders	Agent: N/A	<u>Folio</u> : G-06900.118		
<u>Civic</u> :	2804 Liddicoat Road	Legal: Lot R, Plan KAP92023, Section 30, Town	nship 52, SDYD		
Zone:	Resource Area (RA)	Proposed Zoning: Resource Area Site Specific	(RAs)		

### **Proposed Development:**

This application is seeking to allow for the development of an accessory dwelling that will comprise a floor area of approximately 250 m<sup>2</sup> over two floors within a proposed garage currently being constructed on the subject property.

In order to allow for this, it is being proposed to amend the zoning of the property from Resource Area (RA) to Resource Area Site Specific (RAs), with the site specific regulation allowing an accessory dwelling on a parcel less than 12.0 ha in area.

In support of the rezoning, the applicant has stated that they are seeking approval "to have a home on [their] property for [their] parents to retire onto and still have their independence. Property is not viable for farming and is mostly bare native land."

### Site Context:

The subject property is approximately 4.1 ha in area and is situated on the east side of Liddicoat Road approximately 3.5 km north of the Village of Keremeos. The property is currently comprised of a single detached dwelling and a partially constructed accessory structure (i.e. garage).

The surrounding pattern of development is generally characterised by undeveloped ranching and grazing lands to the north and east, agricultural lands to the west and undeveloped rural-residential parcels to the south.

### Background:

At its meeting of August 16, 2017, the Electoral Area "G" Advisory Planning Commission (APC) resolved to recommend to the Regional District Board that this development proposal be approved.



A Public Information Meeting was held ahead of the APC meeting on August 16, 2017, and was attended by approximately 10 members of the public.

At its meeting of September 7, 2017, the Regional District Board resolved to approve first and second reading of the amendment bylaws and delegated the holding of a public hearing to Director Christensen, or their delegate.

A Public Hearing was held on September 25, 2017, where approximately 12 members of the public attended.

All comments received through the public process, including APC minutes are compiled and included as a separate item on the Board Agenda.

Approval from the Ministry of Transportation and Infrastructure (MoTI) is required as the proposal is situated within 800 metres of a controlled area (i.e. Highway 3A).

### Analysis:

In considering this proposal, Administration is aware that the Electoral Area "G" Zoning Bylaw has not been subjected to a comprehensive review since its adoption in 1977 and, as a result, the zonings contained within this bylaw do not reflect some of the directions that the Regional District Board has taken in the other Electoral Areas.

This includes the introduction of secondary suites and accessory dwelling units (on suitably sized parcels) in the Rural and Residential zones in other Electoral Areas. Secondary suites and accessory dwellings are seen to be an effective way in which to address affordable and rental housing objectives within a community and to allow for "aging in place".

Administration has previously supported the expansion of accessory dwellings and secondary suites in the other Electoral Areas and, in this context, the applicant's request is not seen to be unreasonable.

Conversely, Administration recognises that concerns regarding previous proposals to develop this area in 1980 prompted the Regional District to introduce zoning to limit density, including the number of accessory dwellings. That adjacent property owners have raised concerns about the impact on neighbourhood character by allowing accessory dwellings on parcels less than 12.0 ha in area (i.e. concerns about water & traffic issues, and the size of the accessory dwelling), and that other options are available to the property owner (i.e. building additional floor area as part of the principal dwelling unit).

# Alternatives:

THAT the Board of Directors rescind first and second reading of Amendment Bylaw No. 2462.03, 2017, and abandon the bylaw.

### **Respectfully submitted:**

C. Garrish, Planning Supervisor

<u>Attachments</u>: No. 1 – Applicant's Site Plan No. 3 – Applicant's Floor Plan

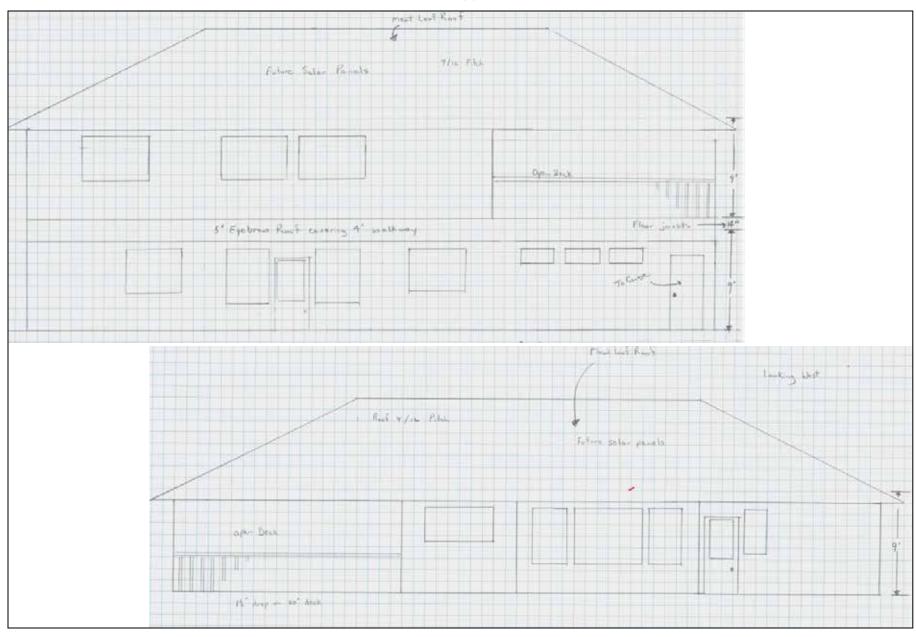
Endorsed By:

B. Dollevoet, Development Services Manager

No. 2 – Applicant's Elevations No. 4 – Site Photo

Proposed Location of Garage and Accessory Dwelling SEC. 31 92° 03' 02" ROUND 6' 30" 92° 16' 49" 356.730 22.078 84.244 \$5.181 Roposed HOUDFE ?7" 36-87.000 OT R 54.217 -230 7<sub>80</sub>. eistern AREA = 4.10 ha. ROAD 21' 29" DEDICATION ×well 8 ۲ س<sup>ر</sup> ۲ AREA = 0.802 ha. S D 92° 14' 38" 128. 52. 71.868 28. 37. 333.143 144" 50' 25" 64.890 3 57,718 LOT Q 40, -90 36.858 AREA = 4.07 ho. ်တို 739 ò 4 Ö ю́ 5 402

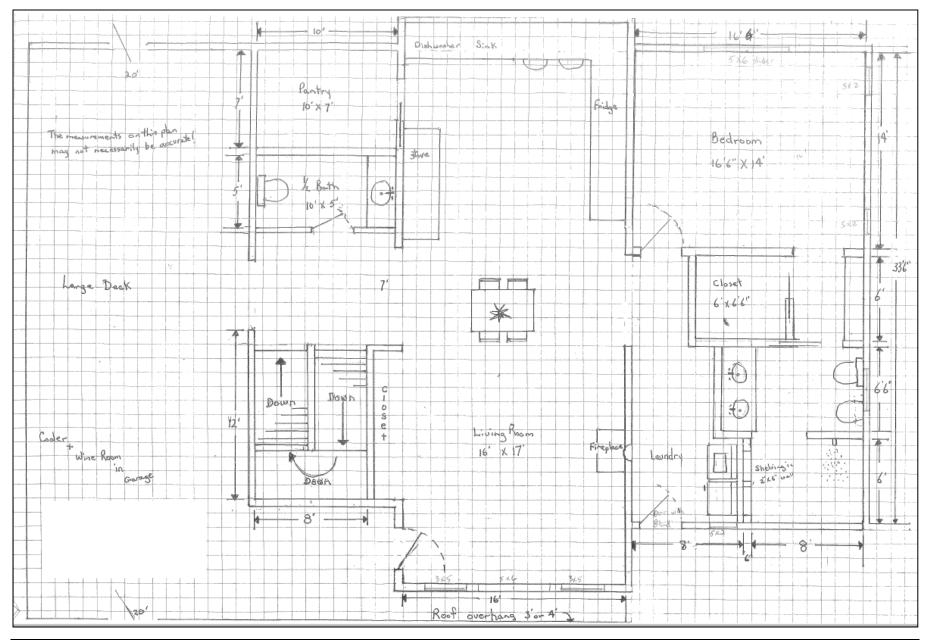
Attachment No. 1 – Applicant's Site Plan



Attachment No. 2 – Applicant's Elevations

File No: G2017.105-ZONE

# Attachment No. 3 – Applicant's Floor Plan



File No: G2017.105-ZONE

Attachment No. 4 – Site Photo



BYLAW NO. 2462.03

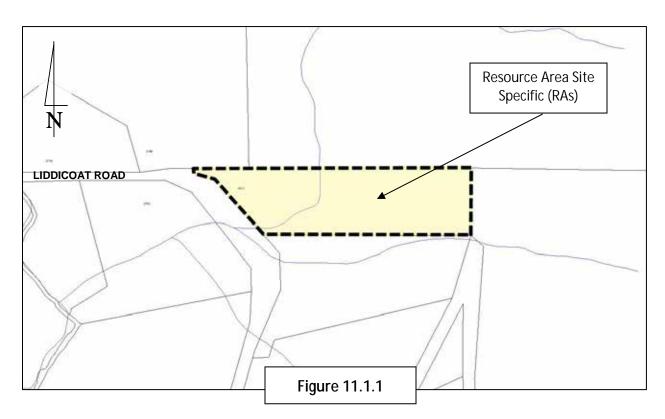
### REGIONAL DISTRICT OF OKANAGAN-SIMILKAMEEN

# BYLAW NO. 2462.03, 2017

# A Bylaw to amend the Electoral Area "G" Zoning Bylaw No. 2462, 2008

The REGIONAL BOARD of the Regional District of Okanagan-Similkameen in open meeting assembled ENACTS as follows:

- 1. This Bylaw may be cited for all purposes as the "Electoral Area "G" Zoning Amendment Bylaw No. 2462.03, 2017."
- 2. The Zoning Map, being Schedule '2' of the Electoral Area "G" Zoning Bylaw No. 2462, 2008, is amended by changing the land use designation of the land described as Lot R, Plan KAP92023, Section 30, Township 52, SDYD, and as shown shown shaded yellow on Schedule 'A', which forms part of this Bylaw, from Resource Area (RA) to Resource Area Site Specific (RAs).
- 3. The Electoral Area "G" Zoning Bylaw No. 2462, 2008, is amended by:
  - i) Replacing Section 11.1.1 (Site Specific Resource Area Provisions) Section 11.0 (Site Specific Designations) to read as follows:
    - .1 in the case of land described as Lot R, Plan KAP92023, Section 30, Township 52, SDYD, and shown shaded yellow on Figure 11.1.1:
      - a) the following use shall be permitted on the land in addition to the permitted uses listed in Section 10.1.2:
        - "accessory dwelling", which is defined as meaning a dwelling unit which is permitted as an accessory use in conjunction with a principal use and is not located within a building containing a single detached dwelling unit. The accessory dwelling is a complete living unit and indicates a private kitchen and bath.
      - b) despite Section 10.1.6(b), the maximum number of accessory dwelling units permitted per parcel shall not exceed one (1).



c) No accessory dwelling shall have a floor area greater than 250.0 m<sup>2</sup>.

READ A FIRST AND SECOND TIME this 7<sup>th</sup> day of September, 2017.

PUBLIC HEARING held on this 25<sup>th</sup> day of September, 2017.

READ A THIRD TIME this \_\_\_\_ day of \_\_\_\_\_, 2017.

I hereby certify the foregoing to be a true and correct copy of the "Electoral Area "G" Zoning Amendment Bylaw No. 2462.03, 2017" as read a Third time by the Regional Board on this \_\_\_\_\_day of \_\_\_\_, 2017.

Dated at Penticton, BC this \_\_\_\_ day of \_\_\_\_, 2017.

Corporate Officer

Approved pursuant to Section 52(3) of the *Transportation Act* this \_\_\_\_ day of \_\_\_\_\_, 2017.

For the Minister of Transportation & Infrastructure

ADOPTED this \_\_\_\_ day of \_\_\_\_\_, 2017.

Board Chair

Corporate Officer

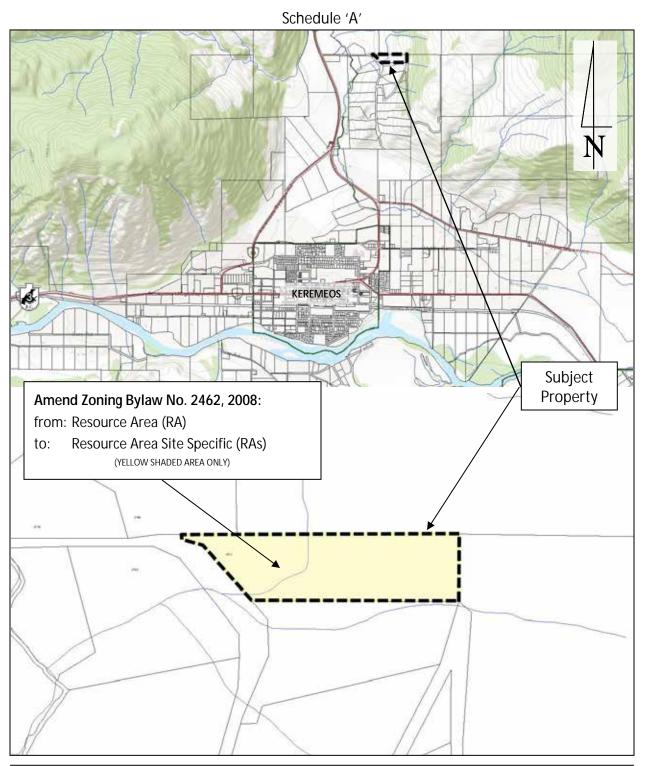
# Regional District of Okanagan-Similkameen

101 Martin St, Penticton, BC, V2A-5J9 Tel: 250-492-0237 Email: <u>info@rdos.bc.ca</u>

### Amendment Bylaw No. 2462.03, 2017

REGIONAL DISTRET RDOS OKANAGAN-SIMILKAMEEN

Project No: G2017.105-ZONE



Amendment Bylaw No. 2462.03, 2017 (G2017.105-ZONE) Page 4 of 4

# PUBLIC HEARING REPORT

TO:	Board of Directors	RL
FROM:	Chair Roger Mayer, Electoral Area "G"	OKAN
DATE:	September 25, 2017	
RE:	Public Hearing Report on Amendment Bylaw No. 2462.03, 2017	

### Purpose of Bylaw:

The purpose of this amendment bylaw is to change the zoning of the parcel at 2804 Liddicoat Road, (Lot R, Plan KAP92023, Section 30, Township 52, SDYD) from Resource Area (RA) to Resource Area site Specific (RAs).

The site specific regulation will allow for the development of an accessory dwelling unit as part of a new garage.

### **Public Hearing Overview:**

The Public Hearing for Bylaw No. 2462.03, 2017, was convened on Monday, September 25, 2017, at 7:00 pm, at the Village of Keremeos, Council Chambers, 702 4<sup>th</sup> Street, Keremeos, BC.

There were twelve (12) members of the public present.

Members of the Regional District Board present were:

. Chair Roger Mayer

Members of the Regional District staff present were:

- · Christopher Garrish, Planning Supervisor
- · Kevin Taylor, Recording Secretary

Chair Mayer called the Public Hearing to order at 7:00 p.m. at the Village of Keremeos, Council Chambers, 702 4<sup>th</sup> Street, Keremeos, pursuant to Section 464, 465 & 468 of the *Local Government Act* in order to consider Bylaw No. 2462.03, 2017.

In accordance with Section 466, the time and place of the public hearing was advertised in the September 12<sup>th</sup> and September 14<sup>th</sup> in the Bi-Weekly Ad in the Penticton Herald and the Spotlight, September 15<sup>th</sup> editions of the Penticton Western and September 22<sup>nd</sup> of the Keremeos Review.

Copies of reports and correspondence received related to Bylaw No. 2462.03, 2017, were available for viewing at the Regional District office during the required posting period.

### Summary of Representations:

There were no written briefs submitted at the public hearing.

**Chair Mayer** called a first time for briefs and comments from the floor and noted that a binder is available which includes all written comments received to date and anyone wishing to review the comments could do so.

C. Garrish, Planning Supervisor, outlined the proposed bylaw.

Chair Mayer asked if anyone wished to speak to the proposed bylaw.

Joan Liddicoat – 2778 Liddicoat Road – Spoke against the proposal for the following reasons:

• Questioned the accuracy of the submitted plans as it pertained to total floor area calculation.

Rob Sander – 2804 Liddicoat Road – Spoke in for the proposal for the following reasons:

- Believes that it is a wise use of land that can't be used for anything else.
- Will provide privacy and security for an aging couple.

Sandra Liddicoat – 2756 Liddicoat Road – Spoke against the proposal for the following reasons:

- There are zoning regulations in this area of Electoral Area "G" for a reason.
- Questioned whether every lot will then have the right to have an additional dwelling.
- Concerned about the road and that access is provided by a single lane bridge.

Lisa Needham – 2697 7<sup>th</sup> Avenue – Spoke for the proposal for the following reasons:

- Need more homes in town
- · More tax payers in the area to help pay for additional infrastructure

Natasha and Rick Thompson – PO Box 365 Keremeos – Spoke for the proposal for the following reasons:

- There are no rentals (affordable housing options) in town.
- Does not believe one house is going to affect the character of the neighbourhood.
- The applicant will be trucking in potable water and storing in a cistern; The water quality issues should be addressed by this point. Believes an additional dwelling wont tax the resources of the area.

Gerry Cochrane – PO Box 127 Keremeos – Spoke for the proposal for the following reasons:

· Believes Keremeos needs more homes

Georgianne Sanders – 2804 Liddicoat Road – Spoke for the proposal for the following reasons:

- · Wants security of family in an independent environment.
- Secondary dwellings for aging parents are a good thing.

Joan Liddicoat – 2778 Liddicoat Road – Spoke against the proposal (continuation of earlier comments) for the following reasons:

- · Recognizes the need for more housing
- Takes issue with the size of the proposed dwelling unit.
- Questions why this process is being undertaken to accommodate a structure the begun construction contrary to the bylaw.
- Concerns over the floor plan.
- Worried about further rental suites being put into this accessory dwelling in the future due to the plumbing layout.
- · Increased traffic.
- Water quality concerns. Adamant about ensuring that water quality is good.
- "What are the long term implications of traffic on this road?"
- How will infrastructure keep up with accessory dwelling developments?
- Suggested that 1500 sq feet should be sufficient for this structure.
- · Does not believe a second floor is necessary.

**Lisa Needham** – Spoke for the proposal (continuation of earlier comments) for the following reasons:

• In Lake Country accessory dwellings were allowed up to a percentage of the Primary Dwelling.

Sandra Liddicoat – 2759 Liddicoat Road – Spoke against the proposal (continuation of earlier comments) for the following reasons:

• Does not believe that the proposal is "jiving" with the proposed method of water delivery.

Art Friesen – PO Box 307 Keremeos – Spoke for the proposal for the following reasons:

- · All the wells drilled in the a area met Interior Health standards at the time.
- Some wells have changed since being drilled and accommodations need to be made.
- The road was built to highway standards; a higher quality than any subdivision would be required to be built to.
- · 3 phase powering had to be put in all the way to the property line for future expansion.
- Believes most of these lots will have multiple dwellings in the future.
- More homes may produce less traffic as much traffic is cause by "unruly" people who may be deterred by an increase in residents.

• Higher density adds to a sense of community which encourages good behaviour.

**Chair Mayer** asked a second time if there was anyone who wished to speak further to the proposed bylaw.

**Rob Sander – 2804 Liddicoat Road** – Spoke for the proposal (continuation of earlier comments) for the following reasons:

• Does not believe that the plumbing in the house is relevant to this process.

Joan Liddicoat – 2759 Liddicoat Road – Spoke against the proposal (continuation of earlier comments) for the following reasons:

• Questioned how the zoning bylaw is enforced.

**Chair Mayer** asked a third time if there was anyone who wished to speak further to the proposed bylaw and hearing none, declared the public hearing closed at 7:27 p.m.

Recorded by:

Kevin Taylor Recording Secretary

Confirmed:

Christopher Garrish Planning Supervisor Confirmed:

Roger Mayer

Roger Mayer Chair



July 20, 2017

Christopher Garrish Regional District of Okanagan-Similkameen 101 Martin Street Penticton, BC V2A 5J9

mailto:planning@rdos.bc.ca

Dear Mr. Garrish:

#### RE: File #: G2017.105-ZONE Our interests are unaffected

The IH Healthy Built Environment (HBE) Team has received the above captioned referral from your agency. Typically we provide comments regarding potential health impacts of a proposal. More information about our program can be found at <u>Healthy Built Environment</u>.

An initial review has been completed and no health impacts associated with this proposal have been identified. As such, <u>our interests are unaffected by this development proposal</u>.

However, should you have further concerns, please return the referral to <u>hbe@interiorhealth.ca</u> with a note explaining your new request, or you are welcome to contact me directly at 1-855-744-6328 then choose HBE option.

Sincerely,

wſ

Healthy Built Environment Team

Bus: 1-855-744-6328 Email: <u>hbe@interiorhealth.ca</u> Web: interiorhealth.ca Kamloops Health Unit 519 Columbia Street Kamloops, BC V2C2T8



## Lauri Feindell

From: Sent: To: Subject: JAN TEBRINKE August 26, 2017 9:12 AM Planning Feedback Form File No. G2017.105-ZONE

Re: Electoral Area "G" Zoning Amendment Bylaw No. 2462.03,2017 2804 Liddicoat Road

Yes, we do support the proposed development.

Yes, we are in favor of homes being built on this type of terrain as compared to homes being built on the fertile, bottom land.

Also, we are in favor of building due to the lack of housing in our local area.

Thank You..

Henry & Jan TeBrinke 2022 Wooden Road Cawston, B.C. V0X 1C1

### Lauri Feindell

From:	Danielson, Steven <steven.danielson@fortisbc.com></steven.danielson@fortisbc.com>
Sent:	August 16, 2017 4:29 PM
To:	Planning
Subject:	Liddicoat Rd, 2804 RDOS (G2017.104-ZONE)

With respect to the above noted file,

There are FortisBC Inc (Electric) ("FBC(E)") primary distribution facilities along Liddicoat Road and within the boundary of the subject property. The existing infrastructure on the proposed lots should be protected by appropriate land rights in order to ensure proper delivery and maintenance of the service. The applicant is responsible for costs associated with changes to the proposed lots' existing service, if any, as well as the provision of appropriate land rights where required.

For more information, please refer to FBC(E)'s overhead and underground design requirements:

FortisBC Overhead Design Requirements http://fortisbc.com/ServiceMeterGuide

FortisBC Underground Design Specification http://www.fortisbc.com/InstallGuide

In order to initiate the design process, the customer must call 1-866-4FORTIS (1-866-436-7847). Please have the following information available in order for FBC(E) to set up the file when you call.

- Electrician's Name and Phone number
- FortisBC Total Connected Load Form
- Other technical information relative to electrical servicing

Otherwise, FBC(E) has no concerns with this circulation.

It should be noted that additional land rights issues may arise from the design process but can be dealt with at that time, prior to construction.

If you have any questions or comments, please contact me at your convenience.

Best Regards,

Steven Danielson, Contract Land Agent for:

Nicholas Mirsky, B.Comm., AACl, P.App. Supervisor | Property Services | FortisBC Inc.

2850 Benvoulin Rd Kelowna, BC V1W 263 Office: 250.469.8033 Mobile: 250.713.9398 Fac: 1.866.636.6171 nicholas.mirsky@fortisbc.com





OKANAGAN

# **Feedback Form**

**Regional District of Okanagan Similkameen** 101 Martin Street, Penticton, BC, V2A-5J9 Tel: 250-492-0237 / Email: planning@rdos.bc.ca

SIMILKA	MEEN	
TO:	Regional District of Okanagan Similkameen	FILE NO

TO:	Regional District of Okanagan Similkameen FILE NO.: G2017.105-ZONE
FROM:	Name: TCRRY CochRANe (please print)
	Street Address:
	Tel/Email:
RE:	Electoral Area "G" Zoning Amendment Bylaw No. 2462.03, 2017. 2804 Liddicoat Road
My comm	nents / concerns are:
V	I <u>do</u> support the proposed development.
	I <u>do</u> support the proposed development, subject to the comments listed below.
	I <u>do not</u> support the proposed development.

Written submissions received from this information meeting will be considered by the Regional District Board prior to 1st reading of Amendment Bylaw No. 2462.03.

More housing, It time to MAKE Keremose we Nech

Feedback Forms must be completed and returned to the Regional District no later than Monday August 25, 2017



# **Feedback Form**

Regional District of Okanagan Similkameen 101 Martin Street, Penticton, BC, V2A-5J9 Tel: 250-492-0237 / Email: <u>planning@rdos.bc.ca</u>

OKANAGAN SIMILKAMEEN

Regional District of Okanagan Similkameen FILE NO.: G2017.105-ZONE

FROM:

TO:

1	eather	Hibbs
		(please print)

Street Address: \_\_\_\_

Tel/Email:

Name:

## RE: Electoral Area "G" Zoning Amendment Bylaw No. 2462.03, 2017. 2804 Liddicoat Road

My comments / concerns are:

- C
- I do support the proposed development.
- I do support the proposed development, subject to the comments listed below.
- I do not support the proposed development.

Written submissions received from this information meeting will be considered by the Regional District Board prior to 1<sup>st</sup> reading of Amendment Bylaw No. 2462.03.

VIEP 1270 NO r

#### Feedback Forms must be completed and returned to the Regional District no later than Monday August 25, 2017

c
TRANSPORTED STRON
兄りつら

**OKANAGAN** SIMILKAMEEN

1

# **Feedback Form**

**Regional District of Okanagan Similkameen** 101 Martin Street, Penticton, BC, V2A-5J9 Tel: 250-492-0237 / Email: planning@rdos.bc.ca

то:	Regional District of Okanagan Similkameen FILE NO.: G2017.105-ZON		
FROM:	Name: KENS WILLMS (please print)		
	Street Address:		
	Tel/Email:		
RE:	Electoral Area "G" Zoning Amendment Bylaw No. 2462.03, 2017. 2804 Liddicoat Road		
My commer	nts / concerns are:		

- I do support the proposed development.
- I do support the proposed development, subject to the comments listed below.
  - I do not support the proposed development.

Written submissions received from this information meeting will be considered by the Regional District Board prior to 1st reading of Amendment Bylaw No. 2462.03.

APPROVED IN AREA OTHER LL LOTS Nor TOWN 11 YENTIONED

Feedback Forms must be completed and returned to the Regional District no later than Monday August 25, 2017

20

OKANAGAN. SIMILKAMEEN

# **Feedback Form**

Regional District of Okanagan Similkameen 101 Martin Street, Penticton, BC, V2A-5J9 Tel: 250-492-0237 / Email: <u>planning@rdos.bc.ca</u>

TO:	Regional District of Okanagan Similkameen	FILE NO

FILE NO.: G2017.105-ZONE

FROM:

Name:	Bill HETTRICK. (please print)
Street Address:	
Tel/Email:	<u>_</u>
Electoral Area " 2804 Liddicoat I	'G″ Zoning Amendment Bylaw No. 2462.03, 2017. Road

My comments / concerns are:



RE:

I do support the proposed development.

I do support the proposed development, subject to the comments listed below.

I do not support the proposed development.

Written submissions received from this information meeting will be considered by the Regional District Board prior to 1st reading of Amendment Bylaw No. 2462.03.

efuse MORS MON w oul 100 20 Amele eV

Feedback Forms must be completed and returned to the Regional District no later than Monday August 25, 2017

1
( A A A
ORANG HALDISTING
FIFICIS'
エクワフ

OKANAGAN.

SIMILKAMEEN

# **Feedback Form**

Regional District of Okanagan Similkameen 101 Martin Street, Penticton, BC, V2A-5J9 Tel: 250-492-0237 / Email: <u>planning@rdos.bc.ca</u>

то:	<b>Regional Distric</b>	et of Okanagan Similkar	neen	FILE NO.:	G2017.105-ZONE
FROM:	Name:	RONMAD	(please print)	RGUSO	11
i	Street Address:	7	e.	1.5	Dur
	Tel/Email:				

RE: Electoral Area "G" Zoning Amendment Bylaw No. 2462.03, 2017. 2804 Liddicoat Road

My comments / concerns are:

V

- I do support the proposed development.
- I do support the proposed development, subject to the comments listed below.
- I do not support the proposed development.

Written submissions received from this information meeting will be considered by the Regional District Board prior to 1<sup>st</sup> reading of Amendment Bylaw No. 2462.03.

Dollar X

Feedback Forms must be completed and returned to the Regional District no later than Monday August 25, 2017

DEGICH/POSIDER
RDOS

OKANAGAN.

SIMILKAMEEN

# **Feedback Form**

Regional District of Okanagan Similkameen 101 Martin Street, Penticton, BC, V2A-5J9 Tel: 250-492-0237 / Email: <u>planning@rdos.bc.ca</u>

то:	<b>Regional District o</b>	f Okanagan Similkam	een	FILE N	IO.: G2017.1	05-ZONE
FROM:	Name:	Kirston	St	pel	Q	
			(please print)			0
2	Street Address:			D	CAW	SION
	Tel/Email:			2		

RE: Electoral Area "G" Zoning Amendment Bylaw No. 2462.03, 2017. 2804 Liddicoat Road

My comments / concerns are:

- / I do support the proposed development.
- I do support the proposed development, subject to the comments listed below.
- I do not support the proposed development.

Written submissions received from this information meeting will be considered by the Regional District Board prior to 1st reading of Amendment Bylaw No. 2462.03.

0 0 N 100 NO/ nome 00

#### Feedback Forms must be completed and returned to the Regional District no later than Monday August 25, 2017



ELENCICI.	
8005	F



Regional District of Okanagan Similkameen 101 Martin Street, Penticton, BC, V2A-5J9 Tel: 250-492-0237 / Email: <u>planning@rdos.bc.ca</u>

OKANAGAN. SIMILKAMEEN TO: Regional District of Okanagan Similkameen FILE NO.: G2017.105-ZONE JCAN LADACCAT iddica FROM: Name: Street Address: Tel/Email: RE: Electoral Area "G" Zoning Amendment Bylaw No. 2462.03, 2017. 2804 Liddicoat Road My comments / concerns are: I do support the proposed development. I do support the proposed development, subject to the comments listed below. X I do not support the proposed development. Written submissions received from this information meeting will be considered by the Regional District Board prior to 1st reading of Amendment Bylaw No. 2462.03. internation activity activ NUL 7 1600 Sirals Siller 21 1218 (1) allacel OPIDENT Kite r , by hurs Feedback Forms must be completed and returned to the Regional District. //no later than Monday August 25/2017 ONP? building 121181 12:

From: Joan Liddicoat · Date: August 16, 2017 et 1-27-57 DM DDT To: Joan LIDDICOAT Subject: Zoning

To Members of the Advisory Planning Commission. Re: Zoning Bylaw Amendment -Electoral G Folio: G-06900.118 Owners: Robert and Kelly Sanders 2804 Liddicoat Road Zone: Resource Area (RA) Legal: Lot R, Plan KAP92023, Section 30, Township 52, SDYD Proposed Zoning: Resource Area Site Specific (RAs)

Dear Members,

Having reviewed all of the information provided, I request that the APC recommends to the RDOS Board of Directors that the subject development application be DENIED.

The rationale for my opinion is as follows:

1. The application is not only incomplete but it is also misleading.

The application is missing the North and South elevations, missing the floor plan for the lower level which appears to consist of a large garage (640 st Ft) and ground floor area (1700 st ft). Will this be a part of the upstairs living area, or will it be a rental space? Will it be used for business purposes such as Airbnb etc? This lower level has already been plumbed and framed with foundation work complete when the project was ceased. Calculating an UPPER level consists of over 1700 sq ft and a LOWER level of over 1700 sq ft and a total of 3500 sq. ft. This Far ExCEEDS even the proposed new zoning bylaw (190 sq m or 2045sq ft).

2. I question the applicants rationale for use?

The principle residence is a large 3 storey building with a large built in garage. Would it not be large enough to accommodate elderly parents who usually want to downsize, have a smaller living space on one level without stairs and they would be in close proximity for help. The proposed development fits none of these criteria. Most zoning requirements for secondary suites or carriage houses are significantly smaller. According to the Penticton regulations. A carriage house in a rural area are limited to 150 sq m and are located at the rear of the property of the principle residence and vehicular access is on a lane way. Building height is 7 m. Why is such a large structure with a separate roadway and with it's own separate garage for what appears to be for 3 cars considered and acceptable comparison to a secondary suite or a carriage house?

3. Finally, why would a planning department encourage that this project move forward to completion when even when complete it would not comply with any new zoning? Why approve an application which is not only incomplete but highly flawed? What president is set by allowing This application?

7HO IN

#### 4. Concerns re :services etc

wester

This property has serious issues regarding ware quality (high iron content) and water availability.

During storms we have had serious problems with water runoff down Liddicoat Road. There is an excessive amount of traffic currently and very few lots in the subdivision have been developed over the past 10 years. Many drivers speed and drive recklessly at all times of the day and night.

I believe any development proposals should protect the natural habitat of grassland and wildlife habitat, and be based on thoughtful design principles and be smaller in scale ( to reduce environmental impact). Any project approved sets the stage for future developments. Therefore I believe any zoning changes must have a good planning from the start. This proposal will only magnify current problems.

Respectfully submitted. Joan Liddicoat

. .

Where any quotech stadies ? which and the stadies ? which and ity tests induce of well water pressure any completion & and the septic tank.



**OKANAGAN** 



Regional District of Okanagan Similkameen 101 Martin Street, Penticton, BC, V2A-5J9 Tel: 250-492-0237 / Email: <u>planning@rdos.bc.ca</u>

SIMILKAMEEN TO: Regional District of Okanagan Similkameen FILE NO.: G2017.105-ZONE MAY ITTOLOCKI ART LITTOCCARbase print) FROM: Name: Street Address: Tel/Email: Electoral Area "G" Zoning Amendment Bylaw No. 2462.03, 2017. RE: 2804 Liddicoat Road My comments / concerns are: I do support the proposed development. I do support the proposed development, subject to the comments listed below. I do not support the proposed development. Written submissions received from this information meeting will be considered by the Regional District Board prior to 11 reading of Amendment Bylaw No. 2462.03. GNUL US 111140 N.M. Hullarge Prita De Cl C Feedback Forms must be completed and returned to the Regional District

no later than Monday August 25, 2017

RANDAL DETINET	Ton add for onor r annun pittining (cortion).	nilkameen	orm	
ТО:	Regional District of Okanagan Similka	meen	FILE NO.: G2017.105-ZONE	
FROM:	Name: FRANK	KEWWED (please print)	<u>y</u> ,	
	Street Address:	N	Keremeos, BC	
	Tel/Email:			
RE: Electoral Area "G" Zoning Amendment Bylaw No. 2462.03, 2017. 2804 Liddicoat Road				
My commen	ts / concerns are:			
	<u>lo</u> support the proposed development.			
Ic	<u>lo</u> support the proposed development,	subject to the c	comments listed below.	
Id	<u>lo not</u> support the proposed developme	ent.		

Written submissions received from this information meeting will be considered by the Regional District Board prior to 1<sup>st</sup> reading of Amendment Bylaw No. 2462.03.

0

Feedback Forms must be completed and returned to the Regional District no later than Monday August 25, 2017



SIMILKAMEEN



**Regional District of Okanagan Similkameen** 101 Martin Street, Penticton, BC, V2A-5J9 Tel: 250-492-0237 / Email: planning@rdos.bc.ca

Regional District of Okanagan Similkameen

FILE NO.: G2017.105-ZONE

net

FROM:

TO:

Teres Cleminson (please print)

Street Address:

Name:

Tel/Email:

Electoral Area "G" Zoning Amendment Bylaw No. 2462.03, 2017. RE: 2804 Liddicoat Road

My comments / concerns are:



I do support the proposed development.

4

I do support the proposed development, subject to the comments listed below.

I do not support the proposed development.


Written submissions received from this information meeting will be considered by the Regional District Board prior to 1st reading of Amendment Bylaw No. 2462.03.

5 rentel property reeds to ousing arm developed hore

Feedback Forms must be completed and returned to the Regional District no later than Monday August 25, 2017

Image: State of S
Street Address: <u>LIDDICOAT RD</u> KEREMED
Tel/Email:
RE: Electoral Area "G" Zoning Amendment Bylaw No. 2462.03, 2017. 2804 Liddicoat Road
My comments / concerns are:
I <u>do</u> support the proposed development.
I <u>do</u> support the proposed development, subject to the comments listed below.
I do not support the proposed development. In I have no objections to the proposed development.
Written submissions received from this information meeting will be considered by the Regional District Board prior to 1 <sup>st</sup> reading of Amendment Bylaw No. 2462.03.

#### Feedback Forms must be completed and returned to the Regional District no later than Monday August 25, 2017





Regional District of Okanagan Similkameen 101 Martin Street, Penticton, BC, V2A-5J9 Tel: 250-492-0237 / Email: planning@rdos.bc.ca

TO:	Regional District of Okanagan Similkameen	FILE NO.:	G2017.1
	2		

FROM:

05-ZONE ARY OF ELSTE. (please print) IN CUSLEIONI TRAIL FRIESEN Name: Street Address: Tel/Email: Electoral Area "G" Zoning Amendment Bylaw No. 2462.03, 2017. 2804 Liddicoat Road

My comments / concerns are:

RE:

I do support the proposed development.

I do support the proposed development, subject to the comments listed below.

I do not support the proposed development.

Written submissions received from this information meeting will be considered by the Regional District Board prior to 1st reading of Amendment Bylaw No. 2462.03.

60 Feedback Forms must be completed and returned to the Regional Distri enfor no later than Monday August 25, 2017

# Even more affordable housing options coming

#### Tara Bowie Review Staff

A new manufactured home park is one step closer to being built in Keremeos, which will be a help to the stressed housing market in the area.

Keremeos council approved a variance permit for an 11-lot park on Middle Bench Road at the most recent council meeting.

Dave Tribe owner of the park said that he hopes development will start this fall and lots sold soon after.

F

"I'm attempting to get more affordable housing from what we're seeing up on the bench," he said to council during a brief overview of the project:

Tribe said he was still working out what rental pad costs might be but that he was focussed on supplying

more housing options to people in the Lower Similkameen.

Affordable housing is a hot topic throughout the Similkameen and out in the South Okanagan and other areas of the province.

Sarah Martin, executive director for the Lower Similkameen Community Services Society said housing is needed for all ages.

The LSCSS is in the midst of a 24-unit affordable housing project that is geared towards seniors.

Work is underway to award the tender for the project in the comings weeks.

Although the project will help provide affordable housing to some elderly people in the population there is always more need, Martin said.

She specifically noted that there is a growing

need for family and non-senior housing in the community.

"There's a definite need here for housing. All of these kinds of projects can offer housing in ways that we can't and by having them we can actually get some of the people off the waiting lists. That's something we are very happy about because as we're working towards getting these units done we're thinking 'what are these people doing in the meantime,' she said.

The old taxidermy/ hotel has been repurposed over the spring and summer to offer several different living options from single occupancy to two

and three bedroom apartments.

The rents are affordable starting at around \$500 a month and increasing with the size of space rented.

"We've sent people there and it's again such a relief that they've been able to find housing," she said.

Martin said the housing and rental crunch is so dire in the community that she has staff that is unable to move to the area because they can't find a home to rent.

"There is no rental market here right now. It's concerning to think what people are doing to manage their way through this," she said.



FOR BREAKING NEWS 24/7 FOLLOW US ON @KEREMEOSNEWS

					RECEIVED Regional District
CKANAGA SIMILKAME	Regional Distr 101 Martin Street, Tel: 250-492-0237	Colbac Co	nilkameen	orm	AUG 2 2 ZU17 101 Martin Street Penticton BC V2A 5J9
то:	Regional District	of Okanagan Similka	meen	FILE NO.: G	2017.105-ZONE
FROM:	Name:	SANDRH	(please print)	ICOHI	
	Street Address:				
	Tel/Email:				
RE:	Electoral Area "G 2804 Liddicoat Ro	" Zoning Amendmo oad	ent Bylaw No.	2462.03, 2017.	
	do support the prop	posed development. posed development, proposed developme	(1.2)	comments liste	d below.
Wr		eived from this informa ard prior to 1st reading	•		
1. Is this s homes	etting a precedent f allowed?	for the rest of the 19	lots, so there	could be up to 4	40
1 ½ to : water a	2 gallons minimum p	ter to supply 2 home per minute for each d w long is he going to rly?	welling. If not,	is he hauling	
3. Size-Th	he size is larger than	n the draft stating no	greater area t	han 190.0m²	
	ner knew the land h bed, and the usage.	nad zoning before he	started to bui	ld, how it could	be
	promoting people to Then apply for rezon	o just go ahead and l ning?l	build, ignoring	the zoning by	
Protecting your ne	sonal information is an obligation	on the Regional District of Okana	ean-Similkameen take	s sectously. Our practice	s have been designed to

interstation	Calison <sup>2</sup>
50	05



Regional District of Okanagan Similkameen 101 Martin Street, Penticton, BC, V2A-5J9 Tel: 250-492-0237 / Email: <u>planning@rdos.bc.ca</u>

GAN· Tel: 250-492-0237 / Email: <u>planning@rdos.bc.ca</u> MEEN					
Regional District of Okanagan Similkameen	FILE NO.: G2017	.105-ZONE			
Name: Deverty Ren (please pri	117709 e				
Street Add					
Tel/Email:					
Electoral Area "G" Zoning Amendment Bylaw 2804 Liddicoat Road	No. 2462.03, 2017.				
ments / concerns are:					
I <u>do</u> support the proposed development.					
I <u>do</u> support the proposed development, subject to the comments listed below.					
I <u>do not</u> support the proposed development.					
Written submissions received from this information meeting will be considered by the Regional District Board prior to 1st reading of Amendment Bylaw No. 2462.03.					
	HEEN         Regional District of Okanagan Similkameen         Name:       Description         Name:       Description         Street Add         Tel/Email:       Image: Concerns are:         I do support the proposed development.       I do not support the proposed development.         I do not support the proposed development.       I do not support the proposed development.	HEEN         Regional District of Okanagan Similkameen       FILE NO.: G2017         Name:       Dederly Rentrance (please print)         Street Add			

Feedback Forms must be completed and returned to the Regional District no later than Monday August 25, 2017

Frank and
BREEDER PROFESSION
PD0S

**OKANAGAN** SIMILKAMEEN



**Regional District of Okanagan Similkameen** 101 Martin Street, Penticton, BC, V2A-5J9 Tel: 250-492-0237 / Email: planning@rdos.bc.ca

TO:	Regional District of Okanagan Similkameen		ameen	FILE NO.:	G2017.105-ZONE	
FROM:	Name:	Name: <u>Bick_Thumpson</u> (please print)				
	Street Addres	9 9 K K	2	~ ~		
	Tel/Email:					
RE:	Electoral Area ' 2804 Liddicoat I	"G" Zoning Amendm Road	ent Bylaw No. 2	2462.03, 201	7.	
My comm	nents / concerns are:					
$\Box$	I <u>do</u> support the pr	oposed development				
	I do support the p	roposed development	, subject to the co	omments lis	ted below.	

- I do support the proposed development, subject to the comments listed below.
- I do not support the proposed development.

Written submissions received from this information meeting will be considered by the Regional District Board prior to 1st reading of Amendment Bylaw No. 2462.03.

Times are tough we all could use a mortgage befor and there is nothing for rest in the arrange back
helper and there is nothing for rest in the arrainse have
a massive boosing crisis in PRC. Keremens especially the
rural areas have plenty at room for an extra for place
or two.

#### Feedback Forms must be completed and returned to the Regional District no later than Monday August 25, 2017

Chart A	
TERESONALDESTRAT	
アロのら	

OKANAGAN.

SIMILKAMEEN

opeiablo



Regional District of Okanagan Similkameen 101 Martin Street, Penticton, BC, V2A-5J9 Tel: 250-492-0237 / Email: <u>planning@rdos.bc.ca</u>

TO:	Regional District of Okanagan Similkameen FILE NO.: G2017.105-ZONE
FROM:	Name: Natasha Thrapson (please print)
	Street Address:
	Tel/Email:
RE:	Electoral Area "G" Zoning Amendment Bylaw No. 2462.03, 2017. 2804 Liddicoat Road
My comme	nts / concerns are:
I I	do support the proposed development.
	do support the proposed development, subject to the comments listed below.
	do not support the proposed development.
Wi	ritten submissions received from this information meeting will be considered by the Regional District Board prior to 1 <sup>st</sup> reading of Amendment Bylaw No. 2462.03.
There ' Buildio Provide Only Ce	is not enough housing in the area already a second dwelling on 4.1 hertares will housing to the applicants parents without egative impact on the surrounding "rura"
Septic.	and water systems so will not be taxxing

Feedback Forms must be completed and returned to the Regional District no later than Monday August 25, 2017

resource:

	Regional District of Okanagan Similkameen 101 Martin Street, Penticton, BC, V2A-5J9 Tel: 250-492-0237 / Email: planning@rdos.bc.ca
TO:	Regional District of Okanagan Similkameen FILE NO.: G2017.105-ZONE
FROM:	Name: <u>CLIFF</u> NAUND (please print)
	Street Ada
	Tel/Email:
RE:	Electoral Area "G" Zoning Amendment Bylaw No. 2462.03, 2017. 2804 Liddicoat Road ments / concerns are:
	I <u>do</u> support the proposed development.
	I <u>do</u> support the proposed development, subject to the comments listed below.
	I <u>do not</u> support the proposed development.
	Written submissions received from this information meeting will be considered by the Regional District Board prior to 1 <sup>st</sup> reading of Amendment Bylaw No. 2462.03.

Feedback Forms must be completed and returned to the Regional District no later than Monday August 25, 2017

Image: State of the street
FROM: Name: <u>GARY SANDERS</u> (please print)
Street Address:
Tel/Email:
RE: Electoral Area "G" Zoning Amendment Bylaw No. 2462.03, 2017. 2804 Liddicoat Road
My comments / concerns are:
I <u>do</u> support the proposed development.
I <u>do</u> support the proposed development, subject to the comments listed below.
I <u>do not</u> support the proposed development.
Written submissions received from this information meeting will be considered by the Regional District Board prior to 1 <sup>st</sup> reading of Amendment Bylaw No. 2462.03.
GIVE MORE TAY DULLERS TO RDOS

Feedback Forms must be completed and returned to the Regional District no later than Monday August 25, 2017

OKANA SIMILKA	Regional District of Okanagan Similkameen 101 Martin Street, Penticton, BC, V2A-5J9 GAN- Tel: 250-492-0237 / Email: <u>planning@rdos.bc.ca</u>
TO:	Regional District of Okanagan Similkameen FILE NO.: G2017.105-ZONE
FROM:	Name: Manj Hon Proctor. Keremeas BC
	Street Addre
	Tel/Email:
RE:	Electoral Area "G" Zoning Amendment Bylaw No. 2462.03, 2017. 2804 Liddicoat Road
My com	ments / concerns are:
V	I <u>do</u> support the proposed development.
	I <u>do</u> support the proposed development, subject to the comments listed below.
	I <u>do not</u> support the proposed development.
	Written submissions received from this information meeting will be considered by the Regional District Board prior to 1st reading of Amendment Bylaw No. 2462.03.

Feedback Forms must be completed and returned to the Regional District no later than Monday August 25, 2017

.

Image: State of the sector	DNE
FROM: Name: <u>LISE Kaster</u> (please print)	
Street Address:/ Tel/Email:	
RE: Electoral Area "G" Zoning Amendment Bylaw No. 2462.03, 2017. 2804 Liddicoat Road	
My comments / concerns are:	
I <u>do</u> support the proposed development.	
I do support the proposed development, subject to the comments listed below.	
I <u>do not</u> support the proposed development.	
Written submissions received from this information meeting will be considered by the Regional District Board prior to 1st reading of Amendment Bylaw No. 2462.03.	
	-

## Feedback Forms must be completed and returned to the Regional District no later than Monday August 25, 2017

SKANA	Regional District of Okanagan Similkameen 101 Martin Street, Penticton, BC, V2A-5J9 GAN• Tel: 250-492-0237 / Email: planning@rdos.bc.ca
TO:	Regional District of Okanagan Similkameen FILE NO.: G2017.105-ZONE
FROM:	Name: SUSAN CHAPPLE (please print)
	Street Address:
	Tel/Email:
RE:	Electoral Area "G" Zoning Amendment Bylaw No. 2462.03, 2017. 2804 Liddicoat Road
My com	ments / concerns are:
$\bigtriangledown$	I <u>do</u> support the proposed development.
	I <u>do</u> support the proposed development, subject to the comments listed below.
	I <u>do not</u> support the proposed development.
	Written submissions received from this information meeting will be considered by the Regional District Board prior to 1st reading of Amendment Bylaw No. 2462.03.
·····	

## Feedback Forms must be completed and returned to the Regional District no later than Monday August 25, 2017

PEOPERATES	
TO:	Regional District of Okanagan Similkameen FILE NO.: G2017.105-ZONE
FROM:	Name: <u>Shelly Clark</u> (please print)
	Street Address:
	Tel/Email:
RE:	Blectoral Area "G" Zoning Amendment Bylaw No. 2462.03, 2017. 2804 Liddicoat Road
My commen	ts / concerns are:
I I	<u>do</u> support the proposed development.
	do support the proposed development, subject to the comments listed below.
	<u>do not</u> support the proposed development.
	tten submissions received from this information meeting will be considered by the Regional District Board prior to 1ª reading of Amendment Bylaw No. 2462.03.
Kanga and Angeles and Angel	
	Feedback Forms must be completed and returned to the Regional District no later than Monday August 25, 2017

	Regional District of Okanagan Similkameen 101 Martin Street, Penticton, BC, V2A-5J9 N• Tel: 250-492-0237 / Email: planning@rdos.bc.ca
то:	Regional District of Okanagan Similkameen FILE NO.: G2017.105-ZONE
FROM:	Name: Robert Proctor (please print)
	Street Address:
	Tel/Email:
RE:	Electoral Area "G" Zoning Amendment Bylaw No. 2462.03, 2017. 2804 Liddicoat Road
1.000	nts / concerns are:
<b>(</b> ) I	<u>do</u> support the proposed development.
	<u>do</u> support the proposed development, subject to the comments listed below.
	<u>do not</u> support the proposed development.
Wr	itten submissions received from this information meeting will be considered by the Regional District Board prior to 1st reading of Amendment Bylaw No. 2462.03.

Feedback Forms must be completed and returned to the Regional District no later than Monday August 25, 2017

PERMIT		No.	ALCON A	
PRODUVORADAR		*	~~~	
	1 14 646	30.000	anser	

OKANAGAN.

SIMILKAMEEN

# **Feedback Form**

Regional District of Okanagan Similkameen 101 Martin Street, Penticton, BC, V2A-5J9 Tel: 250-492-0237 / Email: <u>planning@rdos.bc.ca</u>

TO:	Regional District	of Okanagan	Similkamee	n	FILE NO.: G20	017.105-ZONE
FROM:	Name:	MARY	ANN	+ _	TOSEPH	LUCICH
	,-		(pl	ease print)	<u></u>	1/00:
	Street Address:					12 NEMEOS
	Tel/Email:					<u></u> VOX-1/V3

RE: Electoral Area "G" Zoning Amendment Bylaw No. 2462.03, 2017. 2804 Liddicoat Road

My comments / concerns are:

V

- I do support the proposed development.
- I do support the proposed development, subject to the comments listed below.
- I do not support the proposed development.

Written submissions received from this information meeting will be considered by the Regional District Board prior to 1<sup>st</sup> reading of Amendment Bylaw No. 2462.03.

Feedback Forms must be completed and returned to the Regional District no later than Monday August 25, 2017



OKANAGAN.

SIMILKAMEEN



Regional District of Okanagan Similkameen 101 Martin Street, Penticton, BC, V2A-5J9 Tel: 250-492-0237 / Email: <u>planning@rdos.bc.ca</u>

TO:

Regional District of Okanagan Similkameen

~

FILE NO.: G2017.105-ZONE

FROM:

Howman	Una Lucian
/	(please print)
	<b>y</b>

Street Addı

Tel/Email:

Name:

RE: Electoral Area "G" Zoning Amendment Bylaw No. 2462.03, 2017. 2804 Liddicoat Road

My comments / concerns are:

- I do support the proposed development.

I do support the proposed development, subject to the comments listed below.

I do not support the proposed development.

Written submissions received from this information meeting will be considered by the Regional District Board prior to 1st reading of Amendment Bylaw No. 2462.03.

Feedback Forms must be completed and returned to the Regional District no later than Monday August 25, 2017

ARTER CONTRACTOR OF CONTRACTOR
TO: Regional District of Okanagan Similkameen FILE NO.: G2017.105-ZON
FROM: Name: MARKEL DIXON' (please print)
Street Address:
Tel/Email:
RE: Electoral Area "G" Zoning Amendment Bylaw No. 2462.03, 2017. 2804 Liddicoat Road
My comments / concerns are:
X I do support the proposed development.
[] I <u>do</u> support the proposed development, subject to the comments listed below.
I <u>do not</u> support the proposed development.
Written submissions received from this information meeting will be considered by the Regional District Board prior to 1st reading of Amendment Bylaw No. 2462.03.
UE NEED HOUSING
Feedback Forms must be completed and returned to the Regional District

no later than Monday August 25, 2017

OKANA SIMILKA	Regional District of Okanagan Similkameen 101 Martin Street, Penticton, BC, V2A-5J9 GAN- Tel: 250-492-0237 / Email: planning@rdos.bc.ca
TO:	Regional District of Okanagan Similkameen FILE NO.: G2017.105-ZONE
FROM:	Name: Daryn Sheppard. (please print)
	Street Addres
	Tel/Email:
RE:	Blectoral Area "G" Zoning Amendment Bylaw No. 2462.03, 2017. 2804 Liddicoat Road
My com	nents / concerns are:
X	I <u>do</u> support the proposed development.
	I <u>do</u> support the proposed development, subject to the comments listed below.
	I <u>do not</u> support the proposed development.
	Written submissions received from this information meeting will be considered by the Regional District Board prior to 1* reading of Amendment Bylaw No. 2462.03.

## Feedback Forms must be completed and returned to the Regional District no later than Monday August 25, 2017

etotesuvietsieor ・アロロち okanagan- similkameen	Feedback Form Regional District of Okanagan Similkameen 101 Martin Street, Penticton, BC, V2A-5J9 Tel: 250-492-0237 / Email: planning@rdos.bc.ca
TO: R	Regional District of Okanagan Similkameen FILE NO.: G2017.105-ZONE
	Jame: <u>Georgianne Sanders</u> (please print) <u>10×11</u> /0
Т	el/Email:
28	Blectoral Area "G" Zoning Amendment Bylaw No. 2462.03, 2017. 804 Liddicoat Road
My comments	/ concerns are:
🔀 I do	support the proposed development.
I do	support the proposed development, subject to the comments listed below.
[] I <u>do</u>	not support the proposed development.
	n submissions received from this information meeting will be considered by the egional District Board prior to 1 <sup>st</sup> reading of Amendment Bylaw No. 2462.03.
/ ike men be head we elder allowing Can affer by head	in apens in B.C. in Keremons has a shortage of homes for re- housing but we need low income homes for our elderly. In need a loving formily close by to protect and help us us independence but secondly. By allowing us homes use adjust will save the government thousand of dollars ping us out of the system.

CONC type of land whore Louses onductive. This 15 agricultura opionion, Off boilt land and 11 be n

over

rent-

Feedback Forms must be completed and returned to the Regional District no later than Monday August 25, 2017

where agricultural produce can be used to produce products for our commonity and Canadians. I'm hoping this proposed development goes through soon before it becomes cold and the RDOS continues to improve the zoning matricing it possible for land owners to subdivide which will help families to afford ear new housing area,

.

The second secon

REGIONAL District of Okanagan Similkameen 101 Martin Street, Penticton, BC, V2A-5J9 Tel: 250-492-0237 / Email: planning@rdos.bc.ca
TO: Regional District of Okanagan Similkameen FILE NO.: G2017.105-ZONE
FROM: Name: John Sanders (please print)
Street Address: Keremens BC. Vox 1NO
Tel/Email:
RE: Electoral Area "G" Zoning Amendment Bylaw No. 2462.03, 2017. 2804 Liddicoat Road
My comments / concerns are:
I <u>do</u> support the proposed development.
I do support the proposed development, subject to the comments listed below.
I <u>do not</u> support the proposed development.
Written submissions received from this information meeting will be considered by the Regional District Board prior to 1st reading of Amendment Bylaw No. 2462.03.
As we collected all these feedback forms the 1st
remark was "there's no rentals in our area". The second remark
was the load is a productive so this is whore horves should be walt and the third remore was they would also work
to lock after their acents or be around their children
but also have their privacy but feel secure that their
children or previts are close and able to be looked
T agree!
J. I.



**OKANAGAN** 

SIMILKAMEEN



. 1

VOX IN]

Regional District of Okanagan Similkameen 101 Martin Street, Penticton, BC, V2A-5J9 Tel: 250-492-0237 / Email: <u>planning@rdos.bc.ca</u>

TO:	Pagional District of Okanagan Similkamaan	DUD NO.	CO017 105 700 10
10.	Regional District of Okanagan Similkameen	FILE NO.;	G2017.105-ZONE

FROM:

Name:	LAURA + RAC	KANGILLE
		(please print)

Street Addres

Tel/Email:

RE: Electoral Area "G" Zoning Amendment Bylaw No. 2462.03, 2017. 2804 Liddicoat Road

My comments / concerns are:

I <u>do</u> support the proposed development.

I do support the proposed development, subject to the comments listed below.

I do not support the proposed development.

Written submissions received from this information meeting will be considered by the Regional District Board prior to 1<sup>st</sup> reading of Amendment Bylaw No. 2462.03.

Feedback Forms must be completed and returned to the Regional District no later than Monday August 25, 2017

- A A A
REGERALDELISOF
RDOS
11 Mar 1994

OKANAGAN.

SIMILKAMEEN



Regional District of Okanagan Similkameen 101 Martin Street, Penticton, BC, V2A-5J9 Tel: 250-492-0237 / Email: <u>planning@rdos.bc.ca</u>

то:	Regional District of Okanagan Similkameen FILE NO.: G2017.105-ZONE
FROM:	Name: PAT GOOD (please print)
	Street Address: <u>SC</u>
	Tel/Bmail:
RE:	Electoral Area "G" Zoning Amendment Bylaw No. 2462.03, 2017. 2804 Liddicoat Road
My commer	ts / concerns are:
	do support the proposed development.
	do support the proposed development, subject to the comments listed below.
	<u>do not</u> support the proposed development.
	tten submissions received from this information meeting will be considered by the Regional District Board prior to 1ª reading of Amendment Bylaw No. 2462.03.
I Fe This This Plip	el there should be no reason why proposal is not accepted. Land is not used for agriculture oses,

Feedback Forms must be completed and returned to the Regional District no later than Monday August 25, 2017

PD PD SIMILK	CS Regional District of Okanagan Similkameen 101 Martin Street, Ponticton, BC, V2A-5J9 VGAN• Tel: 250-492-0237 / Email: planning@rdos.bc.ca
TO:	Regional District of Okanagan Similkameen FILE NO.: G2017.105-ZONE
FROM:	
	(please print) I/ >5 BC
	Tel/Email:
RE:	Blectoral Area "G" Zoning Amendment Bylaw No. 2462.03, 2017. 2804 Liddicoat Road
My com	ments / concerns are:
V	I <u>do</u> support the proposed development.
	I do support the proposed development, subject to the comments listed below.
	I <u>do not</u> support the proposed development.
	Written submissions received from this information meeting will be considered by the Regional District Board prior to 1 <sup>st</sup> reading of Amendment Bylaw No. 2462.03.
<b>Name</b> - 1 - 1487	
•	

-

Feedback Forms must be completed and returned to the Regional District no later than Monday August 25, 2017

x 1



OKANAGAN. SIMILKAMEEN



Regional District of Okanagan Similkameen 101 Martin Street, Penticton, BC, V2A-5J9 Tel: 250-492-0237 / Email: <u>planning@rdos.bc.ca</u>

ТО:	Regional District of Okanagan Similkameen	FILE NO.:	G2017.105-ZO	NE
FROM:	Name: <u>Franki Nee</u>	edha	(Y).	
	Street Address:		24	BC
	Tel/Email:			
RE:	Electoral Area "G" Zoning Amendment Bylaw No. 2804 Liddicoat Road	2462.03, 201	7.	
My commen	ts / concerns are:			
I	<u>lo</u> support the proposed development.			
	to support the proposed development, subject to the	comments lis	sted below.	
	to not support the proposed development.			
Written submissions received from this information meeting will be considered by the Regional District Board prior to 1st reading of Amendment Bylaw No. 2462.03.				
housing	ertage of Hausing.	Lack	OFEC	brily
	/			
	· · · · · · · · · · · · · · · · · · ·			
1				

Feedback Forms must be completed and returned to the Regional District no later than Monday August 25, 2017

		1 al	-	
1.00	-	-	-	
11	44	10)(1)	10:411	stur
	-		1	ini
· · j		1	1	5
1		101		



Regional District of Okanagan Similkameen 101 Martin Street, Penticton, BC, V2A-5J9 Tel: 250-492-0237 / Email: <u>planning@rdos.bc.ca</u>

OKANAGAN SIMILKAMEE	
TO:	Regional District of Okanagan Similkameen FILE NO.: G2017.105-ZON
FROM:	Name: Robert Adams
	(please print) Street Address:
	Tel/Email:
RE:	Electoral Area "G" Zoning Amendment Bylaw No. 2462.03, 2017. 2804 Liddicoat Road
My commen	nts / concerns are:
	<u>do</u> support the proposed development.
	do support the proposed development, subject to the comments listed below.
	<u>do not</u> support the proposed development.
Wri	itten submissions received from this information meeting will be considered by the Regional District Board prior to 1st reading of Amendment Bylaw No. 2462.03.
Kerem	eas is short of housing
<b>E</b>	
1-26	List allows

Feedback Forms must be completed and returned to the Regional District no later than Monday August 25, 2017

1	
In (CO)PAUCENSON	
FID CICI	
テリワシ	

OKANAGAN.

-

## **Feedback Form**

Regional District of Okanagan Similkameen 101 Martin Street, Penticton, BC, V2A-5J9 Tel: 250-492-0237 / Email: <u>planning@rdos.bc.ca</u>

SIMILKAME	EN
TO:	Regional District of Okanagan Similkameen FILE NO.: G2017.105-ZONE
FROM:	Name: Chris Adams (please print)
	Street Address:
	Tel/Email:
RE:	Electoral Area "G" Zoning Amendment Bylaw No. 2462.03, 2017. 2804 Liddicoat Road
My comme	nts / concerns are:
r I	do support the proposed development.
[] I	do support the proposed development, subject to the comments listed below.
ΓI	do not support the proposed development.
Wr	itten submissions received from this information meeting will be considered by the Regional District Board prior to 1st reading of Amendment Bylaw No. 2462.03.
there	is a shortage of housing in keremes
•	
-	cally a
	v

Feedback Forms must be completed and returned to the Regional District no later than Monday August 25, 2017

PEOREDUCEUE .アロウ OKANAGA SIMILKAME	Regional District of Okanagan Similkameen 101 Martin Street, Penticton, BC, V2A-5J9 N. Tel: 250-492-0237 / Email: planning@rdos bc.ca
TO:	Regional District of Okanagan Similkameen FILE NO.: G2017.105-ZONE
FROM:	Name: MIKE JOHWSDW (please print)
	Street Address: <u>UCFOW</u> B. ( Tel/Email: <u>COM</u>
RE:	Electoral Area "G" Zoning Amendment Bylaw No. 2462.03, 2017. 2804 Liddicoat Road
My comme	nts / concerns are:
I I	<u>do</u> support the proposed development.
(	do support the proposed development, subject to the comments listed below.
[]	do not support the proposed development.
Wri	itten submissions received from this information meeting will be considered by the Regional District Board prior to 1st reading of Amendment Bylaw No. 2462.03.
Asim	NPLE home on FAMILY property

	1	
-	~~~~~	
1	MORAL STREET	
100.5	Construction and a second	
	25005	
, '		

OKANAGAN.

SIMILKAMEEN



Regional District of Okanagan Similkameen 101 Martin Street, Penticton, BC, V2A-5J9 Tel: 250-492-0237 / Email: <u>planning@rdos.bc.ca</u>

TO.	Decisional District of Olympican Cimulikaman	DYY TI MICH.	CO010 105 70010
TO:	Regional District of Okanagan Similkameen	FILD NU.:	G2017.105-ZONE

FROM:

Brend	0	1-f-U	6	,
1-				

(please print)

Street Address:

Tel/Email:

Name:

RE: Electoral Area "G" Zoning Amendment Bylaw No. 2462.03, 2017. 2804 Liddicoat Road

My comments / concerns are:

I <u>do</u> support the proposed development.

I do support the proposed development, subject to the comments listed below.

I do not support the proposed development.

Written submissions received from this information meeting will be considered by the Regional District Board prior to 1\* reading of Amendment Bylaw No. 2462.03.

XIPPORTI AMI ED PARENTS HUBE SUD " BEING FROM LOSE 10 FAMILY, AND 1316 ENOUGH MOUSE FOR FUTURE AUNG 1.5 GREAT 1DEA . OUR Less room AND 1055 FOR OUR. TOWN FLDERLY.

Feedback Forms must be completed and returned to the Regional District no later than Monday August 25, 2017

REGIONAL DESTREMENTS OF CONTRACT OF CONTRA	
TO: Regional District of Okanagan Similkameen FILE NO.: G2017.105-ZON	IE
FROM: Name: Robert Botton	
(please print)	1
Street Address:	NO
Tel/Email:	
RE: Electoral Area "G" Zoning Amendment Bylaw No. 2462.03, 2017. 2804 Liddicoat Road	
My comments / concerns are:	
I <u>do</u> support the proposed development.	
$\Box$ I <u>do</u> support the proposed development, subject to the comments listed below.	
I <u>do not</u> support the proposed development.	
Written submissions received from this information meeting will be considered by the Regional District Board prior to 1st reading of Amendment Bylaw No. 2462.03.	
Tamilis linne, together should always be allowed to build more than one reasonable home on ID acres on even smaller in a progressive community like K enemeos.	

PEROFERENCEPEROFERENCEPEROFERENCEPEROFERENCEPROPOSITION	orm	
TO: Regional District of Okanagan Similkameen		
FROM: Name: Willy BODRMG-	N	
Street Address:	C [-]	
Tel/Email:	2001	
RE: Electoral Area "G" Zoning Amendment Bylaw N 2804 Liddicoat Road	o. 2462.03, 2017.	
My comments / concerns are:		
I <u>do</u> support the proposed development.		
I <u>do</u> support the proposed development, subject to the comments listed below.		
I <u>do not</u> support the proposed development.		
Written submissions received from this information meeting Regional District Board prior to 1st reading of Amendme	2	
it you own it you have right,	700	

Regional District of Okanagan Similkameen 101 Martin Street, Penticton, BC, V2A-5J9 Tel: 250-492-0237 / Email: <u>planning@rdos.bc.ca</u>
TO: Regional District of Okanagan Similkameen FILE NO.: G2017.105-ZONE
FROM: Name: Lica Needhan. (please print)
Street Address:
Tel/Email:
RE:       Electoral Area "G" Zoning Amendment Bylaw No. 2462.03, 2017. 2804 Liddicoat Road         My comments / concerns are:       I do support the proposed development.         I do support the proposed development, subject to the comments listed below.         I do not support the proposed development.         I do not support the proposed development.
Written submissions received from this information meeting will be considered by the Regional District Board prior to 1st reading of Amendment Bylaw No. 2462.03.
We are lacking housing to this buin- progress is good. Also no one should, have a right to say elderly Must live with a relative or have a certain size home - or style.

Regional District of Okanagan Similkameen 101 Martin Street, Penticton, BC, V2A-5J9 Tet: 250-492-0237 / Email: planning@rdos.bc.ca	
TO: Regional District of Okanagan Similkameen FILE NO.: G2017.10	5-ZONE
FROM: Name: Darley Dox ter	-
Street Address: <	B
Tel/Email:	
RE: Electoral Area "G" Zoning Amendment Bylaw No. 2462.03, 2017. 2804 Liddicoat Road	
My comments / concerns are:	
I do support the proposed development.	
I do support the proposed development, subject to the comments listed below	<i>v</i> .
I <u>do not</u> support the proposed development.	
Written submissions received from this information meeting will be considered by the Regional District Board prior to 1st reading of Amendment Bylaw No. 2462.03.	
11's their property! They should be all a to Dild whatever they want in their prope Zenow the Survey Personally, They Pamily HUGE they Need a Dig house g	Wed TY IS

BERGERANDENSON
PDOS

OKANAGAN.

SIMILKAMEEN

# **Feedback Form**

Regional District of Okanagan Similkameen 101 Martin Street, Penticton, BC, V2A-5J9 Tel: 250-492-0237 / Email: <u>planning@rdos.bc.ca</u>

то:	Regional District of Okanagan Similkameen		FILE NO.:	G2017.105-ZONE
FROM:	Name:	Murray Willms		
	Street Address:	<u> </u>	12	
	Tel/Email:	_m.	_	

RE: Electoral Area "G" Zoning Amendment Bylaw No. 2462.03, 2017. 2804 Liddicoat Road

My comments / concerns are:

1	V
ſ	-
L	

I <u>do</u> support the proposed development.

I <u>do</u> support the proposed development, subject to the comments listed below.

I do not support the proposed development.

Written submissions received from this information meeting will be considered by the Regional District Board prior to 1<sup>st</sup> reading of Amendment Bylaw No. 2462.03.

Need evelopmen 1 own More in th avy

Feedback Forms must be completed and returned to the Regional District no later than Monday August 25, 2017

PROMUMENT PDC OKANAG SIMILKAM	Regional District of Okanagan Similkameen 101 Martin Street, Penticton, BC, V2A-5J9 AN• Tel: 250-492-0237 / Email: planning@rdos.bc.ca
то:	Regional District of Okanagan Similkameen FILE NO.: G2017.105-ZONE
FROM:	Name: Dan Mckay (please print)
	Street Address:
	Tel/Email:
RE:	Electoral Area "G" Zoning Amendment Bylaw No. 2462.03, 2017. 2804 Liddicoat Road
My comm	ients / concerns are:
$\square$	I <u>do</u> support the proposed development.
	I <u>do</u> support the proposed development, subject to the comments listed below.
	I <u>do not</u> support the proposed development.
И	Vritten submissions received from this information meeting will be considered by the Regional District Board prior to 1st reading of Amendment Bylaw No. 2462.03.
	Important too Stay Dusy.



OKANAGAN

# **Feedback Form**

Regional District of Okanagan Similkameen 101 Martin Street, Penticton, BC, V2A-5J9 Tel: 250-492-0237 / Email: <u>planning@rdos.bc.ca</u>

SIMILKA	MEEN			
TO:	Regional District of Okanagan Similkameen FILE NO.: G2017.105-ZONE			
FROM:	Name: BCB BISHOP (please print)			
	Street Address:			
	Tel/Email:			
RE:	Electoral Area "G" Zoning Amendment Bylaw No. 2462.03, 2017. 2804 Liddicoat Road			
My com	ments / concerns are:			
X	I <u>do</u> support the proposed development.			
	I do support the proposed development, subject to the comments listed below.			
	] I <u>do not</u> support the proposed development.			
3	Written submissions received from this information meeting will be considered by the Regional District Board prior to 1st reading of Amendment Bylaw No. 2462.03.			

Feedback Forms must be completed and returned to the Regional District no later than Monday August 25, 2017

	1	1000	-	1
10	i (01(e)	(1)(2)	enster	
	113	30	DE	5
25				

OKANAGAN.

## **Feedback Form**

Regional District of Okanagan Similkameen 101 Martin Street, Penticton, BC, V2A-5J9 Tel: 250-492-0237 / Email: planning@rdos.bc.ca

SIMILKA	MEEN
го:	Regional District of Okana

gan Similkameen	FILE NO.:	G2017.105-ZONE
. Ant	14	

FROM:

RE:

Name:	ERic ADBolt	
	(please print)	
Street Address:	-	, +
Tel/Email:		
Electoral Area " 2804 Liddicoat F	G″ Zoning Amendment Bylaw No. 2 Road	2462.03, 2017.
nts / concerns are:		

My commen

- I do support the proposed development.
- I do support the proposed development, subject to the comments listed below.
- I do not support the proposed development.

Written submissions received from this information meeting will be considered by the Regional District Board prior to 1st reading of Amendment Bylaw No. 2462.03.

W 60

Feedback Forms must be completed and returned to the Regional District no later than Monday August 25, 2017

	Feedback Form Regional District of Okanagan Similikameen 101 Martin Street, Penticton, BC, V2A-5J9 Tel: 250-492-0237 / Email: planning@rdos.bc.ca
TO: Re	egional District of Okanagan Similkameen FILE NO.: G2017.105-ZONE
FROM: Na	egional District of Okanagan Similkameen FILE NO.: G2017.105-ZONE ame: (please print) reet Address:
Sti	reet Address:
Te	el/Email:
	ectoral Area "G" Zoning Amendment Bylaw No. 2462.03, 2017. 04 Liddicoat Road
My comments /	concerns are:
I do s	support the proposed development.
I do s	support the proposed development, subject to the comments listed below.
I do n	not support the proposed development.
Written Regi	submissions received from this information meeting will be considered by the ional District Board prior to 1 <sup>st</sup> reading of Amendment Bylaw No. 2462.03.
	yait sapport it, thre is Easing crisis and thy far the en en dess blate hill it they wante



#### REGIONAL DISTRICT OKANAGAN-SIMILKAMEEN ELECTORAL AREA "G" ADVISORY PLANNING COMMISSION

#### MINUTES

Wednesday, August 16, 2017 at 7:30 p.m. Keremeos Health Centre 700 – 3<sup>rd</sup> Street, Keremeos, BC

#### ATTENDENCE:

E. Christenser	n, Director, Electoral Area "G"		
Members:	Chair Brad Clifton	Vice Chair Gary Lawrence	
	Walter Despot – Left at 8:45	Garry Ross	
	Jeff Rowe	Robert Quaedvlieg	
	Melodie Kolisnyk		

Staff: Chris Garrish, Planning Supervisor Kevin Taylor, Recording Secretary

#### 1. ADOPTION OF MINUTES

#### MOTION:

It was moved and seconded THAT the minutes from the Electoral Area "G" Advisory Planning Commission meeting dated May 17<sup>th</sup>, 2017, be adopted

#### CARRIED

#### 2. ADOPTION OF AGENDA

#### MOTION:

It was moved and seconded THAT the Agenda for the Electoral Area "G" Advisory Planning Commission meeting dated August 16<sup>th</sup>, 2017, be adopted.

#### CARRIED

#### 3. DEVELOPMENT APPLICATIONS

3.1 G06900.118 (G2017.105-ZONE) – Zoning Bylaw Amendment Application Gary Lawrence Recused Self from Discussion

#### MOTION:

THAT the APC recommends to the RDOS Board of Directors that the subject development application be approved with the following subjects:

- That 2<sup>nd</sup> dwelling be smaller than the primary dwelling.

#### CARRIED

#### 4. REFERRALS

#### 4.1 G2017.108-Crown – Crown Land Tenure Application

#### MOTION:

THAT the APC recommends to the RDOS Board that the proposed license of Occupation by the Barrick Gold Corporation on Crown Land near Hedley Creek is Supported

#### CARRIED

#### 5. OTHER

#### 5.1 G2017.122-ZONE

- Review of the Electoral Area "G" Zoning Bylaw No. 2462, 2008

#### **MOTION:**

THAT the APC recommends to the RDOS Board that the proposed review of Zoning Bylaw No. 2462, 2008, is supported

#### CARRIED

#### 5.2 G2017.123-ZONE

- Applying zoning to lands designated as within the Agricultural Land Reserve (ALR)
  - o Concerns regarding protection of water

#### MOTION:

THAT the APC recommend to the RDOS Board that the proposed review of implementation of an Agricultural Zone in the rural area around Keremeos is supported.

#### CARRIED

#### 6. ADJOURNMENT:

#### MOTION:

It was moved and seconded that the meeting be adjourned at 10:00 pm.

CARRIED

Advisory Planning Commission Chair

Advisory Planning Commission Recording Secretary

TO: Board of Directors

FROM: B. Newell, Chief Administrative Officer

DATE: October 5, 2017

**RE:** Zoning Bylaw Amendment – Electoral Area "H"

## Administrative Recommendation:

## THAT Bylaw No. 2498.12, 2017, Electoral Area "H" Zoning Amendment Bylaw be adopted.

Purpose:	To amend the land use on the subject property in order to formalise five RV 'pads'.			
Owners:	Michael Hoff, et al	Agent: Ecora (Graham Birds)	<u>Folio</u> : H-01095.030	
<u>Civic</u> :	3492 Princeton-Summerland Road	Legal: Lot 2, Plan KAP78220, District Lot 2076, KDYD		
Zone:	Small Holdings Two (SH2)	Proposed Zoning: Small Holdings Tw	o Site Specific (SH2s)	

## **Proposed Development:**

This application is seeking to formalize five existing RV 'pads' on the property, as well as approval for a larger "group gathering" building such as a covered eating area as well as permission for guests stay in their own RVs on a temporary non-commercial basis.

### Background:

At its meeting of May 23, 2017, the Electoral Area "H" Advisory Planning Commission (APC) resolved to recommend to the Regional District Board that this development proposal be approved.

A Public Information Meeting was held ahead of the APC meeting on May 23, 2017, and was attended by 16 members of the public, all of whom supported the subject application.

At its July 6, 2017 meeting the Regional Board gave first and second reading to Bylaw No. 2498.12, 2017.

A Public Hearing was scheduled to occur prior to the regular Regional Board meeting of August 3, 2017, at which 11 members of the public were present.

At its August 3, 2017 meeting, the Regional Board gave third reading to Bylaw No. 2498.12. Final approval of the amendment bylaw was contingent upon a letter of approval from the Interior Health Authority (IHA) with respect to the water system servicing the 5 RV 'pads'.

IHA has provided a letter approving the water system subject to a number of conditions the applicant will need to follow.

## Alternative:

THAT first, second and third readings of Bylaw No. 2498.12, 2017, Electoral Area "H" Zoning Amendment Bylaw be rescinded and the amendment bylaw be denied.



Respectfully submitted

Endorsed by:

Endorsed by:

*ERiechert* E. Riechert, Planner

C. Garrish, Planning Supervisor

B. Dollevoet, Dev. Services Manager

Attachments: No. 1 – Applicant's Site Plan

Attachment No. 1 – Applicant's Site Plan



BYLAW NO. 2498.12

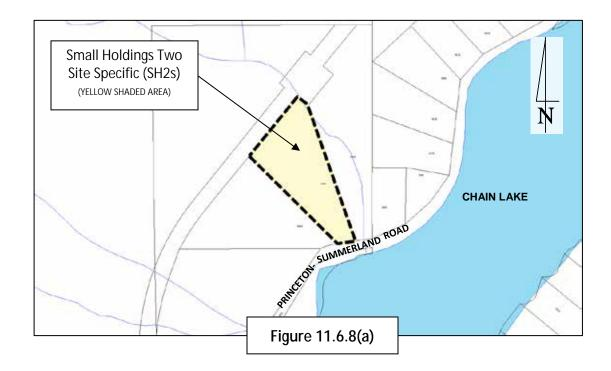
## **REGIONAL DISTRICT OF OKANAGAN-SIMILKAMEEN**

## BYLAW NO. 2498.12, 2017

## A Bylaw to amend the Electoral Area "H" Zoning Bylaw No. 2498, 2012

The REGIONAL BOARD of the Regional District of Okanagan-Similkameen in open meeting assembled ENACTS as follows:

- 1. This Bylaw may be cited for all purposes as the "Electoral Area "H" Zoning Amendment Bylaw No. 2498.12, 2017."
- 2. The Zoning Map, being Schedule '2' of the Electoral Area "H" Zoning Bylaw No. 2498, 2012, is amended by changing the land use designation on land described as Lot 2, District Lot 2076 KDYD, Plan KAP78220, and shown shaded yellow on Schedule 'Y-1', which forms part of this Bylaw, from Small Holdings Two (SH2) to Small Holdings Two Site Specific (SH2s).
- 3. The Electoral Area "H" Zoning Bylaw No. 2498, 2012, is amended by:
  - i) replacing Section 11.6.8(a) under Section 11.6. (Small Holdings Two Zone) in its entirety with the following:
    - a) in the case of land described as Lot 2, District Lot 2076 KDYD, Plan KAP78220, and shown shaded yellow on Figure 11.6.8(a):
      - i) the following principal use and no others shall be permitted on the land:
        - .1 recreation vehicle(s).
      - ii) the following accessory use and no others shall be permitted on the land:
        - .1 accessory buildings and structures, subject to 7.12.
      - iii) despite Section 11.6.4, the maximum number of recreational vehicles permitted on the subject parcel shall not exceed five (5).



READ A FIRST AND SECOND TIME this 6<sup>th</sup> day of July, 2017.

PUBLIC HEARING held on this 3<sup>rd</sup> day of August, 2017.

READ A THIRD TIME this 3<sup>rd</sup> day of August, 2017.

ADOPTED this \_\_\_\_\_ day of \_\_\_\_\_, 2017.

Board Chair

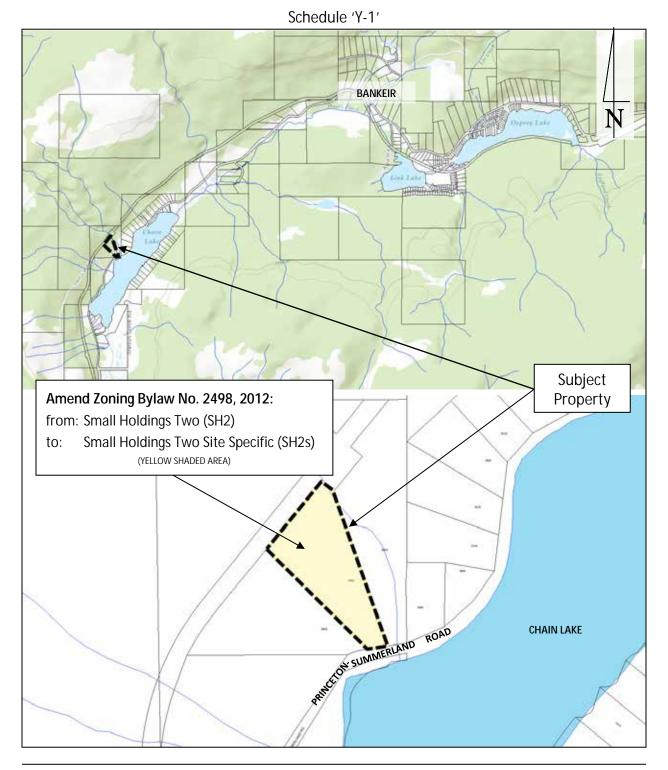
Corporate Officer

## Regional District of Okanagan-Similkameen

101 Martin St, Penticton, BC, V2A-5J9 Tel: 250-492-0237 Email: <u>info@rdos.bc.ca</u>

## Amendment Bylaw No. 2498.12, 2017

Project No: H2017.038-ZONE







## ADMINISTRATIVE REPORT

TO: Board of Directors

FROM: B. Newell, Chief Administrative Officer

DATE: October 5, 2017

**RE:** Dog Control Regulatory Bylaw 2671, 2017

### Administrative Recommendation:

THAT Bylaw No. 2671, 2017 Dog Control Bylaw No. be read a first time, a second time, a third time and adopted.

## Purpose:

The purpose of this bylaw is to specify one Dog Control Bylaw, remove reference to cats and to wild and domestic sheep, and update it to current legislation and practices related to dog ("i.e. canine") control enforcement.

## Reference:

Part 9, Division 5, of the *Local Government Act* [*RSBC 2015*] *Chapter 1* Section 48 and 49 of *Community Charter* [*SBC 2003*] *Chapter 26* 

## **Business Plan Objective:**

- 1. Optimize Customer Experience by improving our customer rating and by meeting the public need through the development and implementation of key services:
  - Majority of current complaints relate to dogs at large and dogs that display aggressive behavior;
- 2. To Provide Governance and Oversight in a Representative Democracy by encouraging electoral areas to work together:
  - Currently confusing to have three separate bylaws;
  - A dog's behaviors are the same between Electoral Areas and so the regulations should be the same;
  - One bylaw helps for consistency purposes and liability issues.

## Background:

The intent to draft a consolidated Dog Control Bylaw was introduced to the Planning and Development Committee on February 11, 2016. Discussion ensued at this meeting with concerns being raised about the probability of losing the ability to control livestock numbers and to restrict them from being at large in the two Electoral Areas not subject to zoning bylaws. To address this, a separate Animal Control Bylaw has been prepared to regulate livestock and small animals within Electoral Areas "B" and "G" and follows this report.



On February 16, 2017, the two proposed bylaws were presented to the Board and Administration was requested to solicit and obtain comments from the respective Recreation Commissions within the RDOS area. Administration has since met with the Naramata Recreation Commission, the Kaleden Recreation Commission, Okanagan Falls Recreation Commission, and the Electoral Area "G" Director's Advisory Panel. The Commissions' feedback was overall supportive and resulted with an amendment being incorporated into the bylaw as suggested from Electoral Area "G".

In Electoral Area "G", there was concern and discussion with respect to the new requirement that ALL dogs must be on a leash when not on the owners' property. This regulation may cause problems for ranchers as their dogs must be able to run free when herding cattle and rural property owners may use this bylaw as a tool to restrict the movement of their cattle through the requirement that their dog must be on a leash.

To mitigate this concern, a definition of "working dog" was added to the bylaw and an exemption provided as follows:

"Working Dog" means a dog that is used for purposes of herding livestock, or similar type of work, that requires that the dog be free of restraints in order for them to perform the work and does not include a dog working as a guard dog for commercial or private premises.

3.2 A Working Dog is not considered to be At Large provided that the dog is actively working at the time and Under Control of the Owner.

For the remaining Electoral Areas (A, B, C, and F), after multiple attempts to attend Recreation Commission meetings to present the proposed bylaw, Administration provided notice to the respective Electoral Area Directors on September 11, 2017 indicating Administration's desire to present the proposed Bylaw to the Board for potential adoption.

Should the Board wish to pursue adoption at this time, any amendment requests that may be received after adoption could be considered and incorporated at a later date.

## Analysis:

The Dog Control Bylaw has been updated to recognize current legislation, strengthen restrictions to protect the public, and to recognize current practice as indicated by other local government bylaws.

Should this bylaw be adopted, amendments to the Bylaw Notice Enforcement Bylaw will be presented to the Board in the near future.



## Alternative Recommendations:

- 1. THAT the Board of Directors not adopt the Dog Control Bylaw No. 2671, 2017;
- 2. THAT the Board of Directors refer the Dog Control Bylaw No. 2671, 2017 to the Planning and Development Committee for further discussion;
- 3. THAT the Board of Directors direct that the Dog Control Bylaw No. 2671, 2017 be amended to include the following revisions and brought back to the RDOS Board for adoption: a

### **Communication Strategy:**

- · Media release (Western News, Similkameen Spotlight)
- Online News (Castanet, InfoNet, Oliver Chronicle, Osoyoos Times)
- New "Dog Control" information pamphlet (available at licence vendor locations, RDOS office)
- RDOS website

## Respectfully submitted:

R. Aylwin, Bylaw Enforcement Coordinator

Endorsed by: Brad Dollevoet, Development Services Manager

## REGIONAL DISTRICT OF OKANAGAN-SIMILKAMEEN BYLAW NO. 2671, 2017

## A regulatory bylaw to provide the licensing and control of dogs within the Regional District of Okanagan-Similkameen Electoral Areas "A", "B", "C", "D", "E", "F" and "G".

**WHEREAS** the Regional District may, pursuant to the *Local Government Act*, enact a bylaw regulating the keeping, control and licensing of dogs; and

**WHEREAS** the *Community Charter* provides Regional Districts with special powers in relation to dangerous dogs;

**WHEREAS** the Regional District has adopted Regional District of Okanagan-Similkameen Dog Control Service Establishment Bylaw No. 2775, 2017 to establish a service for the provision of Dog Control within Electoral Areas "A", "B", "C", "D", "E", "F", and "G";

**THEREFORE BE IT RESOLVED** that the Board of the Regional District of Okanagan-Similkameen in open meeting assembled, enacts as follows:

## 1.0 CITATION:

This Bylaw shall be cited as the Regional District of Okanagan-Similkameen Dog Control Regulatory Bylaw No. 2671, 2017.

## 2.0 DEFINITIONS:

## Aggressive Dog means:

- (a) Any Dog which, without provocation, has displayed aggressive behaviour toward another Dog, Animal or person; or
- (b) Any Dog which, without provocation, has a known tendency or disposition to pursue vehicles or cyclists; or
- (c) Any Dog that, without provocation, causes Minor Injury to another Dog, Animal or person.

Altered means a Dog that has been either spayed or neutered.

Animal excludes the human species and wildlife as defined in the Wildlife Act.

Animal Shelter means a building or part thereof, including the property that the building is located on, used by the Regional District for the temporary care of dogs impounded by the Dog Control Officer and includes the vehicle that is being used to transport the Dog.

At Large means:

- (a) a Dog that, while not on the property of the Owner, is not confined within a vehicle or is not securely attached to a Leash held by a person who has the ability to restrain the Dog while the Dog is under their care; or
- (b) a Dog that is not Under Control of the Owner in a Dog Park or designated off-leash area

**Barking Excessively** means any barking, howling, yelping or crying, for 15 minutes in any given hour, that unduly disturb the peace, quiet, rest, comfort or tranquility of the surrounding neighbourhood or of persons in the vicinity.

Board means the Board of the Regional District of Okanagan-Similkameen.

**Calendar Year** means the one-year period that begins on January 1 and ends on December 31.

**Community Charter** means the *Community Charter, Chapter 26 (SBC 2003)*, as amended from time to time.

**Dangerous Dog** means a Dog that has been found to be a Dangerous Dog by a Justice of the Provincial Court of British Columbia.

**Dog** means an Animal of the canine species, including a dog-wolf or dog-coyote hybrid, and may include aggressive dog, vicious dog, and dangerous dog.

**Dog Control Officer** means a person appointed by the Board as a Dog Control Officer, Animal Control Officer or Bylaw Enforcement Officer and includes a Peace Officer, a Pound Keeper or Shelter Manager, employee, servant, agent, or contractor of the Regional District.

**Dog Park** means an area, located on Public Land, and designated by signage to be an off-leash area for dogs.

**Enclosure** means a structure at least 1.8m in height by 1.2 meter wide by 4 meters long; constructed with secure sides, and with impervious surfacing for the bottom to prevent digging; suitable for the size and strength of the dog to prevent it from escaping; having protection and shelter from the varying weather conditions; and locked to prevent entry of young children or other unauthorized persons.

**Fees and Charges Bylaw** means the current Regional District of Okanagan-Similkameen Fees and Charges Bylaw as amended from time to time.

**Guide/Service Dog** means a Dog that is used by a person with a disability to avoid hazards or to otherwise compensate for a disability as defined in the *Guide Animal Act*.

**Leash** means a device of sufficient strength and design to restrain the Dog for which it is being used, where one end is securely affixed to the Dog and the other end is being securely held by the Owner.

**Licence** means the identification tag issued for purposes of identification of a Dog and identification of the dog's Owner as indicated by the records of the Regional District.

**Minor Injury** means a physical injury to a person or Animal that includes pinches, minor localized bruising, scratches, scrapes and shallow punctures.

**Muzzled** means a humane fastening or covering device, of adequate strength, placed securely over the dog's mouth designed to prevent the Dog from biting or inflicting injury.

## Nuisance Dog means any Dog that:

- (a) has been impounded 3 or more times within the previous 12 months; or
- (b) has received 3 or more fines for barking excessively or running at large within the previous 12 months; or
- (c) has a combined total of 4 or more fines and impounds within the previous 12 months.

**Owner** means any person who owns, has in their custody, harbours, shelters or permits any Dog to remain on or about his/her land, property or premises and is not restricted to the "Owner" as identified on the Dog Licence application.

**Pound Keeper** means the employee who cares for the dogs being held at the Animal Shelter and includes a Shelter Manager and *may* include a Dog Control Officer.

**Public Land** means any highway, road, lane, street, boulevard, crescent, walkway, trail, greenbelt, park, playground, or other public place that is under ownership, lease or tenure by Provincial, Federal or Local Government(s).

Qualified Dog Trainer means, in the context of this bylaw, a person:

(a) having a degree in veterinary medicine with a special interest in animal behaviour; or

(b) a person with a degree in animal behaviour together with a minimum of 5 years supervised work experience;

and possessing a current membership to a professional behaviour organization such as the ABPC, AVSAB, DDAB or CAAB.

**Regional District** means the Regional District of Okanagan-Similkameen and may be referred to as the Regional District in the context of this bylaw.

**Serious Injury** means a physical injury to a person or Animal that includes fractures, deep punctures, lacerations and injuries that require sutures or cosmetic surgery.

**Shelter Manager** means the employee who cares for the dogs being held at the Animal Shelter and includes a Pound Keeper and *may* include a Dog Control Officer.

Unaltered Dog means an intact Dog that has not been spayed or neutered.

**Under Control** means such circumstances where the Dog responds to the Owner immediately and returns to the Owner within a reasonable time when called or signaled by the Owner, as determined by the Dog Control Officer,

**Unlicensed Dog** means a Dog for which the Licence fee for the current Calendar Year has not been issued by the Regional District.

Vicious Dog means:

- (a) Any Dog which, without provocation, has displayed aggressive behaviour toward another Dog, Animal or person on two or more occasions; or
- (b) Any Dog which, without provocation, has a known propensity, tendency or disposition to attack other animals or humans; or
- (c) Any Dog which, without provocation, has inflicted a Serious Injury to another Animal, Dog or person

## 3.0 LICENSING

- **3.1** Every Owner of a Dog within the Regional District shall obtain a Licence for the current Calendar Year, by January 1<sup>st</sup> or soon thereafter of the same year, by making application and paying the required fee as set out in the Fees and Charges Bylaw.
- **3.2** An Owner is required to obtain a Licence for each Dog that is in their care, custody or is permitted to remain on or about their property or premise.
- **3.3** Every Licence issued under this bylaw shall be for that Calendar Year specified thereon and shall expire on December 31 of the same year.

- **3.4** Where a Licence is lost, destroyed or damaged to the point that it can't be used for identification purposes, the Owner shall obtain a replacement Licence upon completion of a new Licence application and payment of the applicable fee as set out in the Fees and Charges Bylaw.
- **3.5** Before issuing a Licence for an Altered Dog, the owner may be required to furnish proof that the Dog has been spayed or neutered.
- **3.6** If an owner, that has purchased a Licence for an Unaltered Dog provides documentation from the veterinarian that the Dog has been altered within the same Calendar Year as the issued Licence, the difference in Licence fee shall be reimbursed.
- **3.7** Where the Owner of a Dog in respect of which a Licence has been issued ceases to be the Owner within the Calendar Year that the Licence is issued, the Licence may be transferred to the new Owner, at no charge, upon completion of a new Licence application.
- **3.8** Where an Owner relocates to the Regional District and produces a Licence issued to the Dog from another jurisdiction for the current Calendar Year, the Owner may obtain a Licence for the same Calendar Year, at no charge, upon completion of a new Licence application.
- **3.9** The Owner of a licenced Dog shall affix the Licence for the current Calendar Year to a collar or harness on the Dog and the Licence shall be worn by the Dog at all times.
- 3.10 Where a licenced Dog is found not wearing a current Licence, the Owner shall:
  (a) produce the Licence for the current Calendar Year; or
  (b) purchase a replacement Licence for the current Calendar Year
  When requested by the Regional District or Dog Control Officer.
- **3.11** Should a person falsify information required for licencing a Dog, the Licence shall be revoked, a new Licence purchased and a fine may be issued.

## 4.0 CONTROL AND IMPOUNDING OF DOGS

- 4.1 An Owner shall ensure that the Dog is not At Large at any time.
- **4.2** An Owner shall keep the Dog Under Control to prevent it from harassing or chasing another Animal, person, or cyclist.

- **4.3** An Owner shall keep the Dog Under Control to prevent it from injuring or killing another Animal or person.
- **4.4** Every Owner of any Dog must ensure that the Dog does not enter upon or remain on any sandy beach or swimming area located within a park unless the area is designated by signage as an off-leash area or Dog Park.
- 4.5 Every Owner of any Dog must ensure that the Dog does not enter into a playground area on Public Land where play apparatus exists, unless designated by signage to be an off-leash area or Dog Park.
- **4.6** Every Owner of any Dog must ensure that the Dog is on a leash in a park, unless designated by signage as an off-leash area or Dog Park.
- **4.7** The Dog Control Officer may determine that a Dog is a Nuisance Dog and shall inform the Owner in writing.
- **4.8** The Dog Control Officer may seize and impound any Dog found At Large.
- **4.9** The Dog Control Officer shall release any impounded Dog, when:
  - (a) a current Licence has been produced by the Owner of the Dog; and(b) all impound fees, maintenance fees, and fines related to that Dog have been paid.
- **4.10** Where an impounded dog is not released to the Owner within seventy-two (72) hours from the time the Dog is impounded, and there have been no prior arrangements made with the Shelter Manager or Dog Control Officer, the Regional District may sell or dispose of the dog in a humane manner.

## 5.0 AGGRESSIVE DOGS

- 5.1 The Owner of an Aggressive Dog shall secure the Dog by a collar and Leash that is a maximum length of one (1) metre when not on the Owner's property or in a Dog Park.
- **5.2** The Owner of an Aggressive Dog shall keep the Dog effectively Muzzled at all times when in a Public Place to prevent the Dog from biting another Dog, Animal or person.
- 5.3 The Owner of an Aggressive Dog shall ensure that the Leash referred in Section 4.1 is held by a person that is physically and mentally capable of keeping the dog Under Control.

- 5.4 When an Aggressive Dog is on the Owner's property, and not securely confined indoors, the Owner shall keep the Dog securely confined to the Owner's property by:
  - (a) keeping the Dog in a fenced or gated area, located in the back yard of the Owner's property, which is of sufficient height and strength to confine the dog; or
  - (b) erecting a fence, in the back yard of the property, of adequate height and strength, to securely contain the Dog.
- **5.5** The Owner of an Aggressive Dog shall permit the Dog Control Officer to photograph the Dog for identification purposes.
- **5.6** Where a Dog has exhibited behaviour that met the definition of an Aggressive Dog in this bylaw and;
  - (a) there have been no incidents of aggression within the previous twelve month period; or
  - (b) in the opinion of a Qualified Dog Trainer, the Dog no longer has a propensity towards aggression

the Owner may apply to the Regional District to suspend the requirements of Section 4.0 of this bylaw as it applies to an Aggressive Dog.

5.8 If the requirements of this bylaw as it applies to an Aggressive Dog are suspended pursuant to Section 4.6 of this bylaw and, subsequent to that suspension, the Dog exhibits behaviour that meets the definition of an Aggressive Dog, the requirements of this bylaw as it applies to an Aggressive Dog shall immediately apply and no further relief pursuant to Section 4.6 will be granted.

## 6.0 VICIOUS DOGS:

- 6.1 The Owner of a Vicious Dog shall secure the Dog by a collar and Leash that is a maximum length of one (1) metre and of adequate strength to restrain the Dog when not on the Owner's property.
- 6.2 The Owner of a Vicious Dog shall keep the Dog effectively Muzzled at all times when not on the Owner's property to prevent the Dog from biting another Dog, Animal or person.
- 6.3 The Owner of a Vicious Dog shall ensure that the leash referred in Section 5.1 is held by a person that is physically and mentally capable of keeping the Dog Under Control.

- 6.4 When on the Owner's property, and not securely confined indoors, the Owner shall keep the Vicious Dog securely confined in a locked Enclosure, located in a place on the Owner's property other than the front yard and located such that there is a minimum of 3 meters between the enclosure and the property line.
- **6.5** The Owner of a Vicious Dog shall ensure that the Dog is not in a Dog Park at any time.
- 6.6 The Owner of a Vicious Dog shall permit the Dog Control Officer to microchip the Dog for identification purposes and must pay for the costs associated with the microchipping prior to release of the Dog by the Pound Keeper.

## 7.0 DANGEROUS DOGS:

- **7.1** The Dog Control Officer is designated an Animal Control Officer for the purposes of Section 49 of the Community Charter.
- **7.2** The Owner of a Dangerous Dog shall secure the Dog by a collar and Leash that is a maximum length of one (1) metre and of adequate strength to restrain the Dog.
- **7.3** The owner of a Dangerous Dog shall keep the Dog effectively Muzzled at all times when not on the Owner's property to prevent the Dog from biting another Dog, Animal or person.
- 7.4 The Owner of a Dangerous Dog shall ensure that the leash referred in Section 6.2 is held by a person that is physically and mentally capable of keeping the Dog Under Control.
- **7.5** When on the Owner's property, and not securely confined indoors, the Owner shall keep the Dangerous Dog securely confined in an Enclosure, placed in a location other than the front yard on the Owner's property and located such that there is a minimum of 3 meters between the Enclosure and the property line.
- **7.6** The Owner of a Dangerous Dog shall ensure that it does not enter into any park or sandy beach / swimming area located within a park at any time.
- 7.7 The Owner of a Dangerous Dog shall ensure that the Dog is not within 300 metres of a Dog Park, at any time.
- **7.8** The Owner of a Dangerous Dog shall permit the Dog to be micro chipped and pay for all associated costs prior to release of the Dangerous Dog.

- 7.9 The Owner of a Dangerous Dog shall:
  - (a) carry liability insurance in the amount of (\$1,000,000) dollars, over the premises where the Dangerous Dog is kept; and
  - (b) provide proof of compliance with Section 6.8.1 to the Dog Control Officer prior to the release of the Dangerous Dog.

## 8.0 MISCELLANEOUS:

- 8.1 An Owner, when accompanied by a Dog on any Public Land, shall have in their possession a suitable means of facilitating the removal of the Dog feces.
- **8.2** An Owner shall provide proof of compliance with section 7.1 when requested by a Dog Control Officer.
- 8.3 An Owner shall promptly remove and dispose of their Dog feces deposited on Public Land and property other than property owned by the Dog Owner.
- 8.4 An Owner shall not permit Dog feces to accumulate on the Owner's property to the degree that the odour is noticeable on a neighbouring property.

## 9.0 ADMINISTRATION AND ENFORCEMENT:

- **9.1** The Dog Control Officer is hereby authorized to enter, at all reasonable times, upon any property in the Regional District subject to the regulations of this bylaw, in order to ascertain whether such regulations are being obeyed.
- **9.2** No person shall prevent or obstruct, or attempt to prevent or obstruct, the Dog Control Officer from the exercise or performance of his or her powers, duties or functions under this bylaw.
- **9.3** Each day's continuance of an offence under this bylaw constitutes a new and distinct offence.
- **9.4** If any section, subsection, sentence, clause or phrase of this Bylaw is, for any reason, held to be invalid by decision of any court of competent jurisdiction, the invalid portion must be severed and the decision that it is invalid will not affect the validity of the remaining portions of this Bylaw.
- **9.5** Any person who violated any provision of this bylaw commits an offence and is liable to a fine not exceeding \$10,000.00 and cost of the prosecution.

## 10.0 REPEAL:

10.1 Bylaw No. 1838, 2007 is hereby repealed.

READ A FIRST, SECOND, AND THIRD TIME this \_\_\_\_\_ day of \_\_\_\_\_, 20\_\_\_.

**ADOPTED** this \_\_\_\_\_\_ day of \_\_\_\_\_\_, 20\_\_\_.

**RDOS** Chair

Corporate Officer



## **ADMINISTRATIVE REPORT**

TO: Planning & Development Committee

FROM: B. Newell, Chief Administrative Officer

DATE: October 5, 2017

RE: Animal Control Bylaw 2763, 2017 – Adoption

#### Administrative Recommendation:

THAT the Animal Control Bylaw No. 2763, 2017, be read a first, second and third time, and be adopted.

#### Purpose:

The purpose of this bylaw is to remove sections pertaining to horses, cattle, pigs, sheep, goats and rabbits from the three *current* Animal Control Bylaws. These specific livestock and small animal restrictions currently do and will <u>only</u> apply to Electoral Areas "B" and "G" as they are the only areas paying into this service.

#### **Reference:**

Part 9, Division 5, of the Local Government Act [RSBC 2015] Chapter 1

#### **Business Plan Objective:**

To provide governance and oversight in a representative democracy by encouraging electoral areas to work together for consistency purposes and liability issues.

#### Background:

The intent to draft a specific Dog Control Bylaw was introduced to the Planning and Development Committee on February 11, 2016. Discussion at this meeting ensued with concerns being raised about removing RDOS's ability to regulate livestock on a property where these are no land use regulations and the ability to restrict them from being at large. Administration was directed to prepare an Animal Control Bylaw to address these concerns in Electoral Areas "B" and "G" and present it to the Board for further discussion.

This Animal Control Bylaw has been on hold until concerns with the Service Establishment Bylaws and review by Recreation Commissions relating to the proposed Dog Control Bylaw had been addressed. Since the Dog Control Bylaw is being brought forward for adoption, the Animal Control Bylaw is also being brought forward to the RDOS Board in the hopes that it can be approved, adopted and implemented.

#### Analysis:

Administration favors the separation of dog control from control of other animals in two separate bylaws for clarity, financial accountability and ease of enforcement.



Alternative Recommendations:

- 1. THAT the Board of Directors not adopt the Animal Control Bylaw No. 2763, 2017;
- 2. THAT the Board of Directors refer the Animal Control Bylaw No. 2763, 2017 to the Planning and Development Committee for further discussion;
- THAT the Board of Directors direct that the Animal Control Bylaw No. 2763, 2017 be amended to include the following revisions and brought back to the RDOS Board for adoption:
   a)

#### **Communication Strategy:**

- Media release (Western News, Similkameen Spotlight)
- Online News (Castanet, InfoNet)
- New Animal Control pamphlet will be created
- RDOS website

#### Respectfully submitted:

R. Aylwin, Bylaw Enforcement Coordinator

Endorsed By: Brad Dollevoet, Development Services Officer

## REGIONAL DISTRICT OF OKANAGAN-SIMILKAMEEN BYLAW NO. 2763, 2017

# A regulatory bylaw to regulate animals within Electoral Areas "B" and "G" of the Regional District of Okanagan-Similkameen.

**WHEREAS** the Regional Board may, pursuant to the *Local Government Act*, enact a bylaw regulating the keeping of livestock and other small animals and restrict them from running at large; and

WHEREAS the Regional District has adopted Regional District of Okanagan-Similkameen Animal Control Service Establishment Bylaw No. 2774 to establish a service for the control of animals in Electoral Areas "B" and "G";

**THEREFORE BE IT RESOLVED** that the Board of the Regional District of Okanagan-Similkameen in open meeting enacts as follows:

## 1.0 CITATION:

This Bylaw shall be cited as the Regional District of Okanagan-Similkameen Animal Control Regulatory Bylaw No. 2763, 2017.

## 2.0 DEFINITIONS:

Animal includes horses, cattle, pigs, sheep, goats, rabbits and excludes the human species and wildlife as defined in the *Wildlife Act*.

**Animal Control Officer** means a person appointed by the Board as an Animal Control Officer, Dog Control Officer or Bylaw Enforcement Officer and includes a Peace Officer, an employee, servant, agent, or contractor of the Regional District.

At Large means:

- (a) on property other than the owner's; or
- (b) in a public place; or
- (c) on range land without a grazing licence or other written permission from the authority having jurisdiction; or
- (d) on any other unfenced land without being securely tethered or confined on the property to prevent the animal from entering onto public land.

**Board** means the Board of the Regional District of Okanagan-Similkameen.

**Fees and Charges Bylaw** means the current Regional District of Okanagan-Similkameen Fees and Charges Bylaw as amended from time to time.

**Nuisance Animal** means an animal, or animals under the same ownership, that has been found at large more than three times within the previous 12 month period.

**Owner** means any person who owns, has in their custody, harbours, shelters or permits an Animal to remain on or about his/her land, property or premises.

**Public Land** means any highway, road, lane, street, boulevard, crescent, walkway, trail, greenbelt, park, playground, or other public place that is under ownership or lease by Provincial, Federal or Local Government(s).

**Regional District** means the Regional District of Okanagan-Similkameen and may be referred to as the Regional District in the context of this bylaw.

## 3.0 GENERAL REGULATIONS:

- 3.1 No person shall keep the following on any property less than 0.5 hectares (1.2 acres) in area:
  - (a) Any horse(s);
  - (b) Any cattle;
  - (c) Any pig(s)
  - (d) Any sheep;
  - (e) Any goat(s)
  - (f) More than ten (10) rabbits.
- 3.2 If the following animals exceed 15 animals per hectare (2.5 acres) on any parcel, or group of contiguous parcels of land, which make up a farming operation, all animals must be set back 30 meters from all property lines, and watercourses or domestic wells:
  - (a) Any horses;
  - (b) Any cattle;
  - (c) Any pigs;
  - (d) Any sheep.
- 3.3 An owner shall not permit any animal to be at large.

## 4.0 ADMINISTRATION AND ENFORCEMENT:

- **4.1** The Animal Control Officer is hereby authorized to enter, at all reasonable times, upon any property in the Regional District subject to the regulations of this bylaw, in order to ascertain whether such regulations are being obeyed.
- **4.2** No person shall prevent or obstruct, or attempt to prevent or obstruct, the Animal Control Officer from the exercise or performance of his or her powers, duties or functions under this bylaw.
- **4.3** Each day's continuance of an offence under this bylaw constitutes a new and distinct offence.
- 4.4 If any section, subsection, sentence, clause or phrase of this Bylaw is, for any reason, held to be invalid by decision of any court of competent jurisdiction, the invalid portion must be severed and the decision that it is invalid will not affect the validity of the remaining portions of this Bylaw.
- **4.5** Any person who violated any provision of this bylaw commits an offence and is liable to a fine not exceeding \$10,000.00 and cost of the prosecution.

## 5.0 REPEAL:

5.1 Bylaw No 1991, 2000 and Bylaw No. 1992, 2000, are hereby repealed.

**READ A FIRST, SECOND, AND THIRD TIME** this \_\_\_\_\_ day of \_\_\_\_\_, 20\_\_.

ADOPTED this \_\_\_\_\_\_ day of \_\_\_\_\_\_, 20\_\_\_.

**RDOS** Chair

Corporate Officer



## ADMINISTRATIVE REPORT

TO: Board of Directors

FROM: B. Newell, Chief Administrative Officer

DATE: October 5, 2017

**RE:** Amendment of RDOS Fees and Charges Bylaw No. 2771, 2017

## Administrative Recommendation:

THAT the Regional District of Okanagan-Similkameen Fees and Charges Amendment Bylaw No. 2771.01, 2017 be read a first, second and third time and be adopted.

#### Purpose:

To update the Naramata Cemetery Fees and Charges to comply with requirements from Consumer Protection BC.

#### Reference:

Local Government Act

## Background:

Through the *Local Government Act*, the Regional District has the authority to impose fees and charges for services that are provided. The Fees and Charges Bylaw No. 2771, 2017 was adopted by the Board of Directors on March 16, 2017.

On July 27, 2017, Consumer Protection BC completed a compliance inspection at the Regional District. Consumer Protection BC is the regulatory authority responsible for the administration and enforcement of the *Business Practices and Consumer Protection Act* (BPCPA), the *Cremation Interment and Funeral Services Act* (CIFSA), and the Cremation Interment Funeral Services Regulations (CIFSR).

## Analysis:

The compliance inspection identified two items that needed adjusting in the Fees and Charges Bylaw No. 2771, 2017 for the Naramata Cemetery fees.

The specific details are as follows: Under the **Cremation**, **Interment and Funeral Services Regulation** 



## Identification of affiliation

**12** (1) A person who is an operator, a funeral provider or a memorial dealer must clearly state his or her business address, in all directories, and advertising and marketing materials. Inspection found the cemetery price list did not include the licensee's business address.

<u>Update Required</u>: The Regional District office address and cemetery address to be added to the Fees and Charges page for the Naramata cemetery.

## Required amount of contribution to care funds

**20** (2) Except as provided in subsection (3), an operator that has a care fund for a cemetery must, for each right of interment at the cemetery that is sold, make a deposit to that fund of not less than 25% of the selling price of the right of interment.

Inspection found that the care fund contributions for a burial plot: resident, and a cremation plot: resident, are both less than the required 25% of the selling price of the right of interment.

<u>Update Required:</u> The contribution to the care fund needed to be changed for the Resident Burial Plot from \$120 to \$124 and the Resident Cremation Plot from \$40 to \$42.

Fees and Charges Bylaw No. 2771.01, 2017 incorporates these two required changes to become compliant with the applicable regulations for the Naramata cemetery.

## **Communication Strategy:**

A letter detailing the changes will be sent to Consumer Protection BC with the updated bylaw after it is adopted by the Board of Directors.

## Respectfully submitted:

## Liisa Bloomfield

L. Bloomfield, Engineer

#### REGIONAL DISTRICT OF OKANAGAN-SIMILKAMEEN

BYLAW NO. 2771.01, 2017

A bylaw to amend Regional District of Okanagan-Similkameen Fees and Charges Bylaw No. 2771, 2017.

The Board of the Regional District of Okanagan-Similkameen in open meeting assembled enacts as follows:

#### 1.0 CITATION

1.1 This Bylaw shall be cited as the **Regional District of Okanagan-Similkameen Fees** and Charges Amendment Bylaw No. 2771.01, 2017.

#### 2.0 – INTERPRETATION

required amendments for licensee's business address identified on cemetery price list and increase amount of contribution to care fund for a burial plot: resident, and a cremation plot: resident for compliance of the *Business Practices and Consumer Protection Act* and the *Cremation Interment Funeral Services Regulation* 

#### 2.1 Schedule 5

#### Section 5 Naramata Cemetery

1.0 – Naramata Cemetery

Amended to insert below title, Regional District of Okanagan-Similkameen, 101 Martin Street, Penticton, BC, V2A 5J9 and Naramata Cemetery located at 3315 Bartlett Road, Naramata, BC

- 1.1 PLOT RESERVATION LICENSE FEES:
  - Amended to:

Burial Plot: resident (\$124 allocated to reserve)\$495Cremation Plot: resident (\$42 allocated to reserve)\$165

**READ A FIRST, SECOND, AND THIRD TIME** this xxx day of xxx, 2017.

**ADOPTED** this xxx day of xxx, 2017.

RDOS Board Chair

**Corporate Officer** 

#### APPENDIX 'A' Regional District of Okanagan-Similkameen Fees and Charges Amendment Bylaw No. 2771.01, 2017

## Section 5 – Cemetery Fees

1.0	Reg	Imata Cemetery gional District of Okanagan-Similkameen, 101 Martin Street, Penticton ramata Cemetery located at 3315 Bartlett Road, Naramata, BC	3ylaw 2023 , BC, V2A 5J9
	1.1	PLOT RESERVATION LICENSE FEES:	
		Burial Plot: resident (\$124 allocated to reserve)	\$495
		Burial Plot non-resident (\$240 allocated to reserve)	\$660
		Cremation Plot: resident (\$42 allocated to reserve)	\$165
		Cremation Plot non-resident (\$80 allocated to reserve)	\$220
	1.2	INTERMENT OPENING AND CLOSING FEES:	
		Burial Plot: 240 cm depth or greater	\$660
		Cremation Plot:	\$110
	1.3	EXHUMATION OR DISINTERMENT OPENING AND CLOSING FEES:	
		Burial Plot:	\$650
		Cremation Plot:	\$150
	1.4	OPENING OR CLOSING FOR INTERMENT/ EXHUMATION/DISINTERMENT OTHER THAN DURING NORMAL BUSINESS HOURS:	
		Fee in addition to that applicable under item 1.2 or 1.3 above for burial plot:	\$220
		Fee in addition to that applicable under item 2 or 3 above for cremation plot:	\$220
	1.5	ISSUANCE OF LICENSE/PERMIT OTHER THAN DURING NORI BUSINESS HOURS, OR LESS THAN 24 HOURS PRIOR TO INTERMENT:	
		Fee in addition to that applicable under item 1, 2 or 4 above:	\$100
	1.6	<b>INSTALLATION OF MEMORIAL MARKER:</b> (\$10 allocated to reserve)	\$94
	1.7	GRAVE LINER:	\$275

## 1.8 CREMATION URN VAULT:

	Small	\$	55
	Regular	\$	65
	Large	\$	80
1.9	PICTURE OF INTERRED FOR INTERNET		
	one time charge (optional)	\$	50
2.0	ТЕХТ		
	for internment to a maximum of 200 words, (optional)	\$	50
2.1	SCATTERING GARDEN		
	Fee for Scattering Garden Plaque	\$2	200
	Fee for Scattering Gardens Care Fund	\$	50



## ADMINISTRATIVE REPORT

TO: Board of Directors

FROM: B. Newell, Chief Administrative Officer

DATE: October 5, 2017

RE: Olalla Local Community Commission By-Election Result

#### For information only.

#### Purpose:

To advise the Board that Neil Gair was elected by acclamation as a Commissioner on the Olalla Local Community Commission.

#### Reference:

Declaration of Election by Acclamation

#### Background:

The Olalla Local Community Commission, established by the Regional District in 1995 has been delegated administrative powers with respect to the supply, treatment, conveyance and distribution of water, not including the responsibilities of financial administration as defined in section 237 of the *Local Government Act*. The Commission is responsible to prepare and submit to the Board of Directors annually, a proposed provisional budget for the Olalla Water System Service.

The Commission consists of 4 elected commissioners and the election of the commissioners is held in the same manner and at the same time as general local elections, with the next election to be held October 2018.

Because of a vacancy on the Commission due to the resignation of Bev Fraser in July 2017, the Regional District planned to hold a by-election for the office of Commissioner. The nomination period to receive nominations for Commissioner was September 5 to September 15, 2017. At the close of the nomination period, the Regional District had received one nomination. As a result, Neil Gair as been declared elected by acclamation.

The four commissioners currently on the Olalla Local Community Commission are Stanley Bobowski, Kevin Hoffman, Beverly Stewart, and Neil Gair.

#### **Respectfully submitted:**

C. Malden, Manager of Legislative Services



## DECLARATION OF ELECTION BY ACCLAMATION

I, Christy Malden Chief Election Officer for the Regional District of Okanagan-Similkameen, do hereby declare, pursuant to Section 98 of the *Local Government Act*, the following candidate elected by acclamation:

Office of Olalla Local Community Commissioner for the term ending in Fall, 2018

Neil Gair

Given under my hand at Penticton, British Columbia, this 15<sup>th</sup> day of September, 2017.

Christy Malden Chief Election Officer

## ADMINISTRATIVE REPORT



TO: Board of Directors

**FROM:** B. Newell, Chief Administrative Officer

DATE: October 5, 2017

**SUBJECT:** Electoral Area "D" Division – For Information Only

#### Reference

Appendix 'A'	Public Consultation Summary
Enclosure 1.	Administrative Report of October 6, 2016
Enclosure 2	Administrative Report of July 20, 2017

#### Background:

At the Board meeting of October 6, 2016 the Board resolved to proceed with an application to the Province for a boundary change for Electoral Area "D"; dividing the area into two parts consistent with Official Community Plan Service Areas D1 and D2. The Province was advised of this request and are in receipt of all the material to date with respect to the division.

As part of that application, a public consultation process was to be conducted, as changes to the boundaries of an electoral area could reasonably be expected to have impacts with respect to governance and service delivery, as well as overall cost to citizens.

#### Analysis:

This consultation process, which consisted of four interrelated project phases, is now complete and a summary is appended to this report for the Board's information.

A copy of the literature which was mailed out to all citizens or distributed through other community means can be viewed on the <u>Area "D" Division webpage</u>. As approximately half of the Penticton Indian Band reserve land is within Electoral Area "D", the Band was advised of the process underway and RDOS staff worked with the Band communications department to provide all materials for distribution to community members.

#### **Next Steps**

All materials will be forwarded to the Ministry and is expected to proceed through Cabinet to obtain an Order in Council early in 2018, to come into effect for the 2018 General Local Elections.

## Respectfully submitted:

" Christy Malden"

C. Malden, Manager of Legislative Services

## **Regional District of Okanagan-Similkameen** - Electoral Area "D" Division

# Public Consultation Summary Prepared by: Juliet Anderton Consulting Inc. September 21, 2017

#### TABLE OF CONTENTS

- 1.0 INTRODUCTION
- 2.0 PUBLIC CONSULTATION PROCESS
- 3.0 **PROJECT STAKEHOLDERS** 
  - 3.1 Project Resource Team
  - 3.2 Local Residents
  - 3.3 First Nations

#### 4.0 PUBLIC FEEDBACK

- 4.1 Profile of Respondents
- 4.2 Representation
- 4.3 Communication with Staff
- 4.4 Cost-Benefit
- 4.5 Overall Support
- **4.6 Comment Themes**

#### 5.0 NEXT STEPS

#### **LIST OF FIGURES**

Figure 1.0 – Public Consultation Process Figure 2.0 – Project Notification and Participation Figure 3.0 – Place of Residence Figure 4.0 – Information and Education Figure 5.0 – Population Size and Representation Figure 6.0 – Unique Community Views and Representation Figure 7.0 – Communication with Staff Figure 8.0 – Cost-Benefit Figure 9.0 – Overall Support

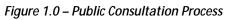
## **1.0 INTRODUCTION**

In 2016, the Regional District of Okanagan-Similkameen (RDOS) concluded the Electoral Area "D" Governance Study. One of the outcomes of the Governance Study was a recommendation by the Study Committee to consider a boundary change for Area "D". In 2017, prior to moving forward with a request to the Province for such a change, the RDOS further investigated the implications of a division aligning with the current geographic boundaries of the D-1 and D-2 Official Community Plans. At this time, the RDOS also undertook a public involvement process to share information and understand public support for the proposed division. The following document, prepared by Juliet Anderton Consulting Inc., summarizes public input and provides background information on the consultation process, and the associated communication and notification methods.

## 2.0 PUBLIC CONSULTATION PROCESS

The public consultation process was designed and implemented through four phases, over the course of approximately five months. Implementation began in May 2017 and was complete in September 2017. *Figure 1.0 – Public Consultation Process,* provides an overview of the process.





## 3.0 PROJECT STAKEHOLDERS

## 3.1 Project Resource Team

The project resource team provided a focus for understanding the existing and proposed geographic, demographic and fiscal context for the proposed division of Area "D." The team also assessed the impacts on RDOS services, supported the distribution of hard copy information and coordinated the on-line project presence.

The resource team included the:

- Manager of Legislative Services, Christy Malden
- Rural Services Manager, Shona Schleppe
- Legislative Services Administrative Assistant, Christie Lang
- Information Services Manager, Tim Bouwmeester
- Finance Supervisor, Noelle Evans-MacEwan
- Accountant, John Cote

## **3.2 Local Residents**

Residents and property owners of Kaleden, Okanagan Falls, Twin Lakes, Lakeshore Highlands, Heritage Hills, Vintage Views, Upper Carmi, Skaha Estates, Vaseux Lake, St. Andrews, Apex and surrounding areas were invited to participate in the project through an information brochure, online survey, project website, two public open house events and a one-on-one information distribution event at the local IGA store. Approximately 4000 information brochures and open house invitations were mailed directly to property owners and residents and paid and unpaid advertising was posted in local papers. Open house events included a series of information boards, one-on-one discussions with RDOS staff and the project consultant, a PowerPoint presentation, a group question and answer period and an open house survey.

Approximately 26 people participated in the September 12, 2017 open house hosted at the Kaleden Community Hall and approximately 27 people participated in the September 12, 2017 open house hosted at the Okanagan Falls Community Hall. Approximately 20 people were engaged through the one-on-one event at the local IGA on September 6, 2017, and 50 people responded to the survey. *Figure 2.0 - Project Notification and Participation* lists the public consultation events, the feedback tools, the communication and notification methods, and the levels of participation achieved.

Public Involvement Events (2017)	Notification Methods	PARTICIPATION	Stakeholder Organizations Emails	Website Updates Website Calendar Website News Item	Facebook Twitter Updates	Penticton Western	Penticton Herald (2x)	Skaha Matters	Notice at Post Office Seniors Centre Community Centre Local Businesses
August	Brochure Distribution	4,000 (mailed)	1	1	1	~	~	~	1
August	Grocery store one-on-one	20	-	-	-	-	-	-	-
August/September	On-line Survey	50	1	1	1	1	1	1	1
September	Open House/Presentation – Kaleden	26	1	1	1	1	1	~	1
September	Open House/Presentation – Okanagan Falls	27	1	1	1	1	1	5	1

Figuro 2 (	) - Project	Notification	and Partici	nation
riyure z.u		Notification	απά Γαι τιση	Jation

## **3.3 First Nations**

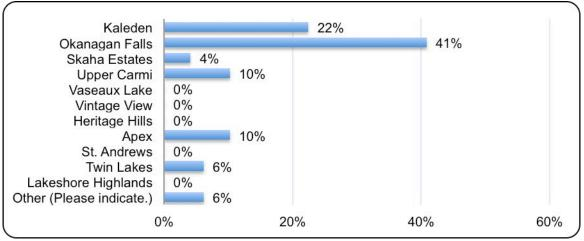
At the onset of the public involvement process, a letter was sent to the Penticton Indian Band to notify the Band of the commencement of Electoral Area "D" division project and the engagement activities, and to invite the Band to participate in the process. Information brochures and surveys were provided to the Band's Communication Coordinator to place in the Band office and distribute to the community at their discretion. A project advertisement was also placed in the Band newsletter notifying readers of the open houses and survey opportunity. Comments had not been received from the Penticton Indian Band at the time this report was prepared.

## 4.0 PUBLIC FEEDBACK

The majority of public feedback was received through the project online survey and the open house survey, the question and answer sessions at each of the open houses and the one-on-one consultations at the open houses and the local IGA. The online survey was open for six weeks, from Monday, August 7, 2017, until Friday, September 15, 2017. In total, 50 individual responses were received. The following sections summarize the survey results; the outcomes of the one-on-one conversations and group discussions are also summarized below.

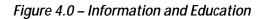
## 4.1 Profile of Respondents

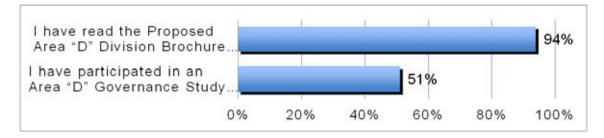
Together, Okanagan Falls and Kaleden accounted for 63% of all responses. Apex represented 10% of respondents, as did Upper Carmi. Twin Lakes accounted for 6% of respondents. Almost all respondents indicated they had read the Electoral Area "D" Division Brochure (summer 2017) and approximately half indicated they participated in the Electoral Area "D" Governance Study Open Houses that took place in the spring of 2016 and/or that they had read Governance Study background documents.





"Other" communities included Willowbrook.



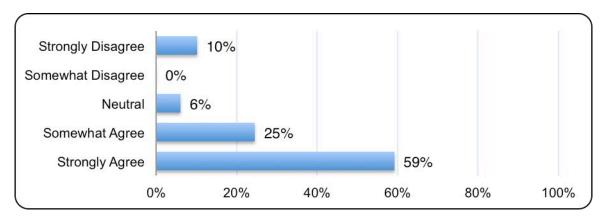


## 4.2 Representation

Respondents were asked about their views concerning fair representation in Electoral Area "D". Almost 85% of respondents strongly agreed or somewhat agreed that Area "D" has reached a *population size* that is too large for one electoral area director to fairly represent the views and interests of all the communities; 10% strongly disagreed and 6% were neutral. Similar responses were received when respondents were asked about their views concerning the *unique interests* of the various Area "D" communities. 88% strongly agreed or somewhat agreed that the Area "D" the proposal would allow the unique interests to be better represented as decisions are made by the RDOS Board of Directors; 12% strongly disagreed or somewhat disagreed.

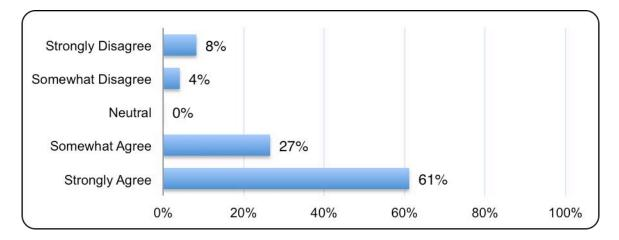
## Figure 5.0 – Population Size and Representation

The population of Electoral Area "D", at close to 6,600 residents, has reached a size that is too large for one area director to fairly represent the views and interests of all Area "D" communities.



#### Figure 6.0 – Unique Community Views and Representation

The proposal to divide Electoral Area "D" into two new electoral areas, each with its own area director, will allow the unique interests and views of existing Area "D" communities to be better represented as decisions are made by the RDOS Board of Directors.

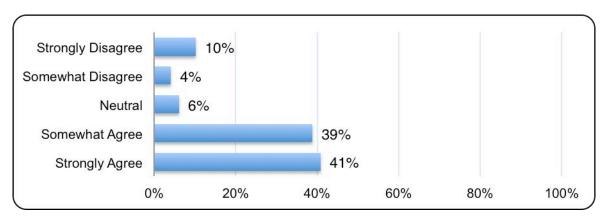


## 4.3 Communication with Staff

Respondents were asked about their views concerning communication with RDOS staff. 80% of respondents strongly agreed or somewhat agreed that a division would improve communication between local residents and RDOS staff; 14% strongly disagreed or somewhat disagreed and 6% were neutral.

#### Figure 7.0 – Communication with Staff

The proposal to divide Electoral Area "D" into two new electoral areas, each with its own area director, will improve communication between local residents and RDOS staff.

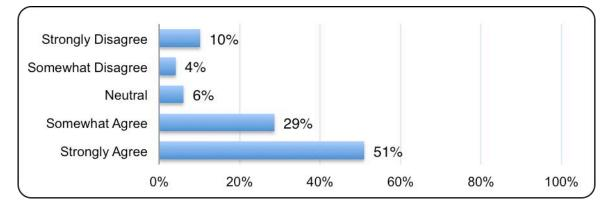


## 4.4 Cost - Benefit

When respondents were asked about whether they believed that the cost of the proposed division justified the benefits, again 80% of respondents strongly agreed or somewhat agreed additional costs were justified; 14% strongly disagreed or somewhat disagreed and 6% were neutral.

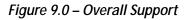
#### Figure 8.0 – Cost-Benefit

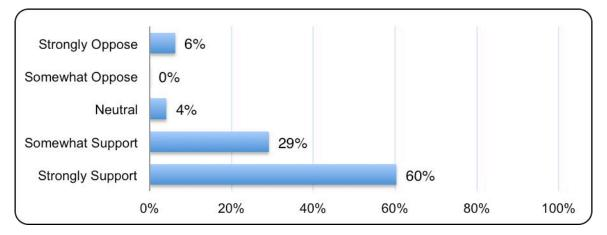
The benefits of the proposed division of Electoral Area "D" into two new electoral areas justify the estimated cost of a new area director, a new alternate director, and a new advisory planning commission. Background: For an average residential property (valued at approx. \$370,000), the RDOS local service cost (based on estimated 2017 figures) to taxpayers who live in the existing Area "D" is estimated to be approximately \$1.68 to cover the cost of an additional electoral area director, a new alternate director and a new advisory planning commission.



#### 4.5 Overall Support

The final multiple choice survey question asked respondents to indicate their overall level of support for the proposed division of Electoral Area "D" into two new electoral areas. Almost 90% of respondents indicated they strongly supported or somewhat supported the proposed division; only 6% strongly opposed or somewhat opposed the proposal and 4% were neutral.





#### **4.6 Comment Themes**

In addition to expressing their views on the structured multiple-choice questions outlined in the survey, respondents were provided an opportunity to express written comments on aspects of the proposal that were of particular importance to them. The following section highlights comments expressed by respondents through the written survey comments as well as the verbal comments expressed through the Q&A sessions at the open houses, and the one-on-one discussion at the open house and IGA.

#### General Support for Proposal

There were a number of comments in support of the proposed division. Some noted the effectiveness of the existing director in listening and acting on citizens concerns, despite of the vast area and population to be represented. Comments suggested that the effectiveness of future representatives would depend on the nature of the future Area "D" and "I" directors themselves and the future planning commissions. One respondent encouraged the new Area "I" director to familiarize themselves with the responsibilities of Apex Mountain Resort and the Provincial Resource Ministries, especially, the Ministry of Forests, Lands, Natural Resource Operations and Rural Development.

## Cooperation Between the Two New Areas

Some noted their hopes for continued cooperation on the major projects and issues that are of a concern to both areas (e.g. sewer projects, parks, water, fire protection, roads etc.).

#### Support for Smaller Government

Some respondents commented on the desire for smaller government and "bureaucracy", noting the size of the RDOS Board as a detriment to getting things done and suggesting one director for Area "D" is currently right on target.

#### Costs

There was also some concern that the assessment base of the future Area "I" would be insufficient to support future services.

One respondent noted they were skeptical of only "slight" cost increases, while another noted that some efficiencies could result where communities could choose services that were more tailored to their needs. A third respondent stated that the RDOS should commit to practices that show tax dollars are spent to benefit local taxpayers not neighbouring communities (e.g., acquisition of parkland).

#### Location of Divisions

One respondent noted they believed that residents in Kaleden should remain a part of Area "D" and another noted residents along Green Lake Road should remain in Area "D.

## 5.0 NEXT STEPS

The Electoral Area "D" proposed division public consultation process was designed to provide opportunities for interested Area "D" residents and property owners to express their views prior to the RDOS Board of Directors moving forward with a request to the Province. RDOS staff and the Board will reference and consider these views as they move forward to evaluate next steps.


#### ADMINISTRATIVE REPORT

TO: Corporate Services Committee

FROM: B. Newell, Chief Administrative Officer

DATE: October 6, 2016

**SUBJECT:** Electoral Area "D" Governance Study



THAT the Regional District of Okanagan Similkameen proceed with an application for a boundary change for Electoral Area "D"; dividing the area into two parts consistent with Official Community Plan Service Areas D1 and D2.

#### Reference

- 1. <u>Electoral Area "D" Governance Study Committee Report</u>
- 2. <u>LeftSide Partners Consultants Report</u>

#### Background

At UBCM in 2014, the Board met with Minister for Community, Sport and Cultural Development to discuss concerns over the future governance for the residents of Okanagan Falls, and the Minister confirmed support for a governance study process. In the spring of 2015, administration and the Electoral Area Director and Alternate met with Ministry staff to outline the process and guidelines for the study and expanded the scope to include the entire electoral area. The Board endorsed a terms of reference for a governance study committee, and appointed 10 citizens from within that electoral area. A consultant was retained and work began.

The goal of the study was to inform the RDOS Board of Directors of the range of issues that are of greatest concern to citizens in Area "D", how citizens envision future governance and services provision, and the nature of citizen feedback on proposed future options.

Early in the process, the Committee and the Consultants developed a public engagement strategy which involved a combination of approaches including a webpage, surveys, newsletters, three governance forums (in various communities) and a summary of community input/survey results for the public.

The involvement objectives of the public engagement strategy were to ensure participants had the opportunity to clearly understand the current Area "D" governance and service provision framework and to encourage input that would shape the development of options for future governance and service provision, within the regional district framework.

To ensure that residents in all parts of Electoral Area "D" were provided the information and materials needed to take part in the process, the committee appointed 'Community Champions' for each area. The 'Community Champion' efforts involve each committee member taking on responsibility for a designated community and/or outlying area, distributing Fact Sheets and surveys, making contacts

and established themselves as a willing sounding board for any questions or comments from those citizens. The Community Champions spent a significant amount of time talking with different groups in those areas, attending community associations and other meetings to relay the information about the purpose and goals of the study.

## Analysis

The Committee concurred with the findings in the consultants' report and included the following recommendations in their report to the Board.

**Boundary Change** - the committee recommended that the Board consider a boundary change involving Area "D" that creates at least one additional electoral area, and addresses the imbalance of representation, and the diversity of communities encompassed within one electoral area.

Electoral Area "D" has the highest population of the eight electoral areas which range from 1,140 (Electoral Area "B" – Cawston) to Area "D" at 5,717, based on 2011 census data.

While various options were proposed, including a north-south split, adjustments to neighbouring electoral areas, the creation of a separate electoral area for Okanagan Falls and for Apex, the preferred public option was to use the planning division of D1 and D2.

Changes to the boundaries of an electoral area may have significant impacts to neighbouring electoral areas and municipalities, and the Board may want to consider requesting funds for a region wide boundary study to determine the best fit for each of the small outlying areas which have been identified in the governance study such as Upper Carmi and Apex.

Consideration could be given to reviewing the current boundary between Electoral Area "D" and "F" with regard to the Penticton Indian Band.

*Water* - The committee recommended that a committee be created to facilitate collaboration on water, with a representative from the RDOS, Interior Health Authority, Improvement Districts and private water purveyors.

The Regional District has one small water system within Electoral Area "D" at this time (Sun Valley) and may see a value in partnering in this type of collaborative arrangement. However, improvement/irrigation districts and Interior Health are their own forms of government, each with their own regulations; therefore, the Regional District would not be an overseer.

The consultant's report identified options with respect to improved service delivery which would be achieved simply with the creation of new services or adjustments of existing services. The committee formulated recommendations based on community input and the consultant's report, and these should be explored by staff to ensure feasibility.

*Fire Services - The committee recommended that the Board review fire services to determine options for areas that remain unprotected.* 

**Roads** – the committee recommended that the Board work together with the Ministry of Transport and Infrastructure to identify some key safety projects that are possible in Okanagan Falls and other projects that align with the Revitalization Plan and other community initiatives; and that the Board develop a stronger form of leverage in dealing with the Ministry of Transport and Infrastructure with regard to roads and highways issues throughout Electoral Area "D".

**Policing** – the committee recommended that the Board work toward increasing police presence in Area "D".

**Bylaw Enforcement** – the committee recommended that the Board review ways to improve the levels of bylaw enforcement to address bylaw enforcement issues.

*Landfill* – the committee recommended that the Board review the demand for adding weekend hours to the Okanagan Falls landfill.

**Committees/Commissions** - the committee recommended that the Board consult with the communities of Okanagan Falls and Apex regarding the feasibility of creating a committee or commission for each of these communities as a tool to provide opportunities for community input, identify local concerns, enhance local control and seek resolution to multi-jurisdictional issues.

**Communications** – the committee recommended that the Board focus the Region's communication efforts to clarify roles, educate residents on what services they receive (and from which agency) and how the residents may influence that process.

#### Summary

Administration would like to commend the Electoral Area "D" Governance Committee and Leftside Partners for their tireless efforts to bring awareness of the services and governance to the citizens of Electoral Area "D" and their work in formulating recommendations to the Board. Acknowledgement and thanks are also extended to the citizens of Electoral Area "D" who came out to the open houses, participated in the surveys and attended the monthly meetings of the committee.

#### Alternatives:

THAT status quo be maintained.

#### **Respectfully submitted:**

"Christy Malden"

C. Malden, Manager of Legislative Services

## ADMINISTRATIVE REPORT



TO: Board of Directors

**FROM:** B. Newell, Chief Administrative Officer

DATE: July 20, 2017

**SUBJECT:** Electoral Area "D" Division – For Information Only

#### Reference

- 1. <u>Electoral Area "D" Governance Study Administrative Report Oct/16</u>
- 2. <u>Electoral Area "D" Governance Study Committee Report Sept/16</u>
- 3. <u>LeftSide Partners Consultants Report Aug/16</u>

#### Background

In the spring of 2015, with funding and support from the Province, Regional District representatives met with Ministry staff to outline the process to commence an Area "D" Governance study.

Early in the process, an advisory committee consisting of Area "D" residents was formed and a consultant retained to assist with the identification of the range of issues of greatest concern to citizens in Area "D", how citizens envision future governance and services provision, and the nature of citizen feedback on proposed future options.

The consultant's findings and committee recommendations included 9 points relating to Water, Fire Services, Roads, Policing and Bylaw Enforcement, Landfill hours, Committee and Commission structure, and Boundary adjustments. Many of the recommendations have been implemented or are in progress.

With respect to boundary adjustments, the committee recommended that the Board consider a boundary change involving Area "D" that would create at least one additional electoral area, and address the imbalance of representation, and the diversity of communities encompassed within one electoral area.

While various options were proposed, including a north-south split, adjustments to neighbouring electoral areas, the creation of a separate electoral area for Okanagan Falls and for Apex, the preferred public option was to use the existing RDOS planning division of D1 and D2.

#### Analysis:

Because changes to the boundaries of an electoral area can be expected to have impacts with respect to governance and service delivery, as well as cost to citizens, a rationale for and potential effects of a change to boundaries must be developed.

The information provided to the Minister for consideration will include:

## 1. Boundary Changes Defined.

Defining of the new Electoral Area boundary change, including mapping which clearly identifies the line of division, the new naming convention and the reasons for the split. **Appendix 'A'** of this report outlines the proposed boundary division.

## 2. Impacts of Boundary Changes.

Potential effects of dividing Electoral Area "D" including:

a. Population impacts

The Ministry of Community Sport and Cultural Development use census data and a provincial formula to calculate populations for Electoral Areas which includes the population of citizens on reserve lands within the electoral area. At this time, Ministry staff are preparing population figures based on 2016 data and expect to release those figures by the end of the year.

## b. Tax base for each area

**Appendix 'B**' to this report details the estimated tax requisition and rates based on the 2017 revised role. The calculations for each property class in Electoral Area "D" as it exists currently, and as proposed to be divided are included.

## c. Serving arrangements

A service analysis conducted to determine impacts of a division in Electoral Area "D" took into account approximately 50 services which Electoral Area "D" is currently a participant in. It is expected that status quo will remain initially as the electoral area is divided; however, a schedule to review the service bylaws will be developed and commenced in 2019. Amendments and redrafts will be necessary for any bylaws which are impacted by the division of the electoral area.

## d. Financial effects on servicing

Staff time to adjust the bylaws, services and budgets will be included in business plans and will be completed over a period of a few years.

## e. Potential effects on RDOS governance

If Electoral Area "D" is to be divided, an additional member would be included on the RDOS Board, bringing the figures to 9 Electoral Area Directors and 10 Municipal Directors.

The Board overall would not be impacted by a division of the existing electoral area with respect to weighted votes. As is currently legislated, each of the two 'new' electoral areas would have the number of votes based on population and with a voting unit of 1,800. The electoral area currently has a voting strength of 5, which would be split between the newly established areas, based on population.

## f. Workload adjustments

It is expected that with a division of this very large electoral area, citizens may see increased access to representation with fewer residents per Director. The Director would realize a reduction in the number of committee/commission meetings requiring their attendance. Currently it is not uncommon for the Director to be required at a commission meeting in one community, and another committee meeting in a different area. Due to the vastness of Electoral Area "D", often the alternate Director is required to attend these meetings on behalf of the Director.

## 3. Public Consultation and Communication

The consultation process consists of four interrelated project phases.

## Phase 1: Confirm Public Consultation Goals and Project Context

Phase 1 will review and confirm the overall purpose and goals of the public consultation process and include a strategy session. Background information, key issues, project risks and other aspects of the project context are to be discussed to inform the development and refinement of key consultation questions and key communication messages.

## Phase 2: Confirm Public Consultation Plan and Prepare Consultation Materials

The proposed public consultation methods are confirmed in Phase 2. The following public consultation methods and communication tools are proposed:

- Overview/Information Brochure
- Web Update
- Online Citizen Questionnaire
- Two (2) Open Houses
- Information Booth at a Music in the Park event
- Information Booth at key locations
- Open House Exit Questionnaire
- Poster/Flyer Advertising Open Houses

The goal of the consultation materials in Phase 2 is to inform and gather responses from citizens <u>specifically</u> on their thoughts on a proposed Area "D" division, as opposed to the higher level questions on servicing and governance posed in the initial governance study consultation.

Phase 3: Implementation of Public Consultation Activities

Phase 3 would see the implementation of consultation activities. RDOS staff will be in attendance, coordinate a press release and establish an avenue for media and public questions.

## Phase 4: Public Consultation Summary and Reporting

In Phase 4, the consultant will gather feedback from all input sources and prepare a Public Consultation Summary Report to staff which will form part of a final report to the Board in October, 2017.

## 4. Final Report

Upon Board approval, the report will be forwarded to the Minister and advanced to Cabinet for the creation of an Order in Council. It is anticipated that upon approval of an Order in Council, the Regional District may prepare for the division of the Electoral Area and the addition of another Director through election at the 2018 General Local Elections.

## Respectfully submitted:

" Christy Malden"

C. Malden, Manager of Legislative Services